



B **CORE BUS COR**

SWORDS TO C


DRAWING SERIES NUMBER(S)

Saipeal-Josoid Saintean

BCIDB-JAC-TSM_IX-0002_XX_00-DR-TR-0001 to 0002 BCIDB-JAC-TSM_KP-0002_XX_00-DR-TR-0001 BCIDB-JAC-TSM_SJ-0002_XX_00-DR-TR-0001 BCIDB-JAC-TSM_SJ-0002_XX_00-DR-TR-0002 BCIDB-JAC-TSM_SJ-0002_XX_00-DR-TR-0003 BCIDB-JAC-TSM_SJ-0002_XX_00-DR-TR-0004 BCIDB-JAC-TSM_SJ-0002_XX_00-DR-TR-0005 BCIDB-JAC-TSM_SJ-0002_XX_00-DR-TR-0006 BCIDB-JAC-TSM_SJ-0002_XX_00-DR-TR-0007 BCIDB-JAC-TSM_SJ-0002_XX_00-DR-TR-0008 BCIDB-JAC-TSM_SJ-0002_XX_00-DR-TR-0009 BCIDB-JAC-TSM_SJ-0002_XX_00-DR-TR-0010 BCIDB-JAC-TSM_SJ-0002_XX_00-DR-TR-0011 BCIDB-JAC-TSM_SJ-0002_XX_00-DR-TR-0012 BCIDB-JAC-TSM_SJ-0002_XX_00-DR-TR-0013 BCIDB-JAC-TSM_SJ-0002_XX_00-DR-TR-0014 BCIDB-JAC-TSM_SJ-0002_XX_00-DR-TR-0015 BCIDB-JAC-TSM_SJ-0002_XX_00-DR-TR-0016 BCIDB-JAC-TSM_SJ-0002_XX_00-DR-TR-0017 BCIDB-JAC-TSM_SJ-0002_XX_00-DR-TR-0018 BCIDB-JAC-TSM_SJ-0002_XX_00-DR-TR-0019 BCIDB-JAC-TSM_SJ-0002_XX_00-DR-TR-0020 BCIDB-JAC-TSM_SJ-0002_XX_00-DR-TR-0021 BCIDB-JAC-TSM_SJ-0002_XX_00-DR-TR-0022 BCIDB-JAC-TSM_SJ-0002_XX_00-DR-TR-0023 BCIDB-JAC-TSM_SJ-0002_XX_00-DR-TR-0024 BCIDB-JAC-TSM_SJ-0002_XX_00-DR-TR-0025

DRAWING

SWORDS TO SWORDS TO

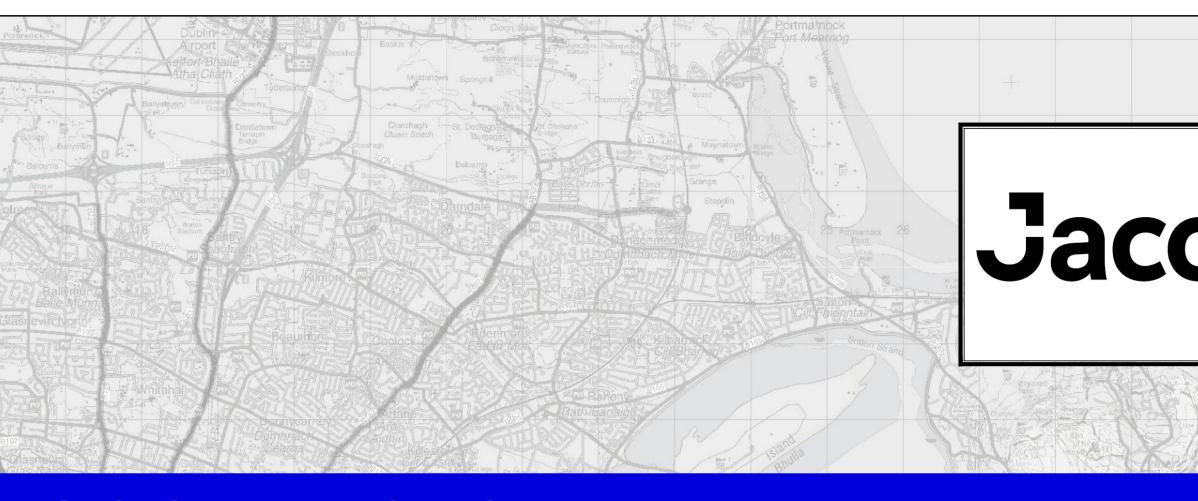


O.S. data used for plans are printed under © Ordnance Survey reland Government of Ireland. All rights reserved. Licence Number 2022/OSi NMA 180 National Transport Authority. All elevations are in metres and relate to OSi Geoid Model (OSGM15) Malin Head. All Co-ordinates are in Irish

Transverse Mercator Grid (ITM) as defined by OSi active local GPS station. Information concerning the position of apparatus shown on this drawing is based on drawings supplied by the utility owners and/or the utility works contractor, whilst every care has been taken in the preparation of this drawing, positions should be taken as approximate and are intended for general guidance only and no representation is made by the NTA as to the accuracy, completeness, sufficiency or otherwise of this drawing and the position of the apparatus. The information contained herein does not purport to be comprehensive or final as the apparatus is subject to being altered and/or superceded. Recipients should not rely on this information. Any liabilities are hereby expressly disclaimed.

The information contained herein has been provided by the NTA but does not purport to be comprehensive or final. Recipients should not rely on the information. Neither the NTA nor any of its directors, officers, employees, agents, stakeholders or advisers make any representation or warranty as to, or accept any liability or responsibility in relation to, the adequacy, accuracy, reasonableness or completeness of the information provided as part of this document or any matter on which the information is based (including but not limited to loss or damage arising as a result of reliance by recipients on the information or any part of it). Any liabilities are hereby expressly disclaimed.





Pormellick	Dublin	Dort Lings	Sin Con Sale Con Sale Co	Permanock Port Mearnog Permanon Maynetown Ange Stapolin Charles Stapolin St		aco	bs	
	OR		TART LEADER	North Buil			rs TRACE TRACE	
		Avi-a EDADA Bridgetar I Avis Gar I Avis Index Avis Index Index Index Avis Index Ind	STEM DESIGN	RIDOR		Feny My Liverpool		
SERIES DE								
CITY CENTRE CO CITY CENTRE CO	DRE BUS CORDRE BUS COR	RIDOR SCHEM RIDOR SCHEM	E. SYSTEM DESIGN. COVER SHEET E. SYSTEM DESIGN. KEY PLAN E. SYSTEM DESIGN SWORDS ROAD E. SYSTEM DESIGN SWORDS ROAD	/ AIRSIDE / BOROIMH / N1 BUSINEFM PARH / KETTLES LANE PEH / NAUL ROAD JUNCT / COACHMANS INN A / AIRPORT ACCEFM / AIRPORT ACCEFM / GREEN LONG-TERH / SOUTH CORBALLIS / OLD AIRPORT ROA / QUICK PARK CAR F / ROYAL COLLEGE C / TURNAPIN LANE JU / NORTHWOOD AVEH / NORTHWOOD AVEH / NORTHWOOD AVEH / MORTON STADIUM / COOLOCK LANE JU / MAGENTA CRESEN / OMNI PARK / LORC / SHANOWEN ROAD / SHANRATH JUNCT / SHANRATH JUNCT / SHANTALLA ROAD / HOLY CHILD CHUR / COLLINS AVENUE J	HE ROAD JUNCTION K PEDESTRIAN CROP DESTRIAN CROFMINE TION ACCEFM PEDESTRIAL / M1 LINK JUNCTION M CAR PARK / KEALY & ROAD / RED LONG D COLLINSTOWN AV PARK JUNCTION OF SURGEONS GROU JNCTION NUE JUNCTION D FEDESTRIAN CROF JNCTION UNCTION IT PEDESTRIAN CROF AN ROAD JUNCTION JUNCTION JUNCTION CH PEDESTRIAN CRO JUNCTION CH PEDESTRIAN CRO JUNCTION CH PEDESTRIAN CRO	MING CROFMING S JUNCTION ERM CAR PARK JUN ENUE JUNCTION ND PEDESTRIAN CR MING FMING	OFMING	
Olocoleys	Prince Pour Dett	Bro Child Arrive		Stenfield	Bré Britani Santani Sa	ring Designer	Programme Title	
rt 040 1d's	Rev Date M01 06/04/2023	Drn Chk'd App'd FM IL HOS	Description ISSUE FOR PHASE 4: PLANNING	Údarás Nái		Checked Approved	Drawing Title	BUSCONNECTS DUBLIN BUS CORRIDORS INFRASTRUCTURE WORKS VORDS TO CITY CENTRE CORE BUS CORRIDOR SCHEME JUNCTION SYSTEMS DESIGN COVER SHEET Sheet Number Status Rev
				BCIDB	JAC			K -0002_XX_00 -DR-TR-0001 01 of 02 A M01



BUSCONNECTS DUBLIN CORE BUS CORRIDORS INFRASTRUCTURE WOF

SWORDS TO CITY CENTRE CORE BUS CORRIDOR SCHEME

DRAWING SERIES NUMBER(S)

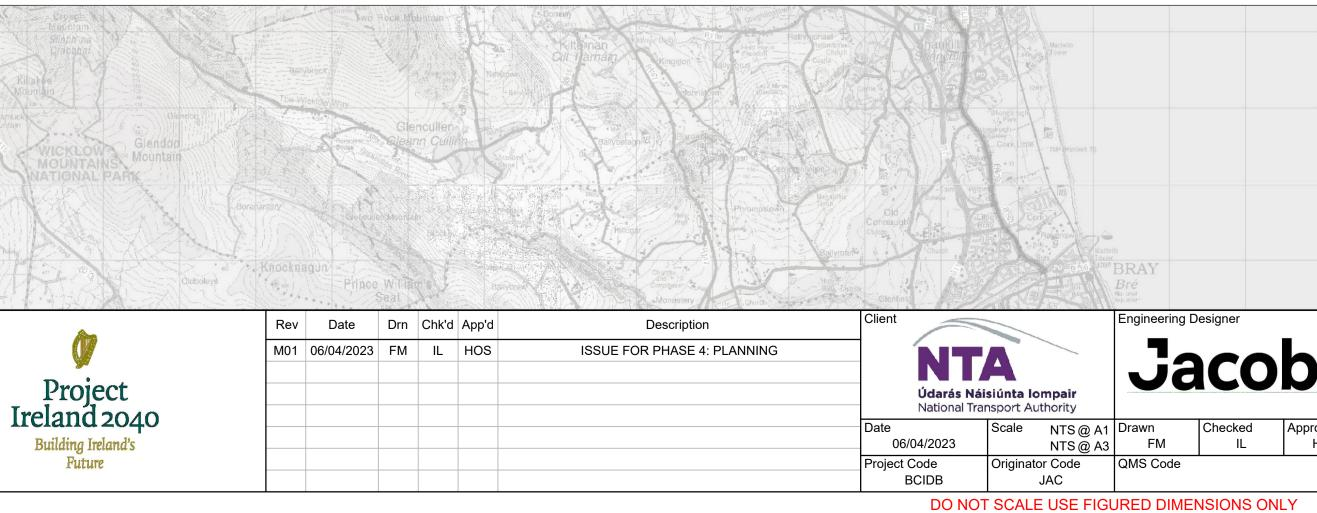
BCIDB-JAC-TSM_SJ-0002_XX_00-DR-TR-0026 BCIDB-JAC-TSM_SJ-0002_XX_00-DR-TR-0027 BCIDB-JAC-TSM SJ-0002 XX 00-DR-TR-0028 BCIDB-JAC-TSM SJ-0002 XX 00-DR-TR-0029 BCIDB-JAC-TSM_SJ-0002_XX_00-DR-TR-0030 BCIDB-JAC-TSM_SJ-0002_XX_00-DR-TR-0031 BCIDB-JAC-TSM_SJ-0002_XX_00-DR-TR-0032 BCIDB-JAC-TSM SJ-0002 XX 00-DR-TR-0033 BCIDB-JAC-TSM_SJ-0002_XX_00-DR-TR-0034 BCIDB-JAC-TSM_SJ-0002_XX_00-DR-TR-0035 BCIDB-JAC-TSM SJ-0002 XX 00-DR-TR-0036 BCIDB-JAC-TSM_SJ-0002_XX_00-DR-TR-0037 BCIDB-JAC-TSM SJ-0002 XX 00-DR-TR-0038 BCIDB-JAC-TSM SJ-0002 XX 00-DR-TR-0039 BCIDB-JAC-TSM SJ-0002 XX 00-DR-TR-0040 BCIDB-JAC-TSM_SJ-0002_XX_00-DR-TR-0041 BCIDB-JAC-TSM_SJ-0002_XX_00-DR-TR-0042 BCIDB-JAC-TSM_SJ-0002_XX_00-DR-TR-0043 BCIDB-JAC-TSM_SJ-0002_XX_00-DR-TR-0044

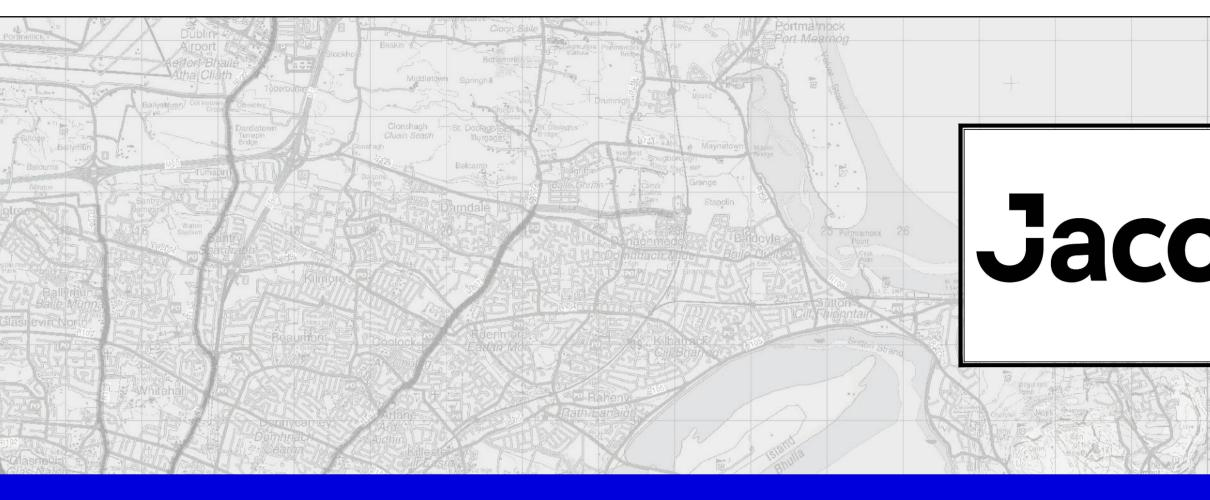
DRAWING SERIES DESCRIPTION

SWORDS TO CITY CENTRE CORE BUS CORRIDOR SCHEME. SYSTEM DESIGN SWORDS ROAD / GRIFFITH DOWNS PEDESTRIAN CROFMING SWORDS TO CITY CENTRE CORE BUS CORRIDOR SCHEME. SYSTEM DESIGN SWORDS ROAD / GRIFFITH AVENUE JUNCTION SWORDS TO CITY CENTRE CORE BUS CORRIDOR SCHEME. SYSTEM DESIGN UPPER DRUMCONDRA ROAD / HOME FARM ROAD JUNCTION SWORDS TO CITY CENTRE CORE BUS CORRIDOR SCHEME. SYSTEM DESIGN UPPER DRUMCONDRA ROAD / EBYLON HOTEL PEDESTRIAN CROFMING SWORDS TO CITY CENTRE CORE BUS CORRIDOR SCHEME. SYSTEM DESIGN UPPER DRUMCONDRA ROAD / ORMOND ROAD PEDESTRIAN CROFMING SWORDS TO CITY CENTRE CORE BUS CORRIDOR SCHEME. SYSTEM DESIGN UPPER DRUMCONDRA ROAD / RICHMOND ROAD / MILLMOUNT AVENUE JU SWORDS TO CITY CENTRE CORE BUS CORRIDOR SCHEME. SYSTEM DESIGN UPPER DRUMCONDRA ROAD / BOTANIC AVENUE / CIAN PARK JUNCTION SWORDS TO CITY CENTRE CORE BUS CORRIDOR SCHEME. SYSTEM DESIGN DRUMCONDRA ROAD LOWER / CLONLIFFE ROAD JUNCTION SWORDS TO CITY CENTRE CORE BUS CORRIDOR SCHEME. SYSTEM DESIGN DRUMCONDRA ROAD LOWER / WHITWORTH PLACE / WHITWORTH ROAD J SWORDS TO CITY CENTRE CORE BUS CORRIDOR SCHEME. SYSTEM DESIGN DORSET STREET LOWER / BELVIDERE ROAD / INNISFALLIN PARADE JUNC SWORDS TO CITY CENTRE CORE BUS CORRIDOR SCHEME. SYSTEM DESIGN DORSET STREET LOWER / NORTH CIRCULAR ROAD JUNCTION SWORDS TO CITY CENTRE CORE BUS CORRIDOR SCHEME. SYSTEM DESIGN DORSET STREET LOWER / SYNOTT PLACE JUNCTION SWORDS TO CITY CENTRE CORE BUS CORRIDOR SCHEME. SYSTEM DESIGN DORSET STREET UPPER / ECCLES STREET JUNCTION SWORDS TO CITY CENTRE CORE BUS CORRIDOR SCHEME. SYSTEM DESIGN DORSET STREET UPPER / BLEFMINGTON STREET / NORTH FREDRICK STR SWORDS TO CITY CENTRE CORE BUS CORRIDOR SCHEME. SYSTEM DESIGN NORTH FREDRICK STREET / PARNELL SQUARE NORTH JUNCTION SWORDS TO CITY CENTRE CORE BUS CORRIDOR SCHEME. SYSTEM DESIGN DORSET STREET UPPER / GRANBY ROW / ST. MARY'S PLACE JUNCTION SWORDS TO CITY CENTRE CORE BUS CORRIDOR SCHEME. SYSTEM DESIGN SANTRY VILLAGE PEDESTRIAN CROFMING / COOLOCK LANE-OAK AVE JUN

<u>Disclaimer</u>
a. © National Transport Authority (NTA) 2022. This drawing is confidential and the copyright in it is owned by NTA. This drawing must not be either loaned, copied or otherwise reproduced in whole or in part or used for any purpose without the prior permission of NTA.
b. This drawing is to be used for the design element identified in the titlebox. Other information shown is to be considered indicative only. The drawing is to be read in conjunction with all other relevant design drawings.
c. O.S. data used for plans are printed under © Ordnance Survey Ireland Government of Ireland All rights reserved Licence

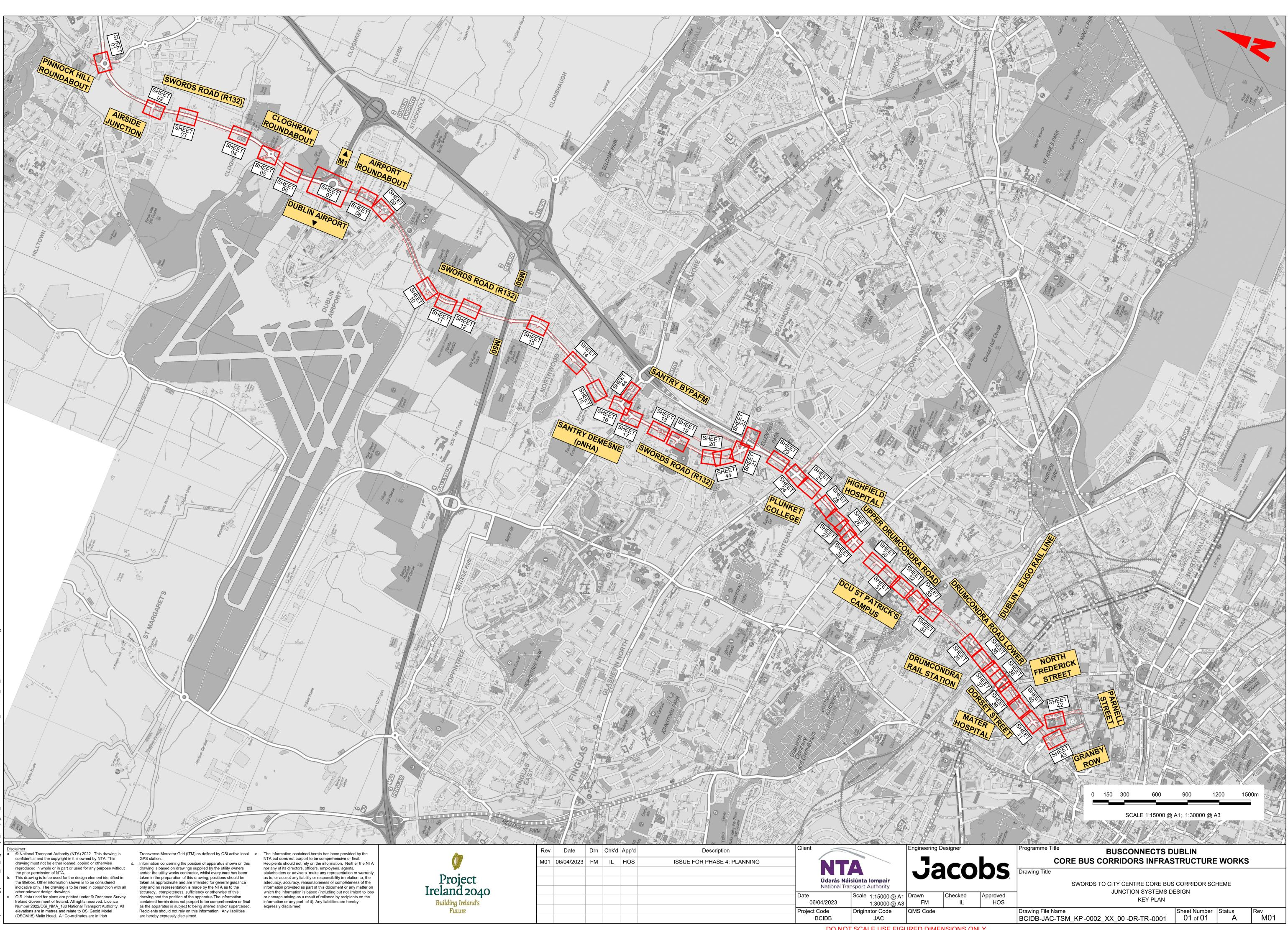
other relevant design drawings. O.S. data used for plans are printed under © Ordnance Survey Ireland Government of Ireland. All rights reserved. Licence Number 2022/OSi_NMA_180 National Transport Authority. All elevations are in metres and relate to OSi Geoid Model (OSGM15) Malin Head. All Co-ordinates are in Irish Transverse Mercator Grid (ITM) as defined by OSi active local e GPS station. Information concerning the position of apparatus shown on this drawing is based on drawings supplied by the utility owners and/or the utility works contractor, whilst every care has been taken in the preparation of this drawing, positions should be taken as approximate and are intended for general guidance only and no representation is made by the NTA as to the accuracy, completeness, sufficiency or otherwise of this drawing and the position of the apparatus. The information contained herein does not purport to be comprehensive or final as the apparatus is subject to being altered and/or superceded. Recipients should not rely on this information. Any liabilities are hereby expressly disclaimed. The information contained herein has been provided by the NTA but does not purport to be comprehensive or final. Recipients should not rely on the information. Neither the NTA nor any of its directors, officers, employees, agents, stakeholders or advisers make any representation or warranty as to, or accept any liability or responsibility in relation to, the adequacy, accuracy, reasonableness or completeness of the information provided as part of this document or any matter on which the information is based (including but not limited to loss or damage arising as a result of reliance by recipients on the information or any part of it). Any liabilities are hereby expressly disclaimed.



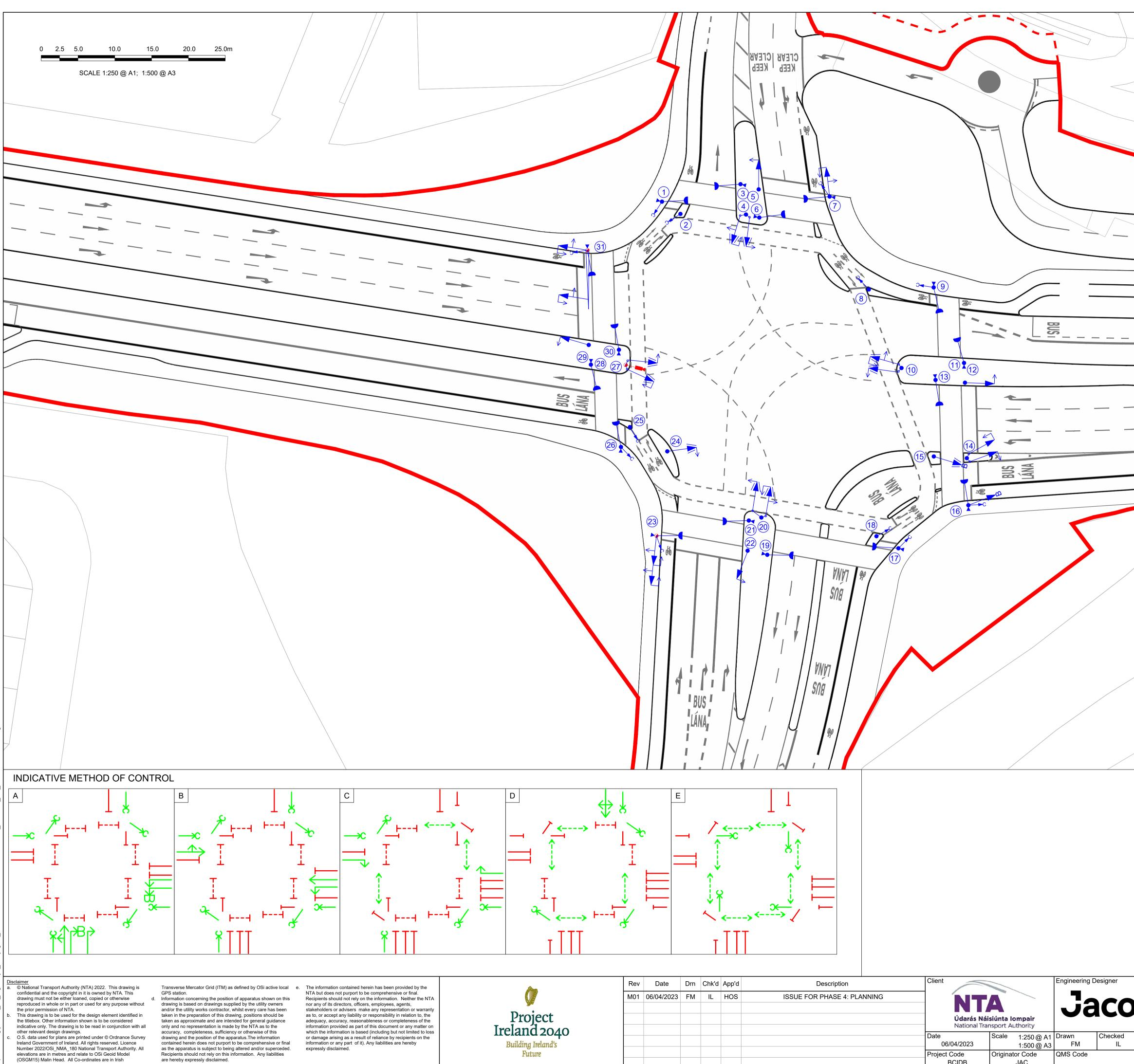


JUNCTION SYSTEM DESIGN

_								
	OS							
-A. R.								
The Casonal Rock								
Pipers Gal								
B a Hale								
	S							
INCTIC	ON							
U INIOT								
	ION							
REET J	UNCTION							
NCTIO	Ν							
57								
	Programme Title							
S	CC Drawing Title	JKE BU	SCOR	RIDOR		STRUCTURE	: WORKS	
•		SWOR				S CORRIDOR SC	HEME	
oved HOS			J		SYSTEMS D			
	Drawing File Nam	e SM_IX0	002 XX	00 -DR-	TR-0002	Sheet Number 02 of 02	Status A	Rev M01

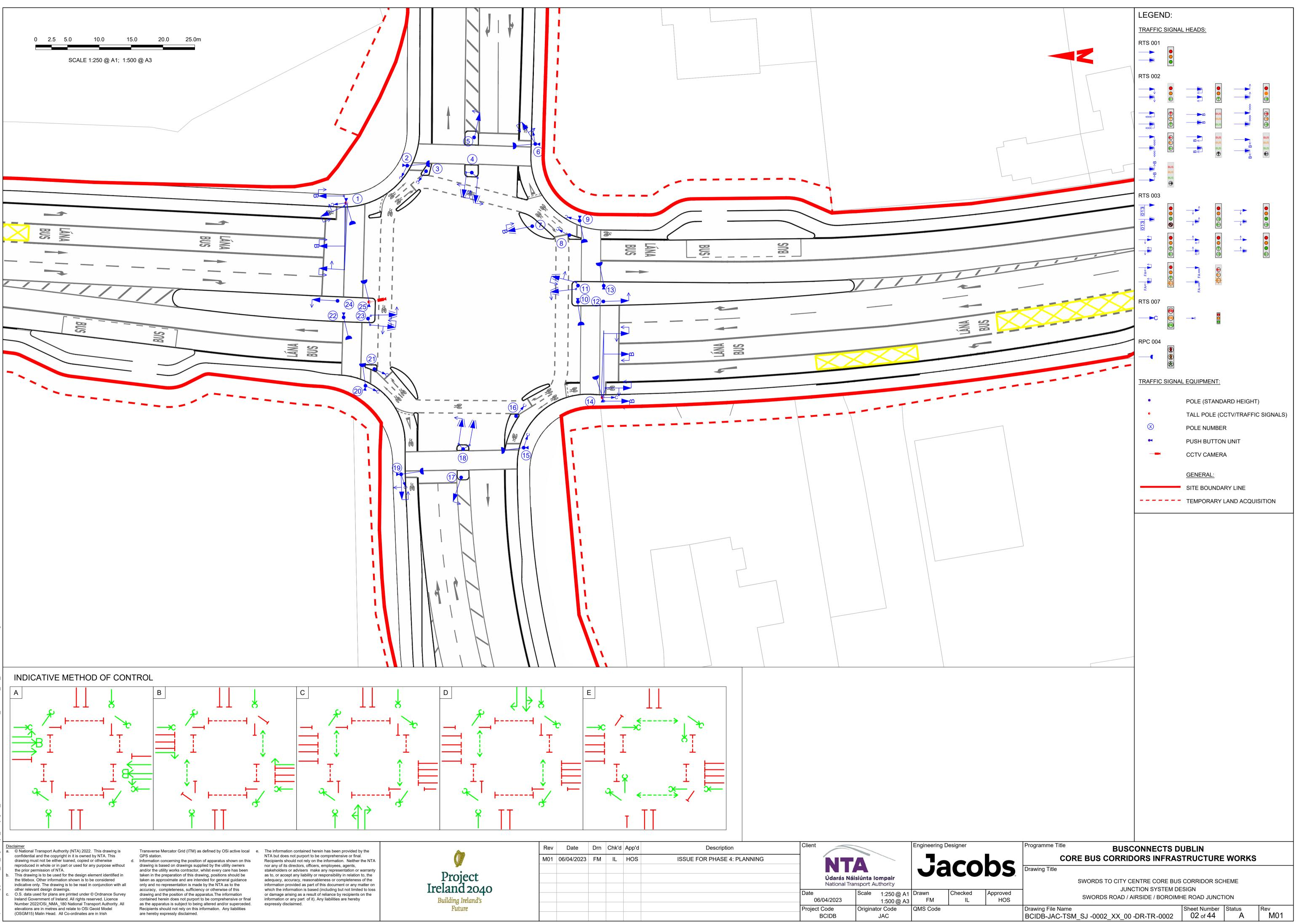


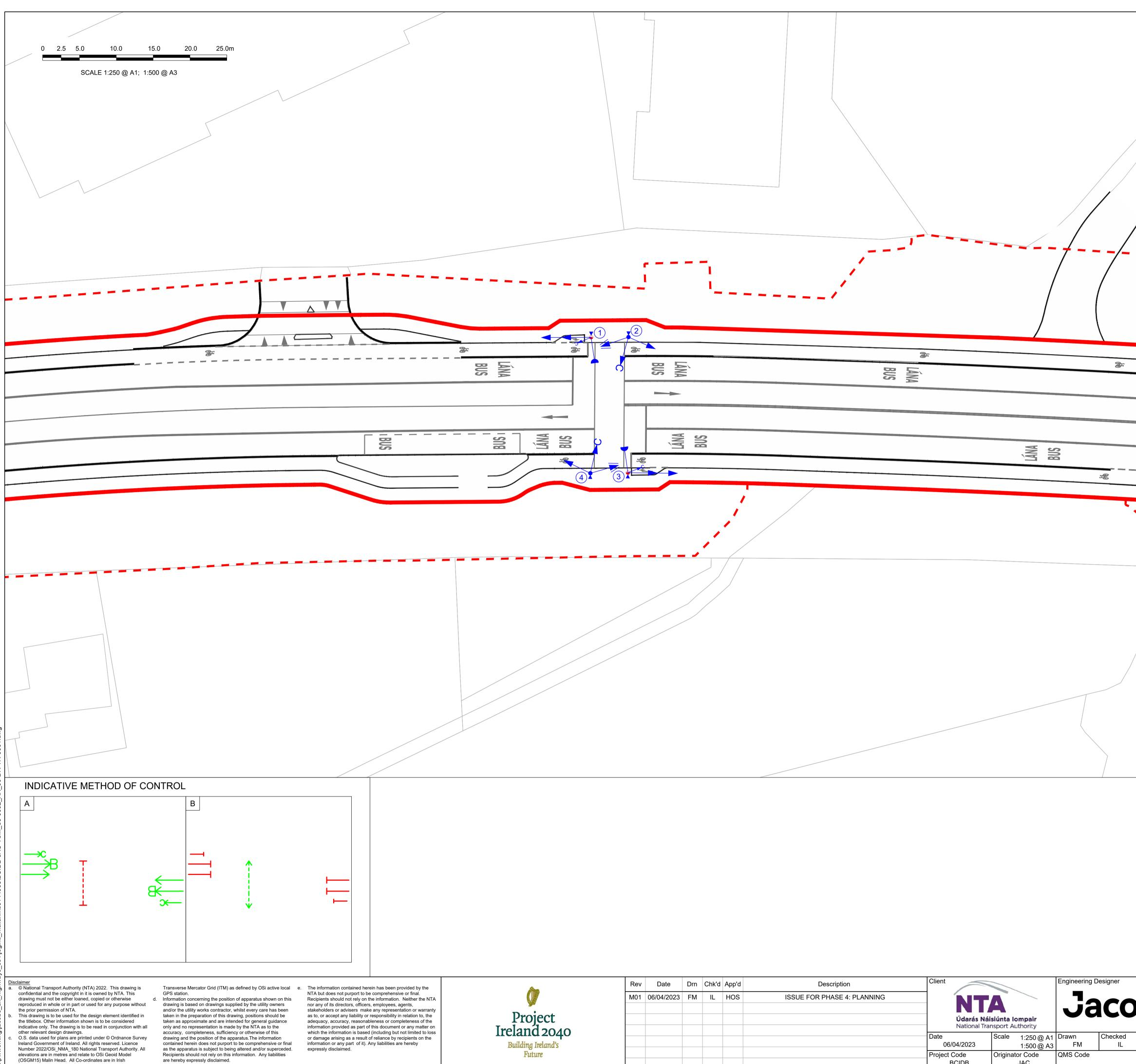
L	
040	
ıd's	





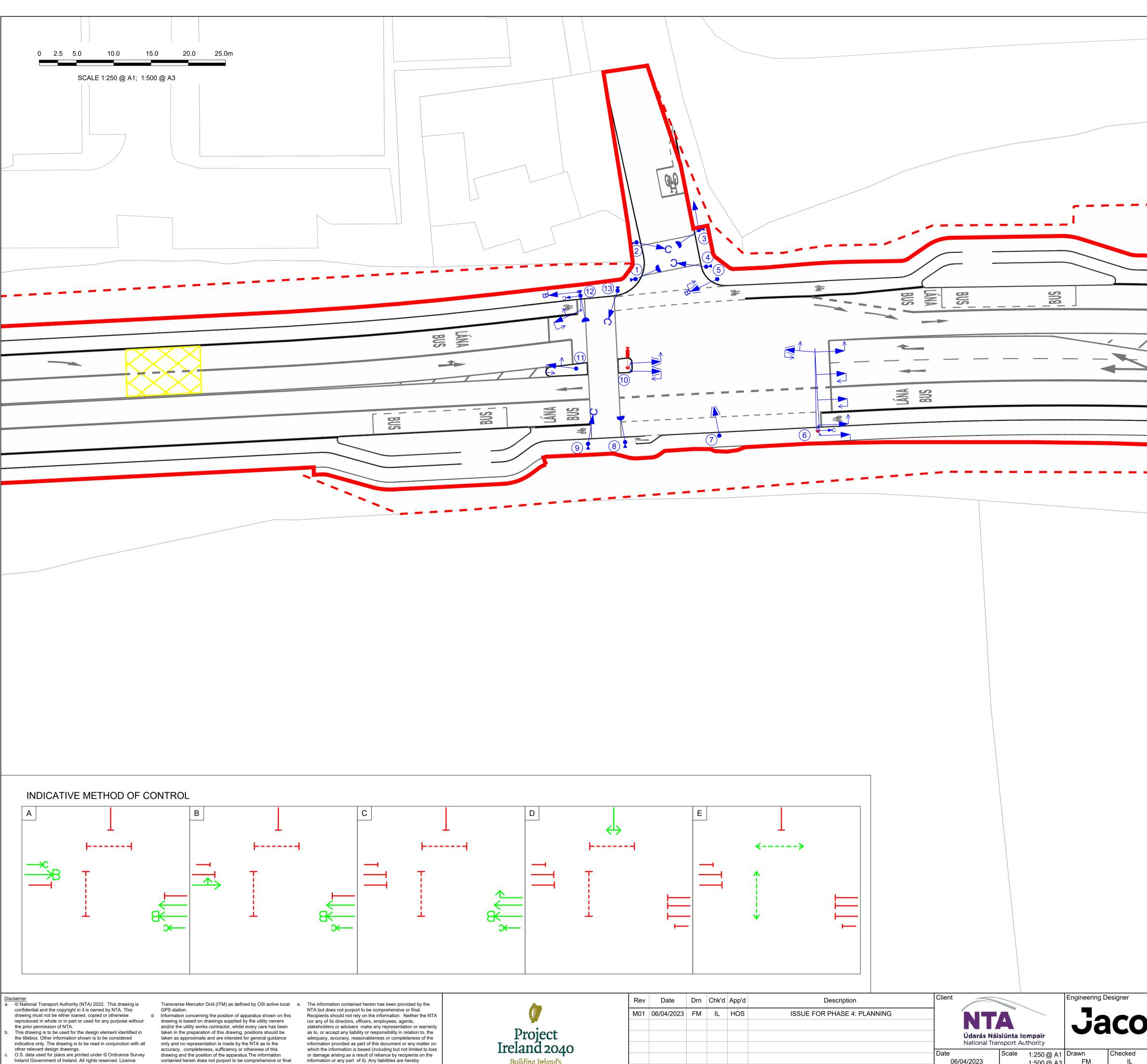
	LEGEND: TRAFFIC SIGNAL HEADS: RTS 001 RTS 002
	$ \begin{array}{c} $
	RPC 004 RPC 004 RPC 004 RPC 004 RPC SIGNAL EQUIPMENT: POLE (STANDARD HEIGHT) TALL POLE (CCTV/TRAFFIC SIGNALS) POLE NUMBER PUSH BUTTON UNIT CCTV CAMERA <u>GENERAL:</u> SITE BOUNDARY LINE TEMPORARY LAND ACQUISITION
$ \begin{array}{c} \begin{array}{c} \begin{array}{c} \\ \\ \end{array} \end{array} \end{array} \end{array} \\ \begin{array}{c} \\ \\ \end{array} \\ \begin{array}{c} \\ \\ \end{array} \end{array} \\ \begin{array}{c} \\ \\ \\ \end{array} \end{array} \\ \begin{array}{c} \\ \\ \\ \end{array} \\ \begin{array}{c} \\ \\ \\ \end{array} \end{array} \end{array} \\ \begin{array}{c} \\ \\ \\ \end{array} \\ \begin{array}{c} \\ \\ \\ \\ \end{array} \end{array} \\ \begin{array}{c} \\ \\ \\ \\ \end{array} \\ \begin{array}{c} \\ \\ \\ \\ \end{array} \end{array} \\ \begin{array}{c} \\ \\ \\ \\ \end{array} \\ \begin{array}{c} \\ \\ \\ \end{array} \end{array} \\ \begin{array}{c} \\ \\ \\ \\ \end{array} \end{array} \\ \begin{array}{c} \\ \\ \end{array} \end{array} \\ \begin{array}{c} \\ \\ \end{array} \end{array} \\ \begin{array}{c} \\ \\ \end{array} \end{array} \\ \end{array} \\ \begin{array}{c} \\ \\ \end{array} \end{array} \\ \begin{array}{c} \\ \\ \end{array} \end{array} \\ \end{array} \\ \begin{array}{c} \\ \\ \end{array} \end{array} \\ \end{array} \\ \begin{array}{c} \\ \\ \end{array} $	
M01 06/04/2023 FM IL HOS ISSUE FOR PHASE 4: PLANNING ISSUE FOR PHASE 4: PLANNING <thissue 4:="" for="" phase="" planning<="" th=""> <thissue 4:="" for="" phase="" planni<="" td=""><td>CONNECTS DUBLIN CORS INFRASTRUCTURE WORKS ENTRE CORE BUS CORRIDOR SCHEME CTION SYSTEM DESIGN ROAD JUNCTION (PINNOCKHILL JUNCTION) -DR-TR-0001 Sheet Number 01 of 44 A M01</td></thissue></thissue>	CONNECTS DUBLIN CORS INFRASTRUCTURE WORKS ENTRE CORE BUS CORRIDOR SCHEME CTION SYSTEM DESIGN ROAD JUNCTION (PINNOCKHILL JUNCTION) -DR-TR-0001 Sheet Number 01 of 44 A M01

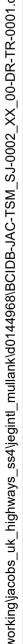




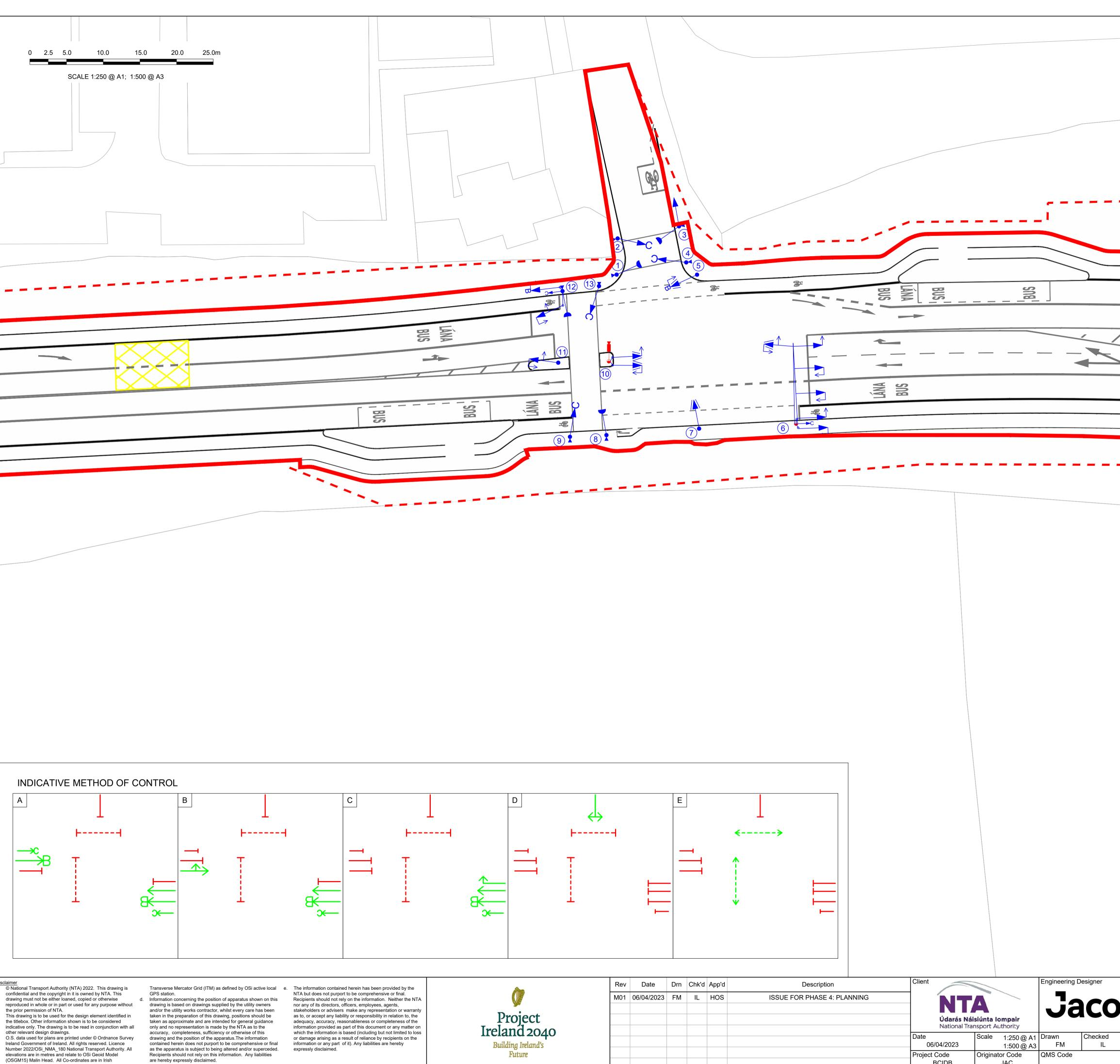
	Rev	Date	Drn	Chk'd	App'd	Description	Client		Engine	ering Designer	
	M01	06/04/2023	FM	IL	HOS	ISSUE FOR PHASE 4: PLANNING					
et of the second se								únta lompair port Authority		Jac	U
040 nd's							Date 06/04/20	cale 1:250 @ 1:500 @	A1 Drawn A3 F		ed L
							Project Code BCID	riginator Code JAC	QMS C	Code	

		LEGEN	ID:				
		TRAFFIC	SIGNAL	HEADS:			
		RTS 001					
		RTS 002				•	
			• • •				•
			 (*) (*)	— ●0 ——●0	BUS BUS BUS		
					BUS BUS		BUS
			BUS	<u> </u>	BUS		BUS
		B	BUS BUS				
		RTS 003		٨			
\		013	• • • •				
		`					● €
		A		FA			
		тктS 007		ΕA			
		—►C	8 (3) (3)	— ► C			
	SUG	RPC 004					
		(() () () ()				
		TRAFFIC	SIGNAL	<u>. Equipme</u>	<u>ENT:</u>		
		•		POLE (ST	ΓANDA	RD HEIGHT	-)
		•		TALL PO			C SIGNALS)
		64		PUSH BL			
				CCTV CA			
				<u>GENERA</u> SITE BOU		RY LINE	
				TEMPOR	ARY L	AND ACQUI	SITION
	Programme Title BUSC CORE BUS CORRID	ONNEC [.] ORS INF			JRE	WORKS	
bs	Drawing Title SWORDS TO CITY CE						
Approved HOS		TION SYST	EM DE	SIGN			
	Drawing File Name BCIDB-JAC-TSM_SJ -0002_XX_00 -			Sheet Num 03 of 4		Status A	Rev M01



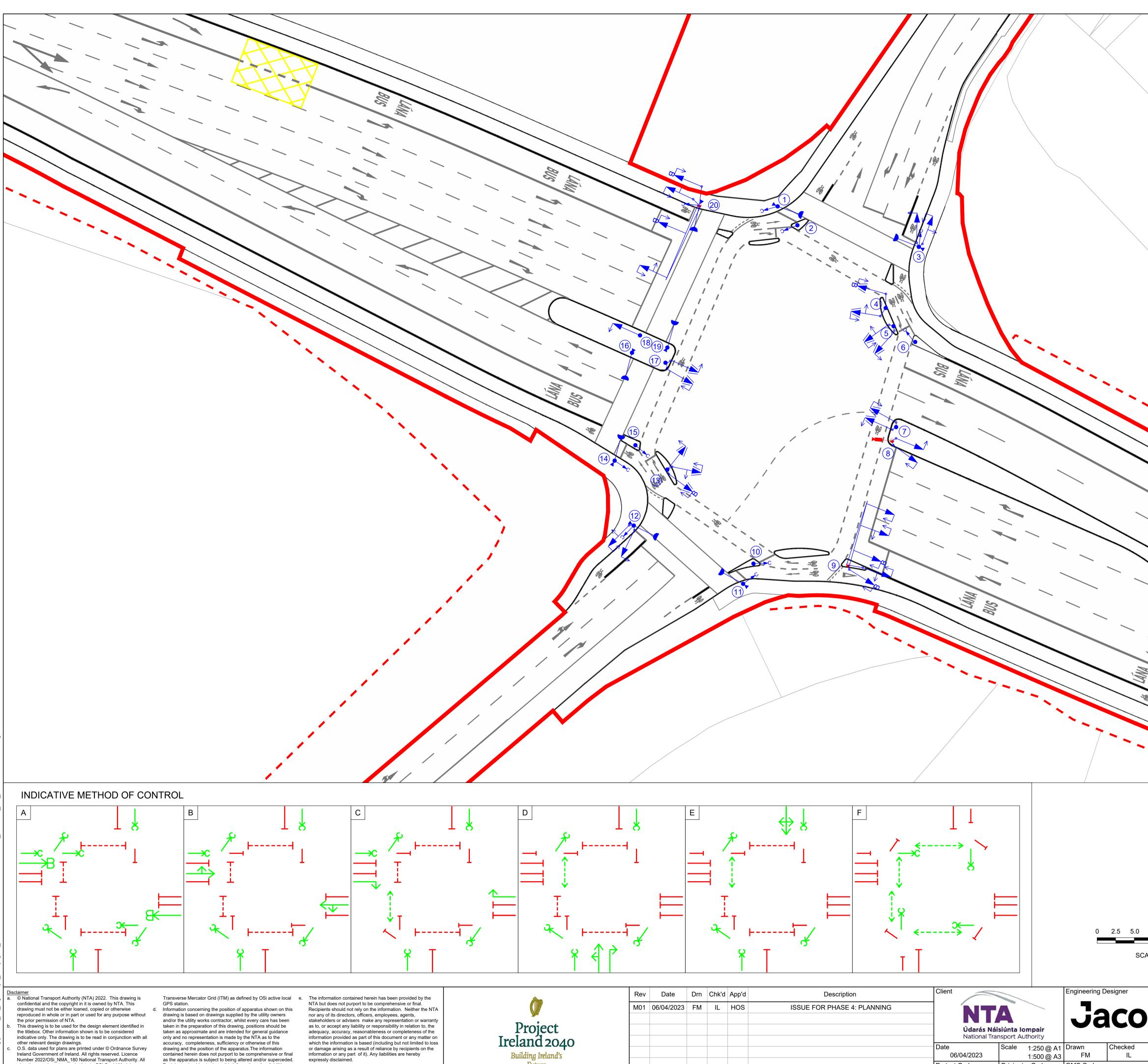


are hereby expressly disclaimed.



JAC

		LEGEND: TRAFFIC SIGNAI RTS 001 RTS 002 RTS 002		Image: state	● ● ● ● ● ● ● ● ● ● ● ● ● ● ● ● ● ● ●
		RTS 003 Image: Second	FAcced FAcced		
	Programme Title BUSC CORE BUS CORRID		POLE (STA TALL POLE POLE NUM PUSH BUT CCTV CAM GENERAL: SITE BOUN TEMPORAF	NDARD HEIGHT	ISITION
Approved	Drawing Title SWORDS TO CITY CE JUNC SWORDS ROAD / KE	TION SYSTEM DE	SIGN		
HOS	Drawing File Name BCIDB-JAC-TSM_SJ -0002_XX_00 -		Sheet Number 04 of 44	er Status	Rev M01



Future

elevations are in metres and relate to OSi Geoid Model (OSGM15) Malin Head. All Co-ordinates are in Irish

Recipients should not rely on this information. Any liabilities

are hereby expressly disclaimed.

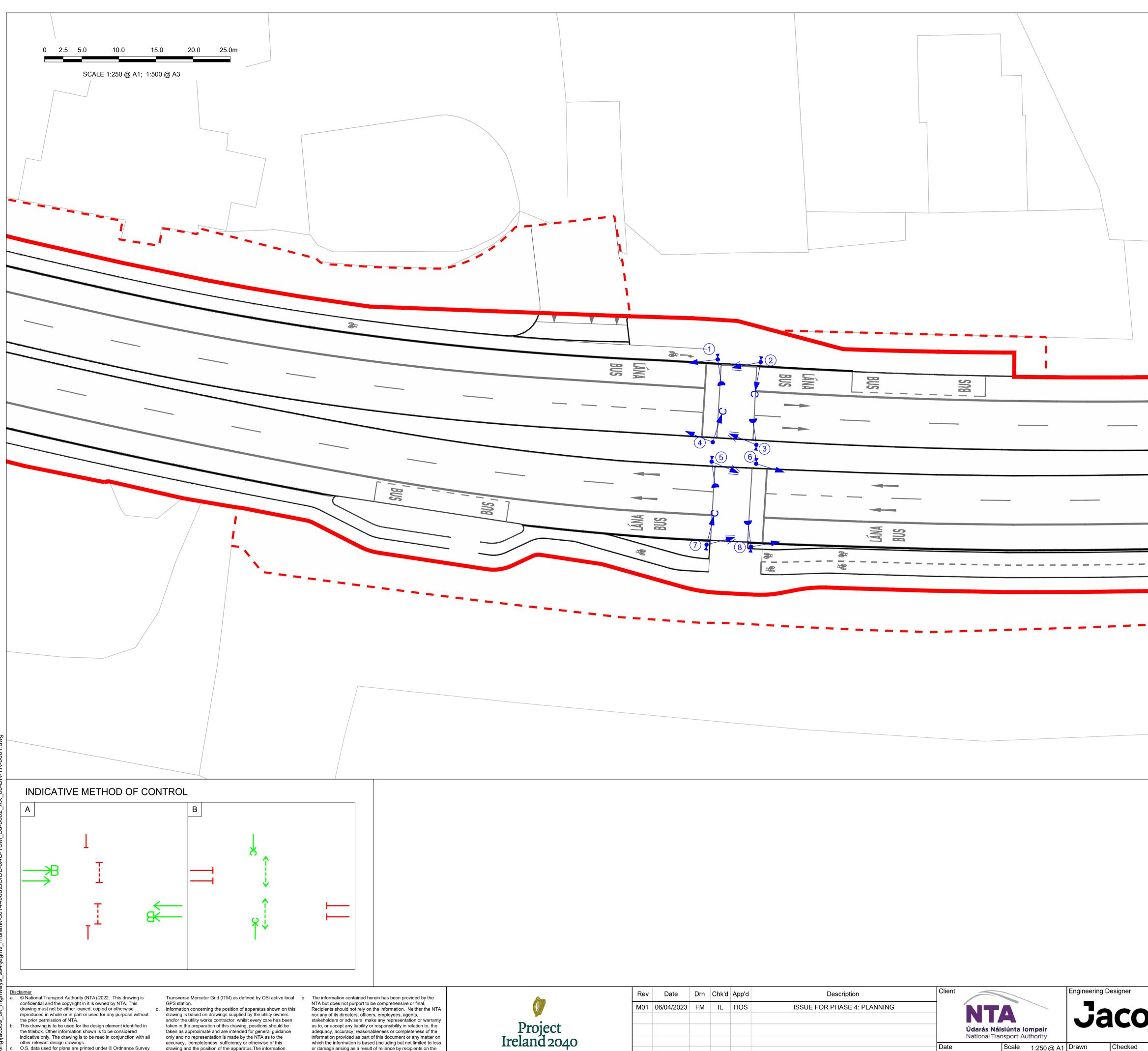
QMS Code

Originator Code

JAC

Project Code

\rightarrow		LEGEND:				
\langle		TRAFFIC SIGNAL	- HEADS:			
		RTS 001				
/						
		RTS 002				
$\langle /$					_	
\nearrow						•
\langle				BUS		() () ()
			─≥ ∞	BUS		
\backslash				BUS BUS		BUS BUS
		¥ œ		1	B	E
		BUS BUS BUS				
		→ → → → → → → → → → → → → → → → → → →				
		RTS 003	^			
	\setminus		× ↑-		¥ _ ↑-	
\backslash						
			← →		-	
			FA.	€ Q Q		
		FA	FA			
		RTS 007		-		
		●● ●● ●●	— ►C			
		8PC 004				
-		RPC 004				
		€ (® ⊗				
		TRAFFIC SIGNAL	<u>- EQUIPMEI</u>	<u>NT:</u>		
		•				
Je la	2:	Ð			RD HEIGHT)	
201 N		\otimes	POLE NUM			J.MALO)
		84	PUSH BUT			
			CCTV CAN			
$\backslash $			<u>GENERAL</u> SITE BOU			
						SITION
5						
BUS						
	< ALLAN					
	XIIX					
10.0	15.0 20.0 25.0m					
ALE 1:250 @ A1	; 1:500 @ A3					
				_		
		ONNECTS DU				
bs	CORE BUS CORRID	URS INFRAS	IRUCTU	IRE	WORKS	
NJ.	SWORDS TO CITY CE			SCHI	EME	
Approved HOS	JUNC	CTION SYSTEM DE OAD / NAUL ROAD	SIGN			
HOS	Drawing File Name		Sheet Num	ber S	Status	Rev
	BCIDB-JAC-TSM_SJ -0002_XX_00 ·	-DR-TR-0005	05 of 4	4	А	M01



O.S. data used for plans are printed under © Ordnance Survey Ireland Government of Ireland. All rights reserved. Licence Number 2022/OSi_NMA_180 National Transport Authority. All

elevations are in metres and relate to OSi Geoid Model (OSGM15) Malin Head. All Co-ordinates are in Irish

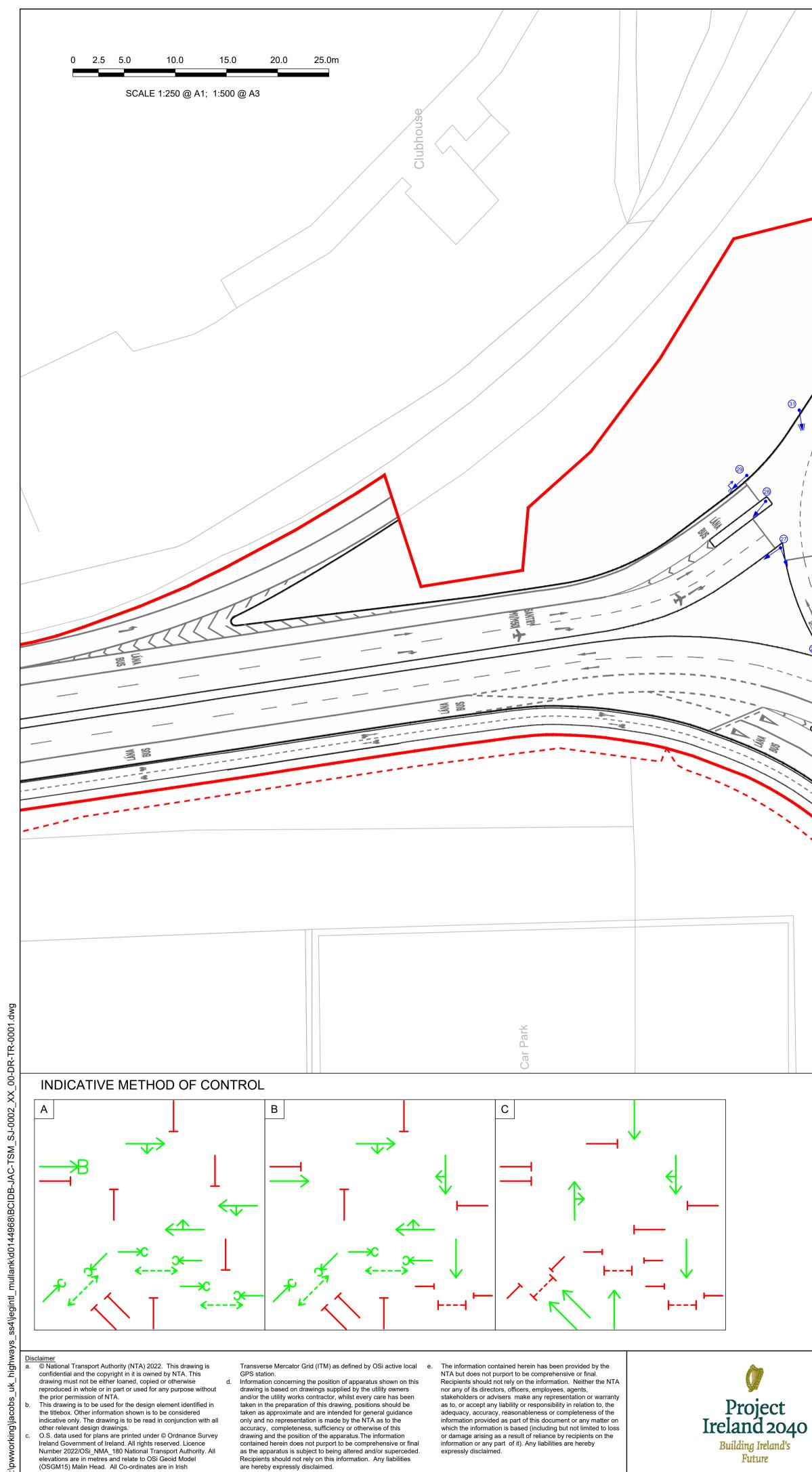
drawing and the position of the apparatus. The information contained herein does not purport to be comprehensive or final as the apparatus is subject to being altered and/or superceded. Recipients should not rely on this information. Any liabilities

are hereby expressly disclaimed.

adequacy, accuracy, reasonableness or completeness of the information provided as part of this document or any matter on which the information is based (including but not limited to loss or damage arising as a result of reliance by recipients on the information or any part of it). Any liabilities are hereby expressly disclaimed.



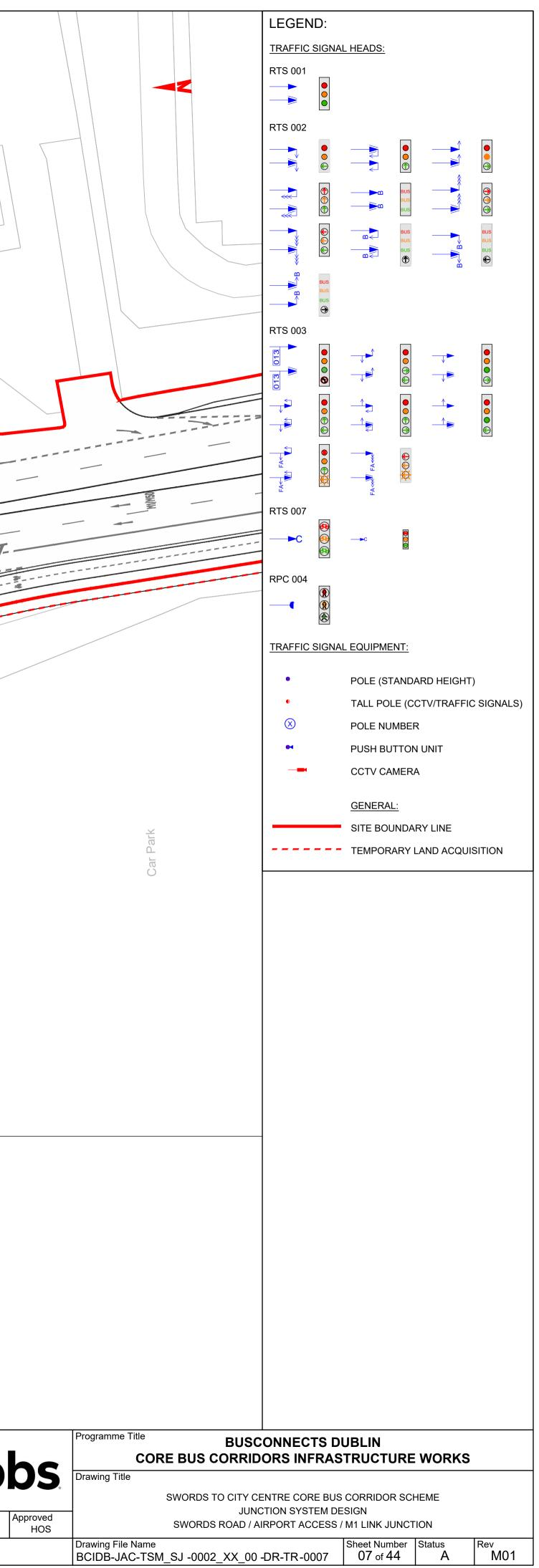
			LEGEND: TRAFFIC SIGNAL I RTS 001 RTS 002 RTS 002	
BUS ANA BUS BUS ANA BUS BUS ANA BUS BUS ANA BUS BUS BUS BUS BUS BUS BUS BUS BUS BUS	ANA BUS SN8			EQUIPMENT: POLE (STANDARD HEIGHT) TALL POLE (CCTV/TRAFFIC SIGNALS) POLE NUMBER PUSH BUTTON UNIT CCTV CAMERA GENERAL: SITE BOUNDARY LINE TEMPORARY LAND ACQUISITION
	Description	Engineering Designer Programn		
Rev Date Drn Chk'd App'd M01 06/04/2023 FM IL HOS IS Image: Stress of the stres of the stress of the stress of the stres of the stre	SSUE FOR PHASE 4: PLANNING Údarás Náisiúnta Io National Transport Au Date 06/04/2023 Project Code Originate	Impair thority Impair Itage Impair Itage Impair Itage Impair Itage Impair 1:250 @ A1 1:500 @ A3 Drawn FM Checked IL Approved HOS Impair 0 r Code QMS Code Drawing F	Title SWORDS TO CITY CENTRE CORE BUS C JUNCTION SYSTEM DES SWORDS ROAD / COACHMANS INN ACCESS F	RUCTURE WORKS

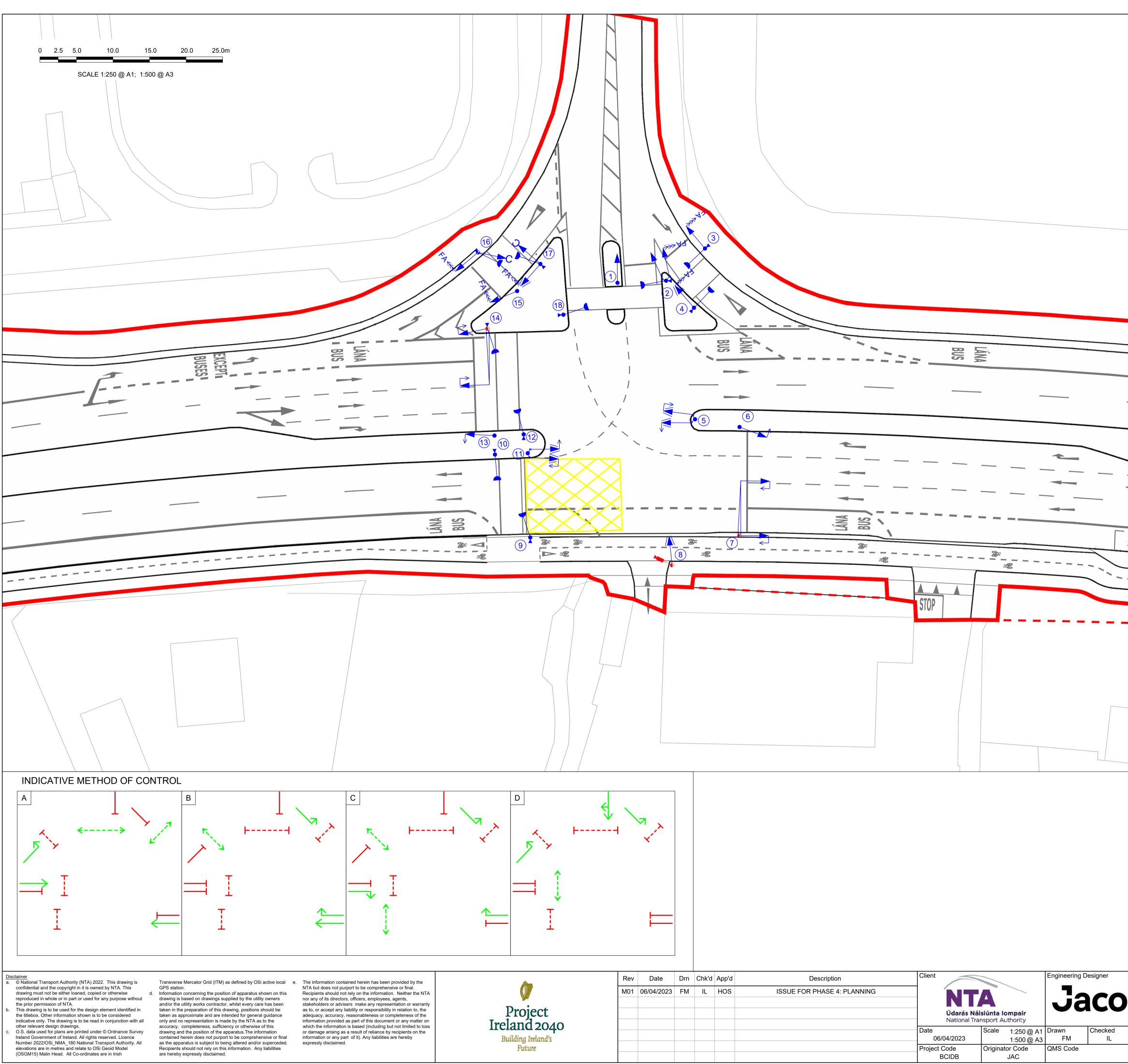


(OSGM15) Malin Head. All Co-ordinates are in Irish

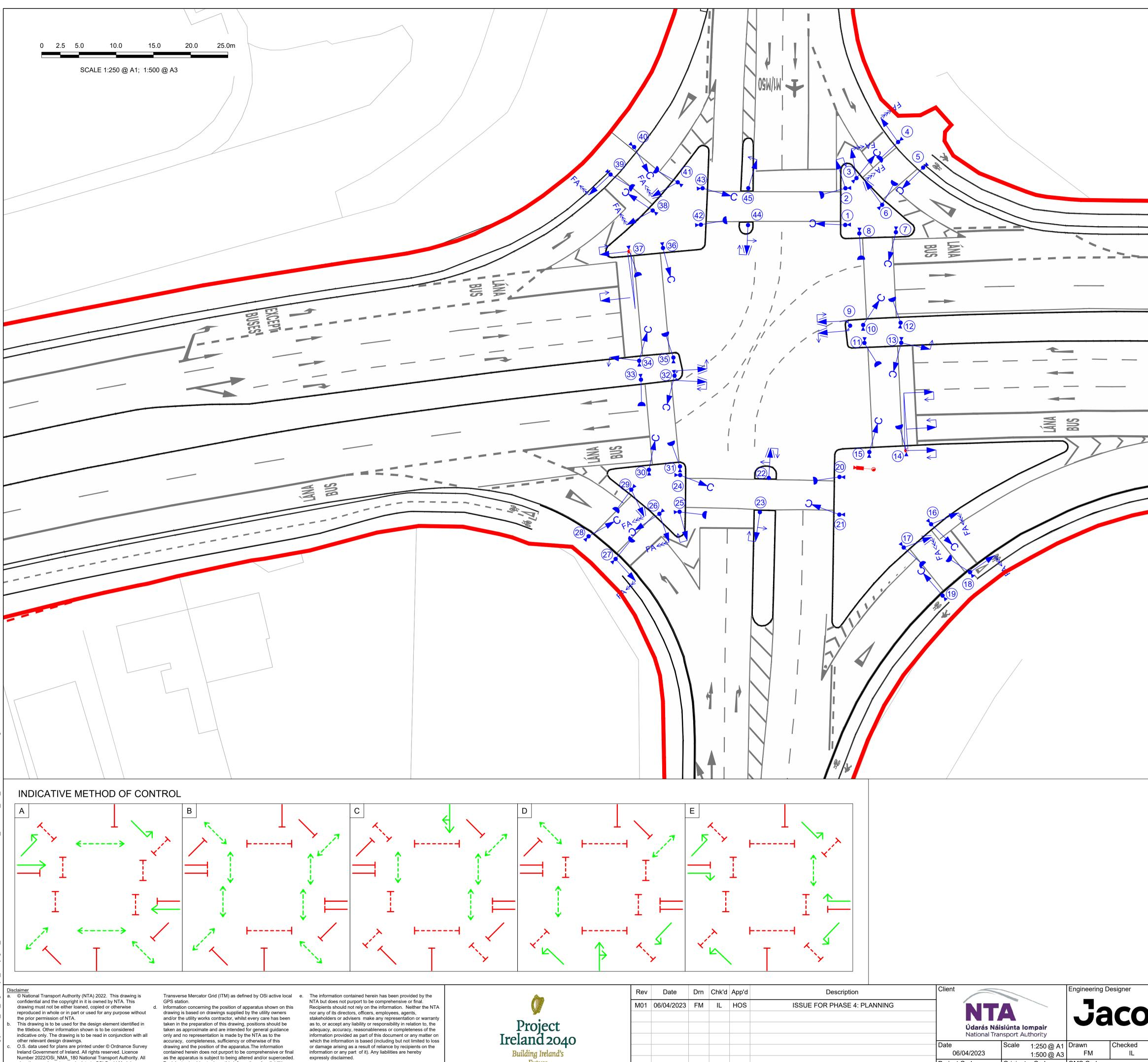
											Mast						
	8				3												
	Data		Child				Description			Client					Engineer	ing Desig	ner
ct	Date 04/2023	Drn FM	Chk'd IL	App'd HOS		ISSUE FO	Descripti R PHASE	on 4: PLANNI	NG		N Údará Nation	TA s Náisiú al Transpo	nta lompa port Authori	/			

M01	06/04/2023	FM	IL	HOS	ISSUE FOR PHASE 4: PLANNING		siúnta lompair nsport Authority	Ja	CO
						Date 06/04/2023	Scale 1:500 @ A1 1:1000 @ A3	Drawn FM	Checked IL
						Project Code BCIDB	Originator Code JAC	QMS Code	





		LEGEN TRAFFIC S RTS 001 RTS 002 RTS 002			BUS BUS BUS BUS BUS BUS BUS BUS		● ● ● ● ● ● ● ■ BUS BUS BUS BUS
		RTS 003					
		RPC 004	R R R R SIGNAL				
		• • •			LE (CC ⁻ IMBER ITTON I) C SIGNALS)
BUS	BSS			GENERA SITE BOU TEMPOR	JNDAR	Y LINE	SITION
bs	Programme Title BUSC CORE BUS CORRID Drawing Title SWORDS TO CITY CE		RAS	FRUCTI			
Approved HOS	JUNC SWORDS ROAD / GREEN L Drawing File Name BCIDB-JAC-TSM_SJ -0002_XX_00 ·		CAR P		nber S	UNCTION Status A	Rev M01



elevations are in metres and relate to OSi Geoid Model

(OSGM15) Malin Head. All Co-ordinates are in Irish

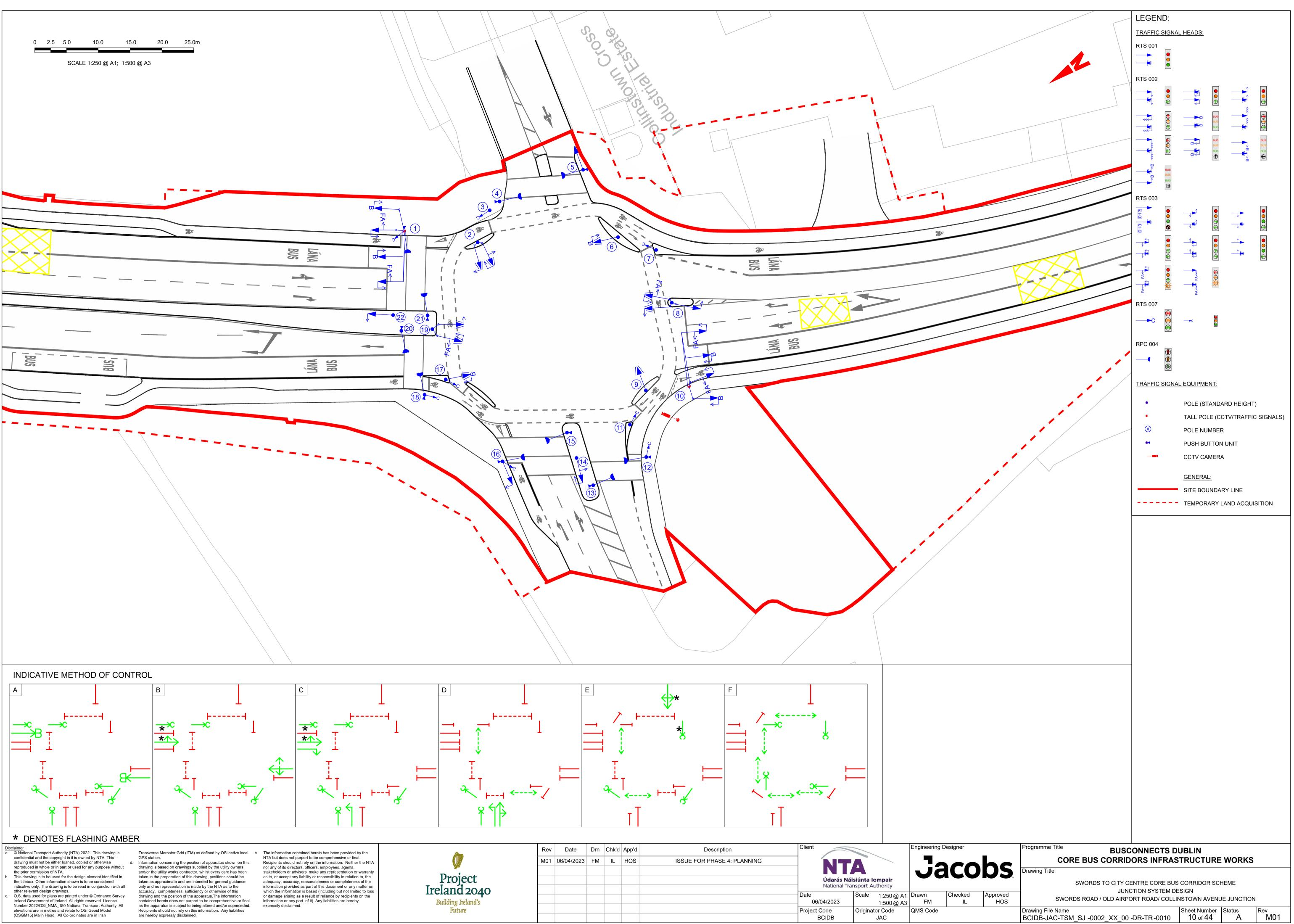
Recipients should not rely on this information. Any liabilities

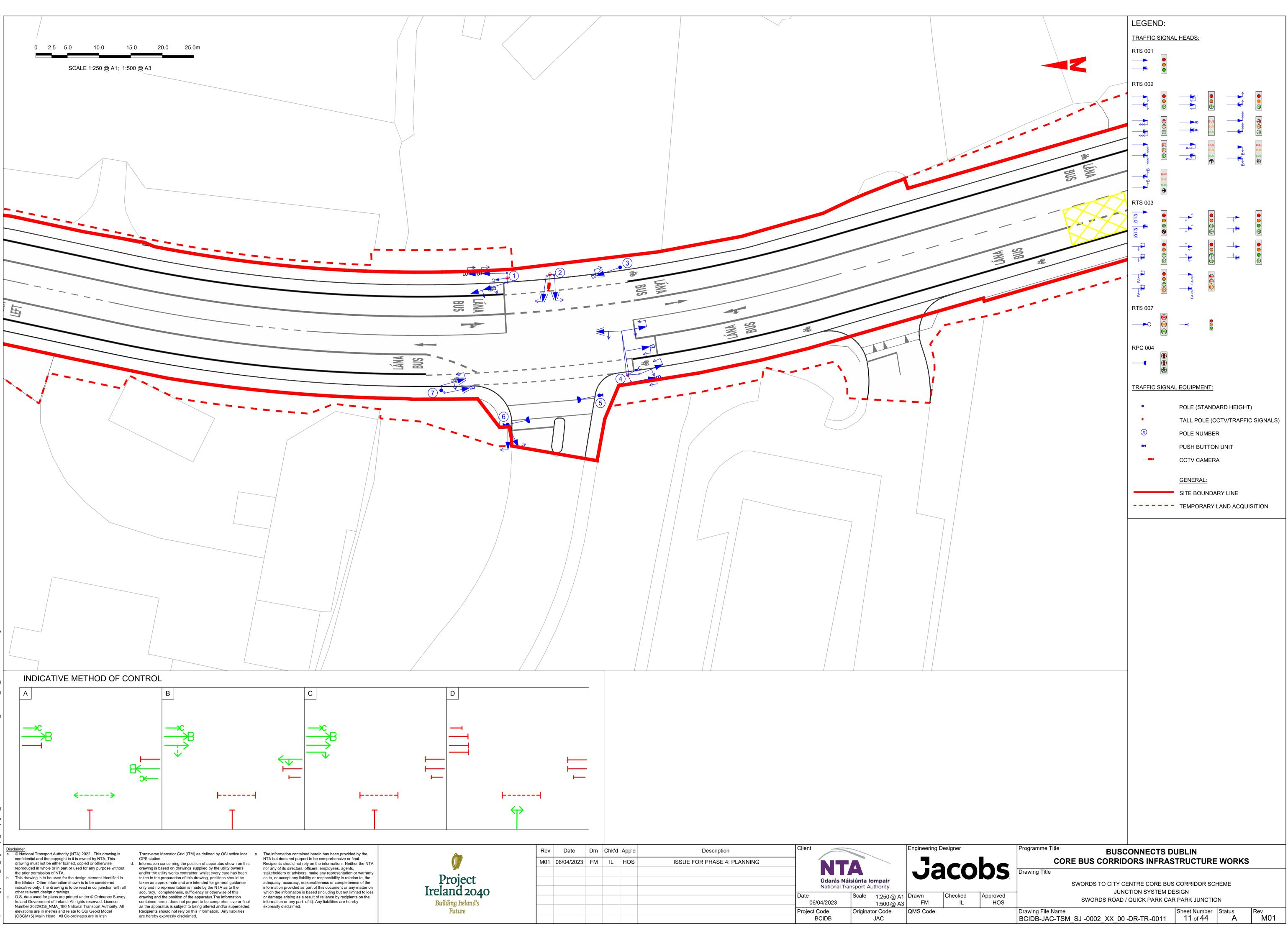
are hereby expressly disclaimed.

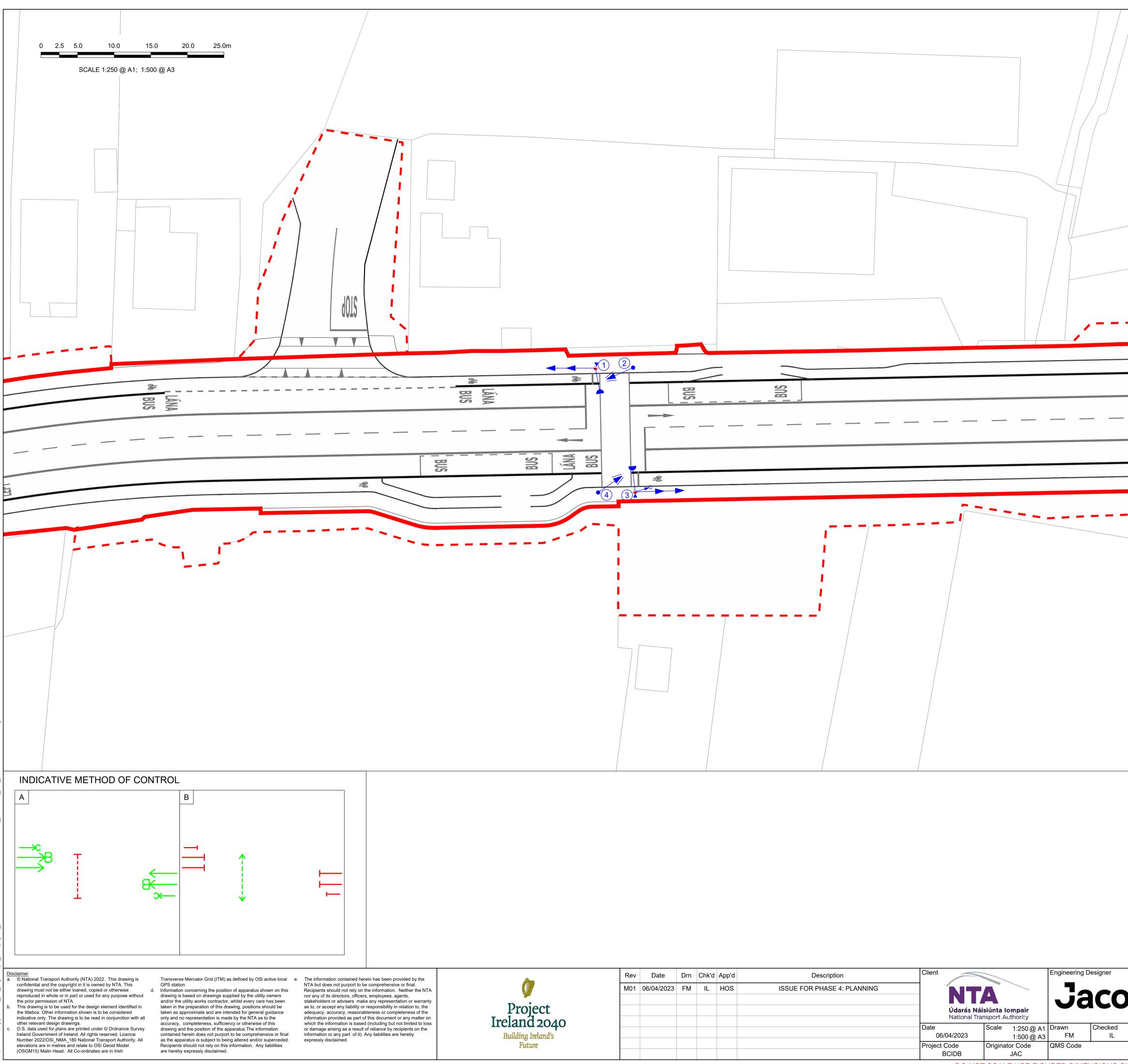
Future

	Rev	Date	Drn	Chk'd	App'd	Description	Client		Engineering D	esigner
	M01	06/04/2023	FM	IL	HOS	ISSUE FOR PHASE 4: PLANNING			٦_	
ct								siúnta lompair	Jd	
2040							Date	nsport Authority Scale 1:250 @ A1		Checked
and's							06/04/2023	1:500 @ A3		IL
							Project Code BCIDB	Originator Code JAC	QMS Code	

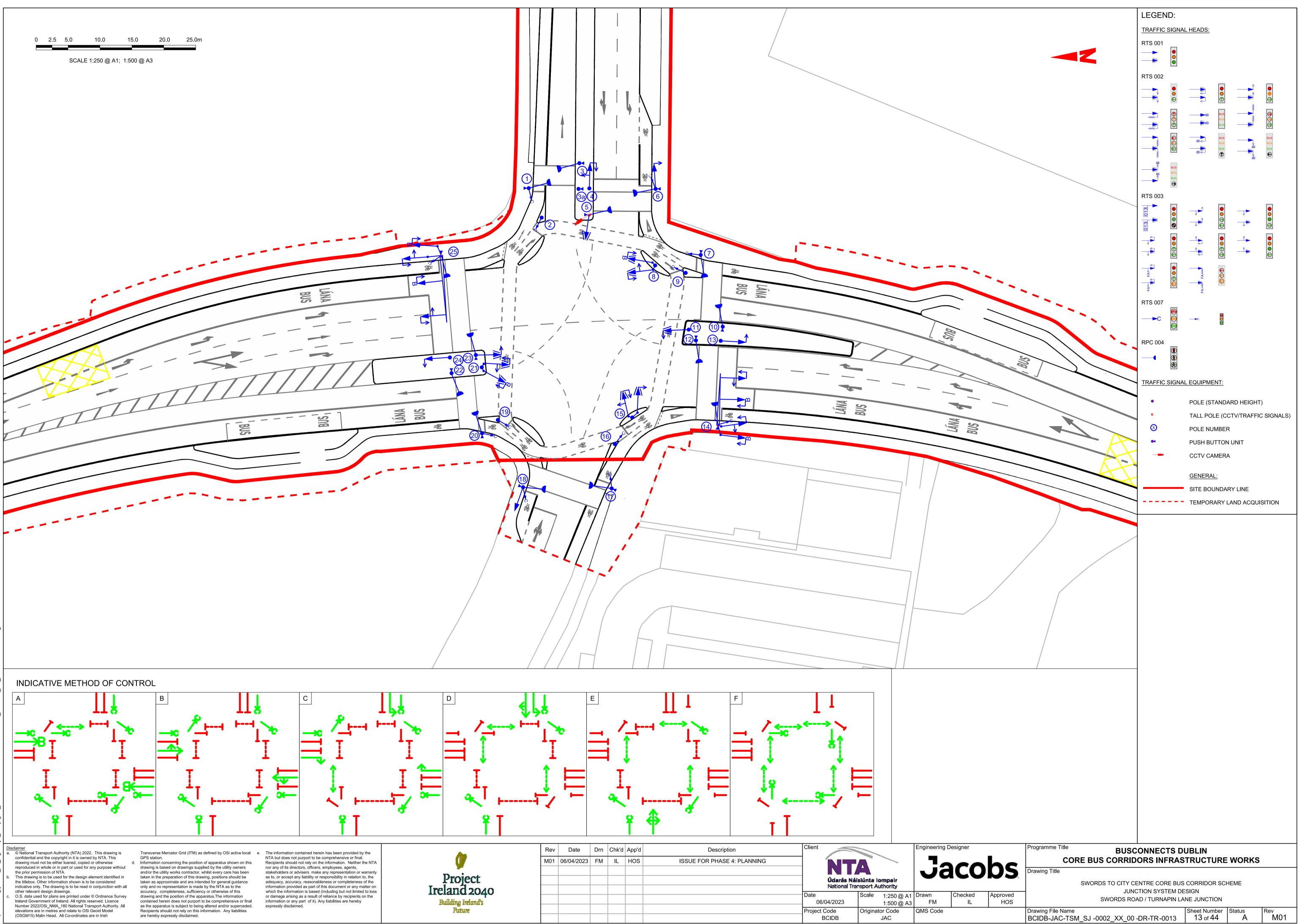
RTS 003	
TRAFFIC SIGNAL EQUIPMENT: POLE (STANDARD HEIGHT) TALL POLE (CCTV/TRAFFIC SIG POLE NUMBER PUSH BUTTON UNIT CCTV CAMERA GENERAL: SITE BOUNDARY LINE TEMPORARY LAND ACQUISITIC	
Programme Title BUSCONNECTS DUBLIN CORE BUS CORRIDORS INFRASTRUCTURE WORKS Drawing Title SWORDS TO CITY CENTRE CORE BUS CORRIDOR SCHEME	



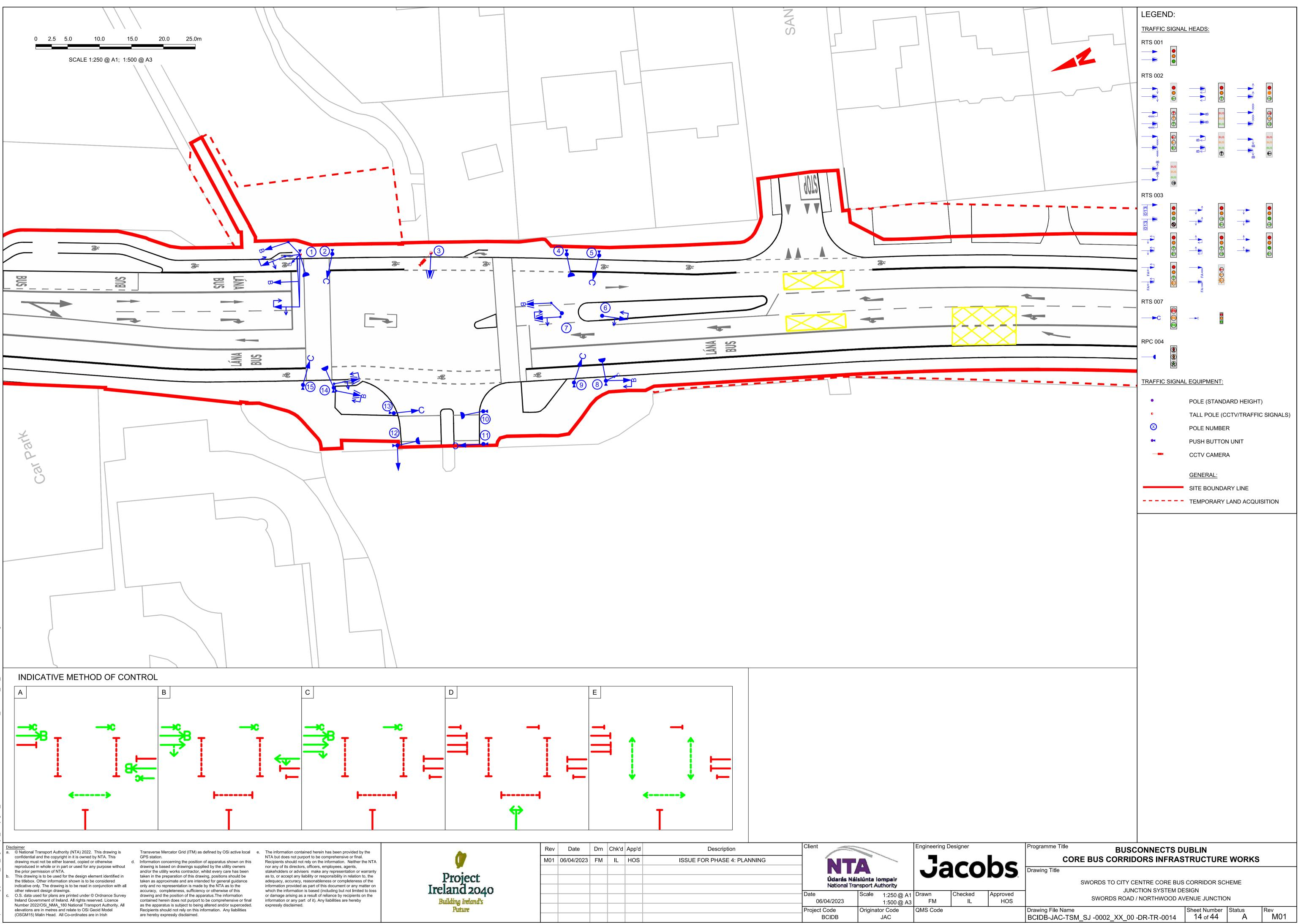




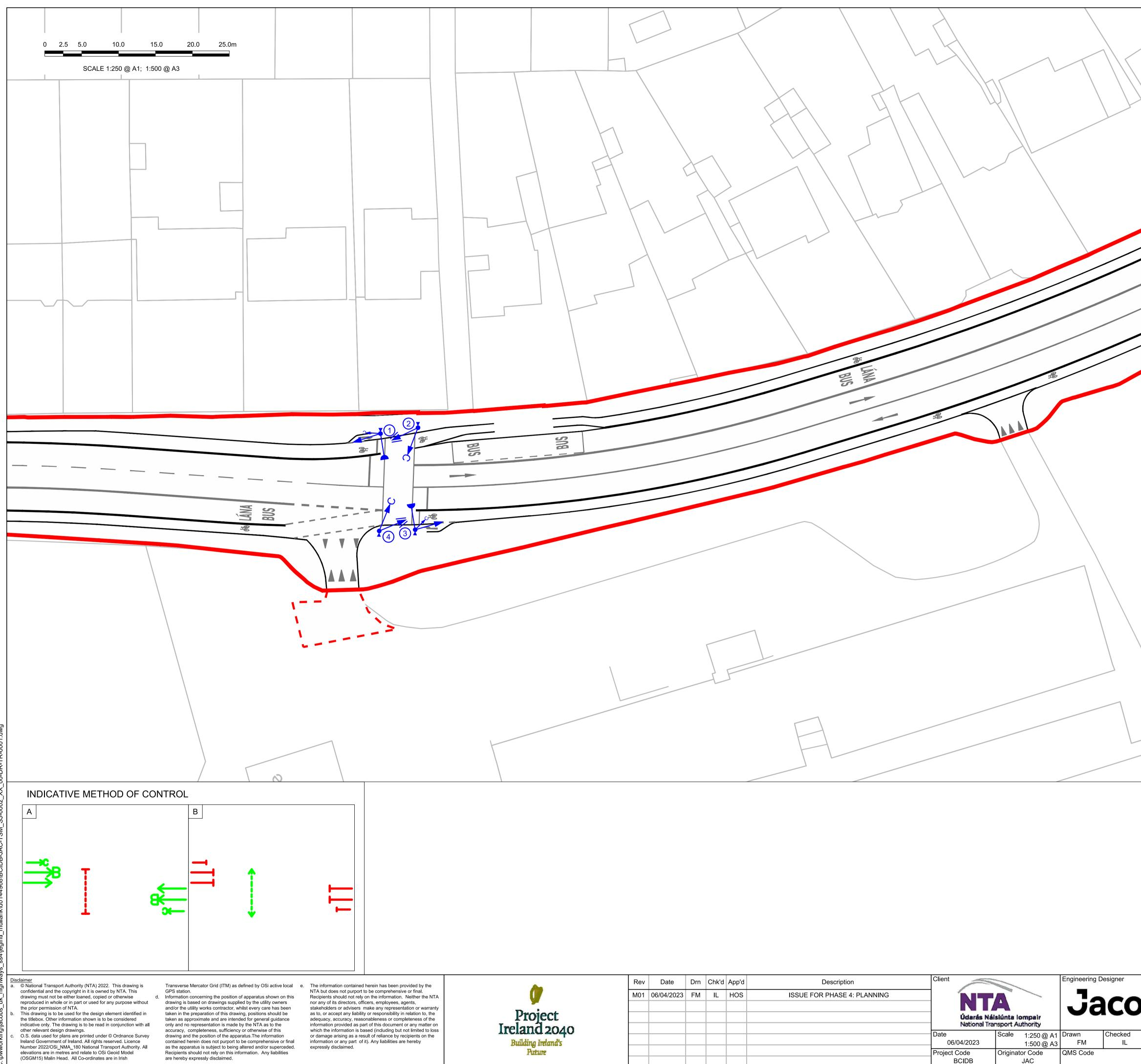
BUS								LEGEND: TRAFFIC SIGNAL HEADS: RTS 001 Image: state stat
	Rev Date Drn	Chk'd App'd	Client		Engineering Desig	ner	Programme Title	CCTV CAMERA GENERAL: SITE BOUNDARY LINE TEMPORARY LAND ACQUISITION
40 5	M01 06/04/2023 FM		Vdarás Ná National Tra Date 06/04/2023 Project Code BCIDB	i isiúnta lompair ansport Authority Scale 1:250 @ A1 1:500 @ A3	Drawn Ch	ecked Approved IL HOS	CORE BUS CORRID	ENTRE CORE BUS CORRIDOR SCHEME CTION SYSTEM DESIGN GE OF SURGEONS GROUND PEDESTRIAN CROSSING Sheet Number Status Rev



DO NOT SCALE USE FIGURED DIMENSIONS ONLY



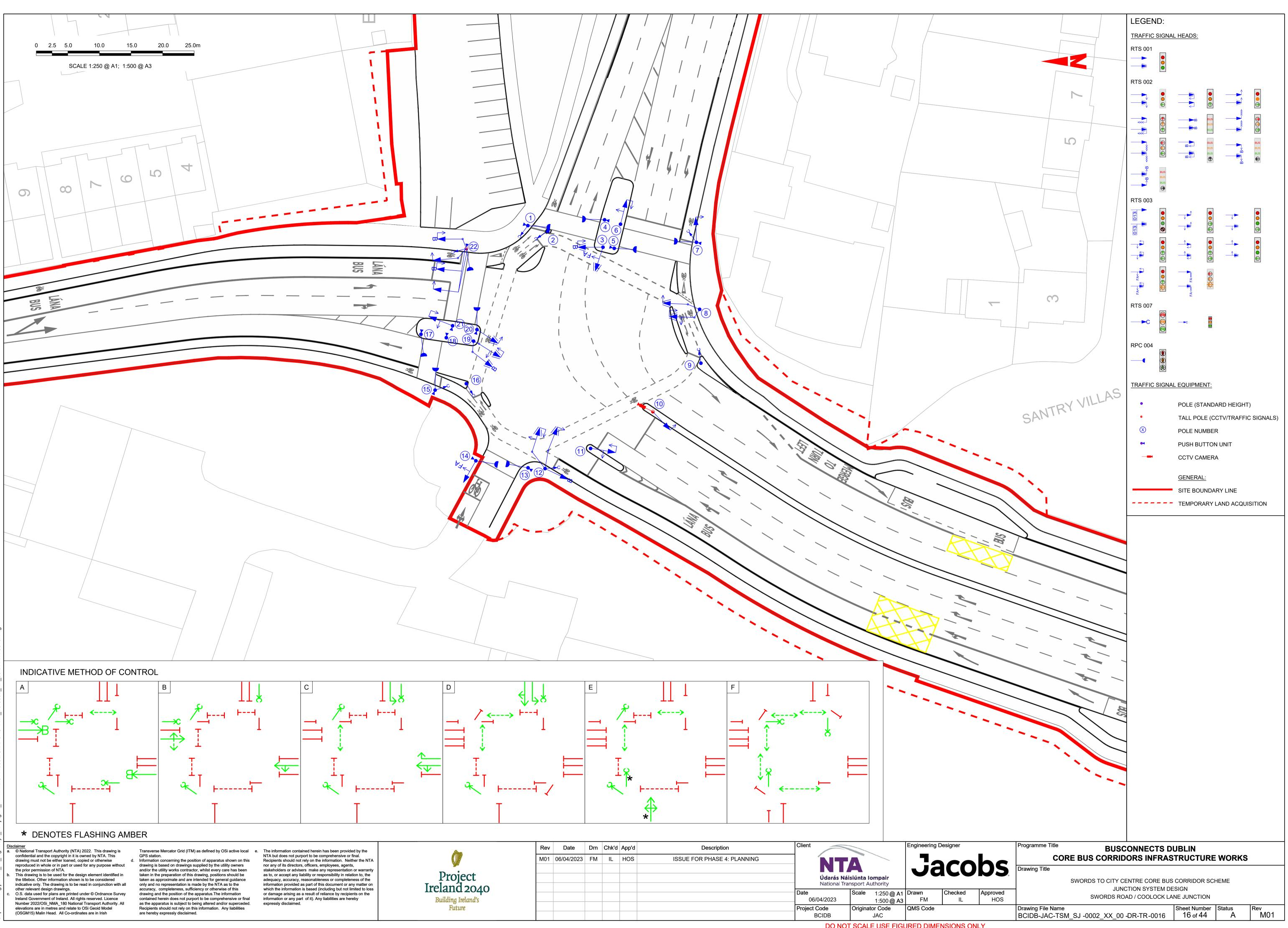
DO NOT SCALE USE FIGURED DIMENSIONS ONLY

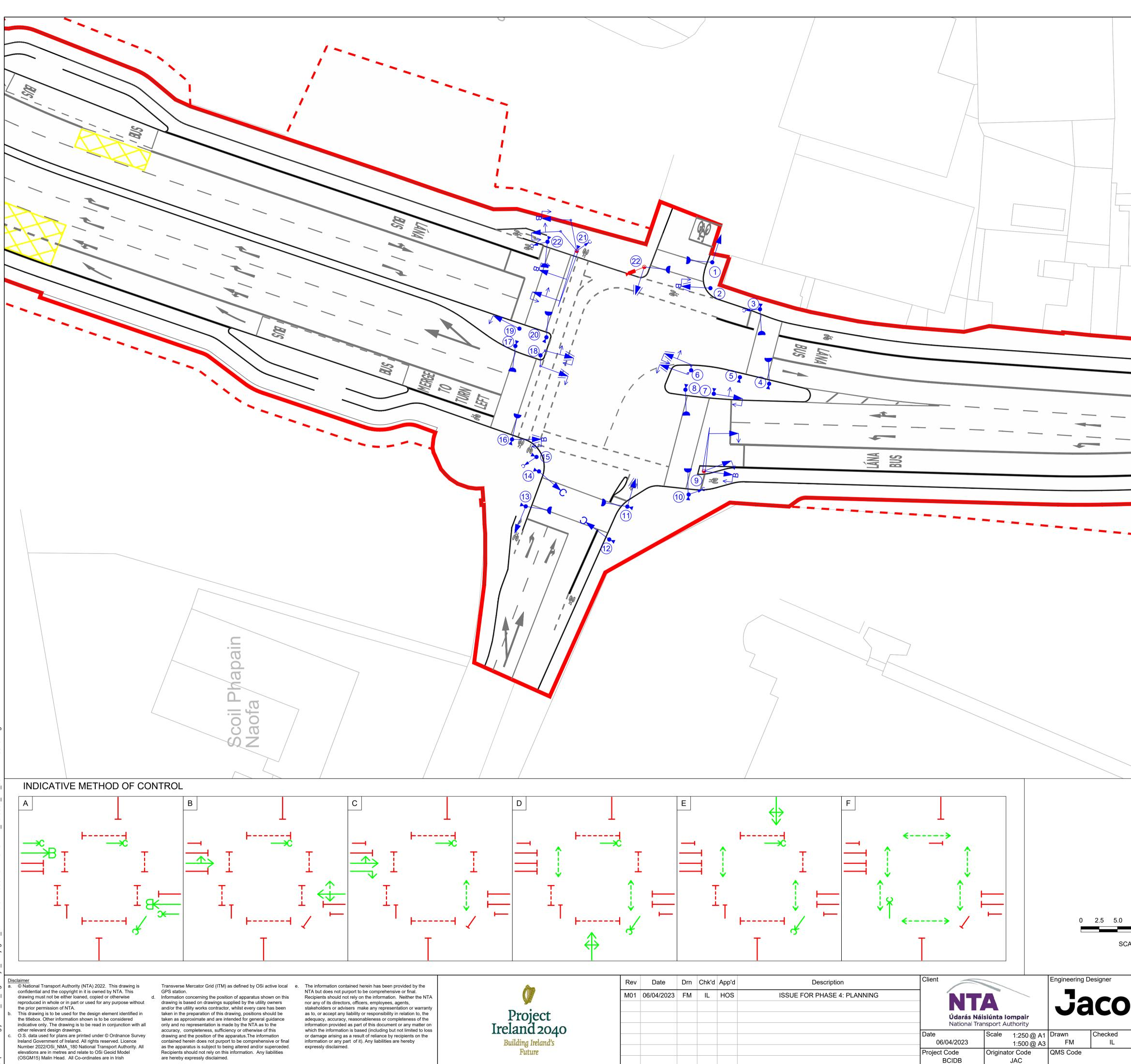


Building Ireland Puture

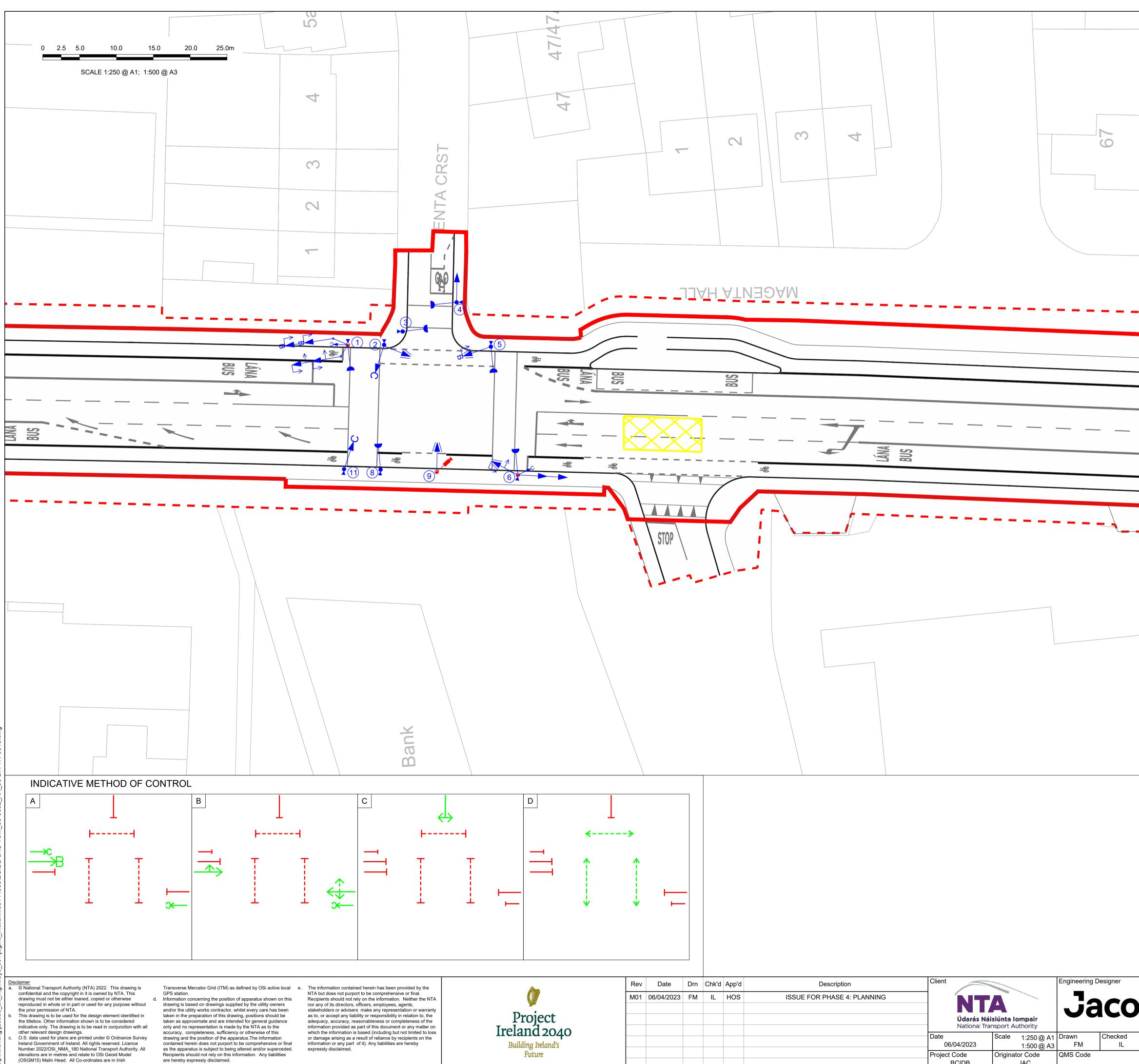
	Rev	Date	Drn	Chk'd	App'd	Description	Client				Engineering D	esigner
	M01	06/04/2023	FM	IL	HOS	ISSUE FOR PHASE 4: PLANNING]	NE			_ ٦_	
-1									Α.		Jd	CO
et								Údarás Nái: National Trar				
2040							Date		-	1:250 @ A1	Drawn	Checked
md's							06/	04/2023		1:500 @ A3	FM	IL
							Project (Originat		QMS Code	
							E	BCIDB		JAC		

		LEGEN	D:				
	$\langle \rangle$						
	$\langle \rangle \rangle$	TRAFFIC S	SIGNAL	<u>- HEADS:</u>			
		RTS 001					
/							
		RTS 002					
	, ,	—	•			_	•
			• • •		• • •		•
					BUS		
		~~~~	<ul><li><b>(</b>)</li><li><b>(</b>)</li><li><b>(</b>)</li><li><b>(</b>)</li><li><b>(</b>)</li><li><b>(</b>)</li><li><b>(</b>)</li><li><b>(</b>)</li><li><b>(</b>)</li><li><b>(</b>)</li><li><b>(</b>)</li><li><b>(</b>)</li><li><b>(</b>)</li><li><b>(</b>)</li><li><b>(</b>)</li><li><b>(</b>)</li><li><b>(</b>)</li><li><b>(</b>)</li><li><b>(</b>)</li><li><b>(</b>)</li><li><b>(</b>)</li><li><b>(</b>)</li><li><b>(</b>)</li><li><b>(</b>)</li><li><b>(</b>)</li><li><b>(</b>)</li><li><b>(</b>)</li><li><b>(</b>)</li><li><b>(</b>)</li><li><b>(</b>)</li><li><b>(</b>)</li><li><b>(</b>)</li><li><b>(</b>)</li><li><b>(</b>)</li><li><b>(</b>)</li><li><b>(</b>)</li><li><b>(</b>)</li><li><b>(</b>)</li><li><b>(</b>)</li><li><b>(</b>)</li><li><b>(</b>)</li><li><b>(</b>)</li><li><b>(</b>)</li><li><b>(</b>)</li><li><b>(</b>)</li><li><b>(</b>)</li><li><b>(</b>)</li><li><b>(</b>)</li><li><b>(</b>)</li><li><b>(</b>)</li><li><b>(</b>)</li><li><b>(</b>)</li></ul>	<b>⊳</b> ∞	BUS		<ul> <li>●</li> <li>●</li> <li>●</li> <li>●</li> </ul>
				-	BUS		
			<ul><li>●</li><li>●</li><li>●</li></ul>		BUS BUS		BUS
			$\check{\mathbf{\Theta}}$		BUS		BUS
		₩ 				Ä	
			BUS				
	18		BUS				
			U				
		RTS 003					
		013 013			•		
					$\bigcirc$		● ● ● ●
				*			
						<b>T</b>	
		€			$\bigcirc$		• • •
		FA		FA	€ O O		
			X	FA	æ		
		ш		FA			
		RTS 007					
		<b>⊳</b> С	<b>69</b> 63	<b>—</b> ►c			
		-	6 <u>0</u> 62				
		RPC 004					
			R R R				
6			(				
	5	TRAFFIC	SIGNAI		NТ·		
6		<u>1100</u>			<u>.</u>		
C		•		POLE (ST	ANDAI	RD HEIGHT	-)
2	S XO	Ð					
	4.						C SIGNALS)
		$\otimes$		POLE NUI	MBER		
		•		PUSH BU	TTON	UNIT	
				CCTV CAI	MERA		
				GENERAL	<u>.:</u>		
				SITE BOU			
				TEMPORA	ARY LA	AND ACQUI	ISITION
	Programme Title						
	BU3C				ופיי		
bs		UKS INF	KAS	IKUCTL	IKE	WUKKS	
<b>N</b> 2	Drawing Title						
	SWORDS TO CITY CE	NTRE COR			SCHE	EME	
Approved	JUNC SWORDS ROAD / MOR				CROS	SING	
HOS	Drawing File Name	•••••		Sheet Num		Status	Rev
	BCIDB-JAC-TSM SJ -0002 XX 00 -		15	15 of 4		A	1 M01



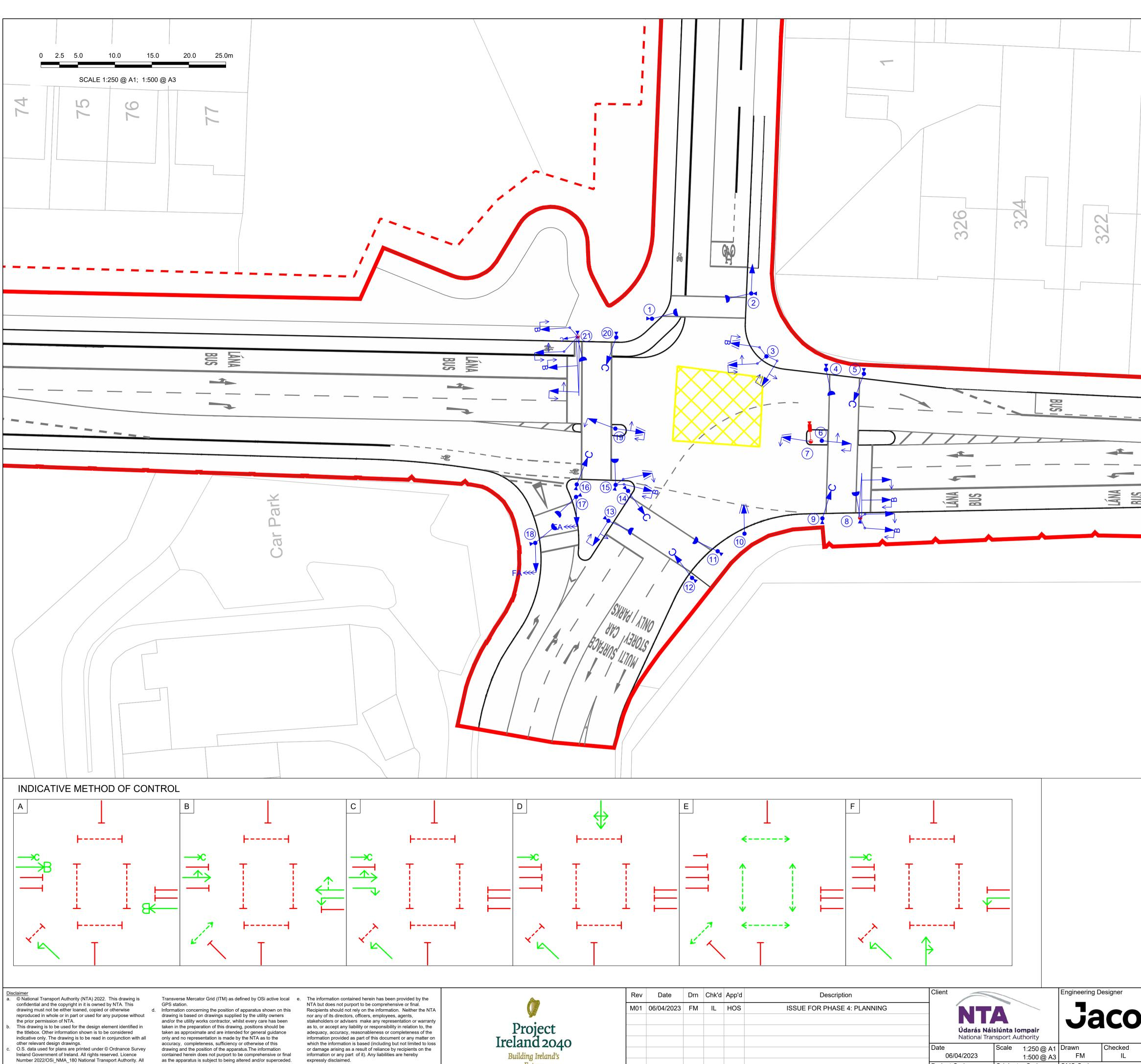


	S U		RTS 001		BUS BUS BUS BUS BUS BUS BUS BUS BUS BUS		● ● ● ● ● ● ● ● ● ● ● ● ● ● ● ● ● ● ●
			RTS 007 				
				GNAL EQUIPM POLE (S TALL PC POLE NI PUSH BI CCTV CA <u>GENERA</u> SITE BO	TANDAR DLE (CCT JMBER JTTON U AMERA AL: UNDARY	NIT	C SIGNALS)
10.0	15.0 20.0	25.0m					
ALE 1:250 @ A1							
bs.	Programme Title	BUS RE BUS CORRIE SWORDS TO CITY C		RASTRUCT			
Approved HOS	Drawing File Name			AVENUE JUNC	nber St	atus A	Rev M01



JAC

		LEGEND:			
		TRAFFIC SIGNAL	<u>HEADS:</u>		
		RTS 001			
		RTS 002		٨	
					● ● ⊖
			BUS		
	0000				0
			BUS BUS BUS		BUS BUS BUS
		¥		B	€
		BUS BUS BUS			
		RTS 003			
		013		<b>_</b> ►	
					$\bigcirc$
	JJAH AT				•
		FA	FA «		
		RTS 007	a		
			<b>→</b> C		
		RPC 004			
		<ul> <li>(𝔅)</li> <li>(𝔅)</li> <li>(𝔅)</li> </ul>			
		TRAFFIC SIGNA	<u>- EQUIPMENT.</u>		
		•	POLE (STAND		
		×	TALL POLE (C		SIGNALS)
		•1	PUSH BUTTO		
	1		CCTV CAMER	A	
			GENERAL:		
			SITE BOUNDA	RY LINE	
			TEMPORARY	LAND ACQUI	SITION
	7				
•		ONNECTS DI		WODVO	
bs	Programme Title <b>CORE BUS CORRID</b> Drawing Title			WORKS	
bs.	Drawing Title	ORS INFRAS	CORRIDOR SCI		
Approved HOS	Drawing Title	ORS INFRAS	CORRIDOR SCI	HEME	Rev



Future

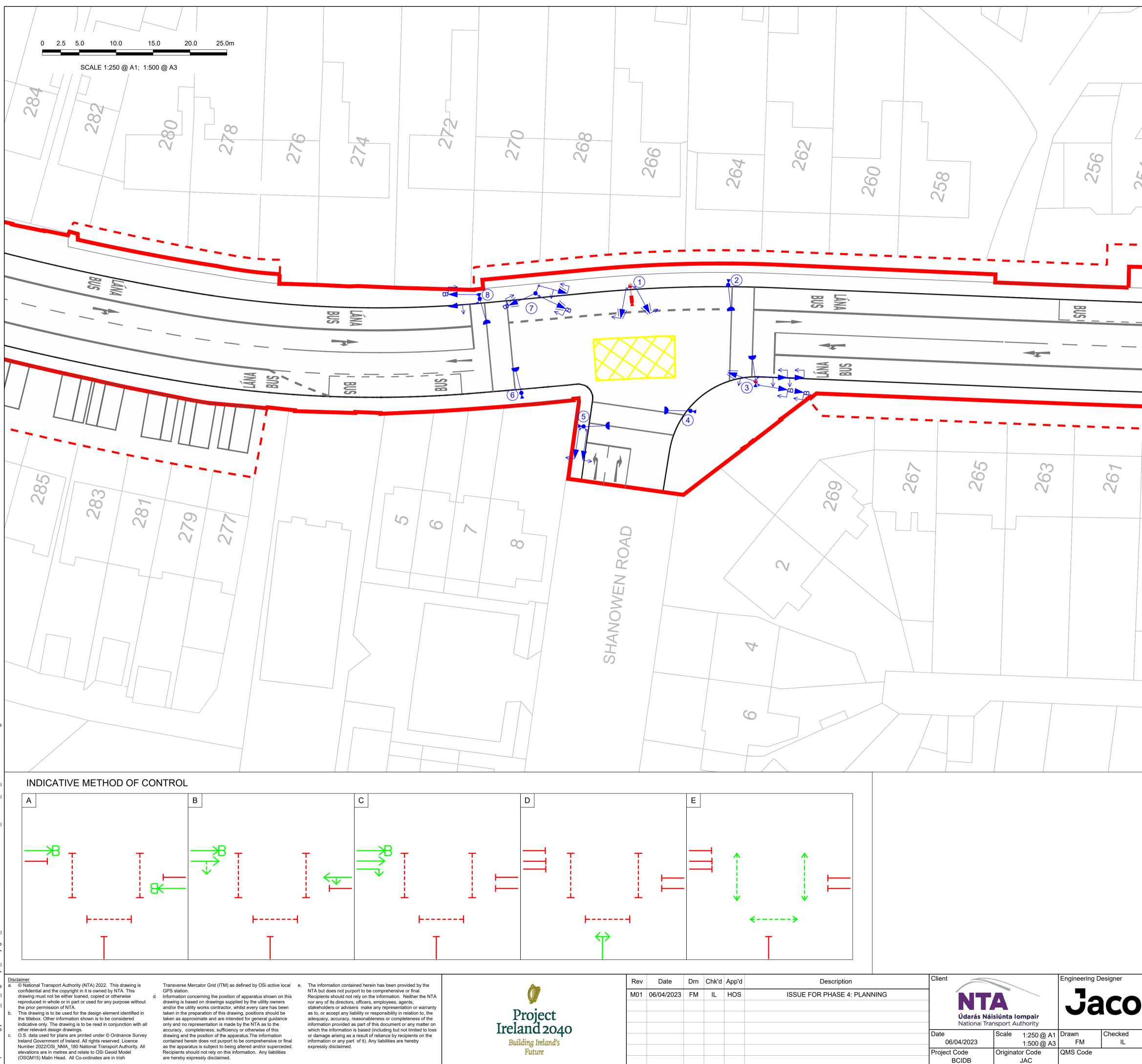
elevations are in metres and relate to OSi Geoid Model (OSGM15) Malin Head. All Co-ordinates are in Irish

Recipients should not rely on this information. Any liabilities

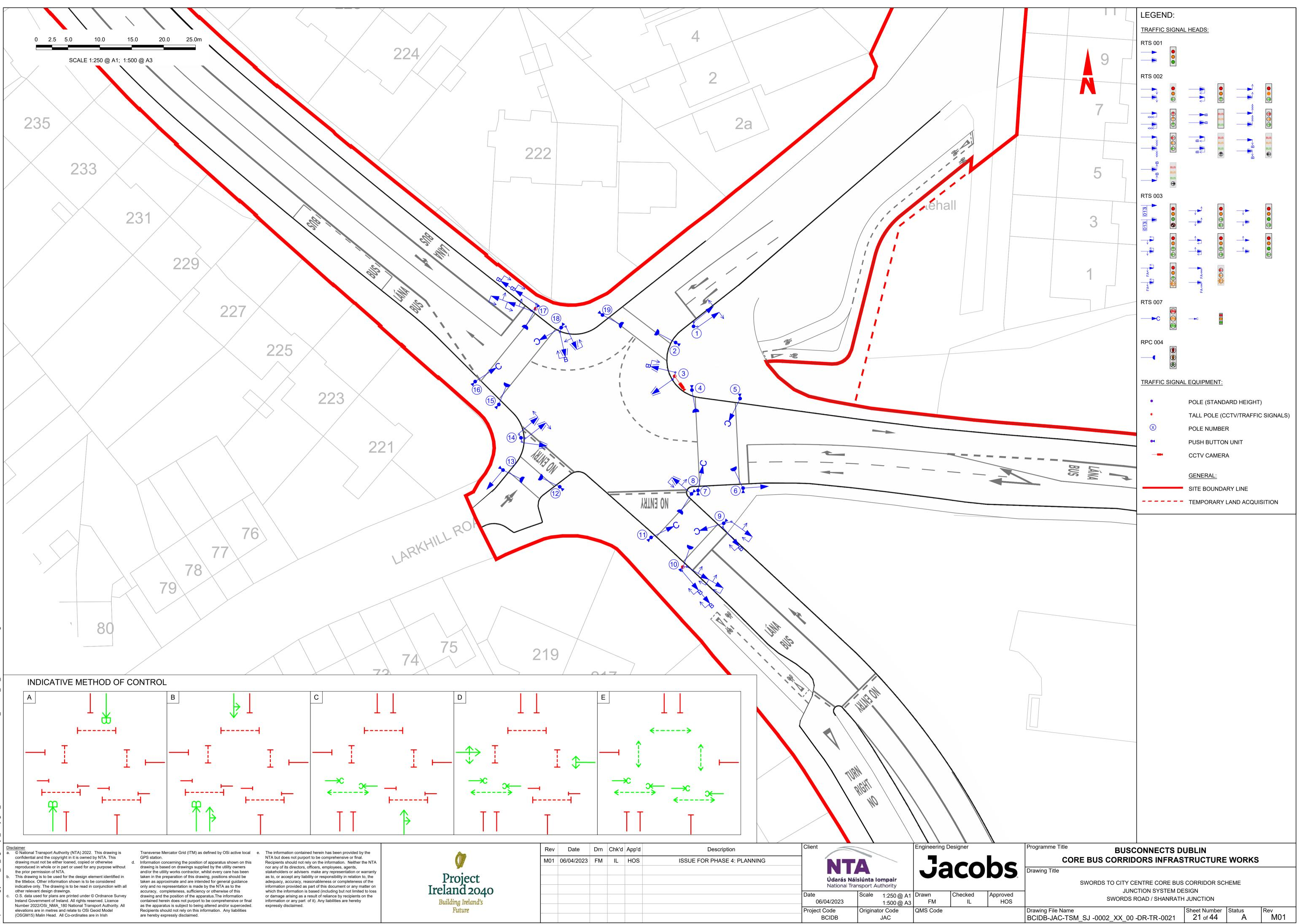
are hereby expressly disclaimed.

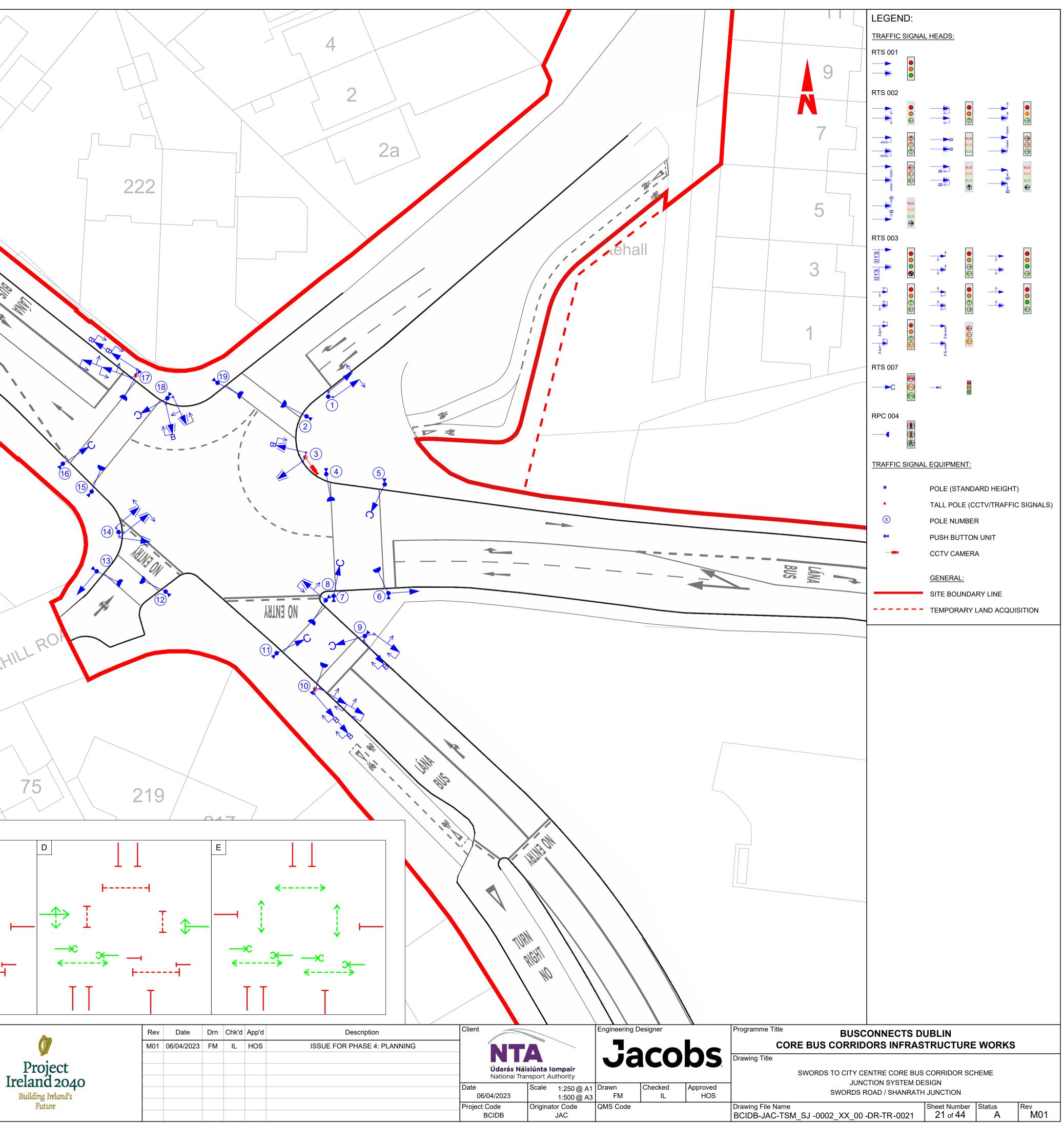
	Rev Date		Drn	Chk'd	App'd	Description	Client		Engineering D	Designer	
	M01	06/04/2023	FM	IL	HOS	ISSUE FOR PHASE 4: PLANNING	ŃT		-12		ļ
ct								<b>siúnta Iompair</b> nsport Authority	VU		
2040 md's							Date 06/04/2023	Scale 1:250 @ A1 1:500 @ A3		Checked IL	A
							Project Code BCIDB	Originator Code JAC	QMS Code		

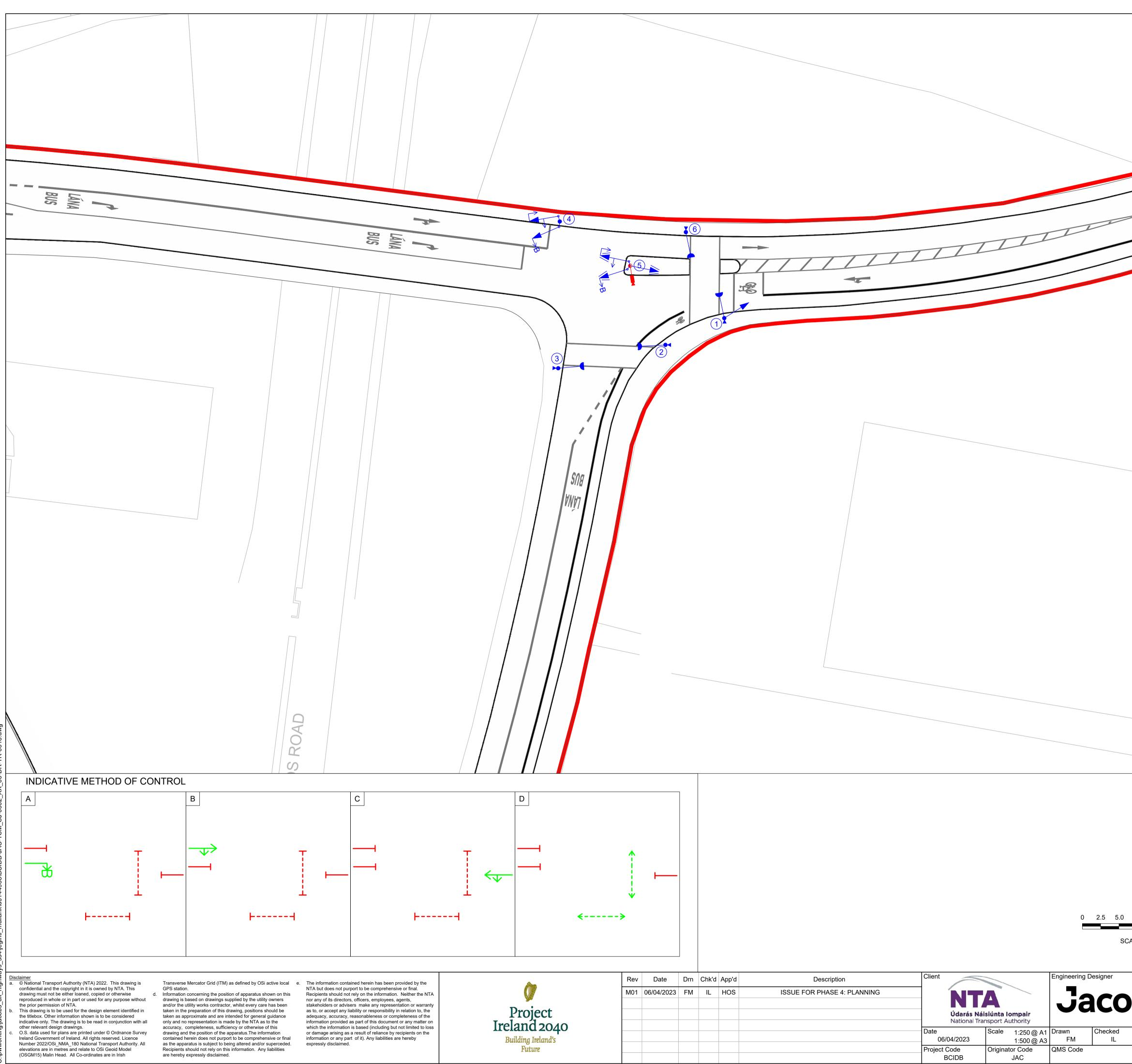
320	310	LEGEND: TRAFFIC SIGNAL RTS 001 RTS 002 RTS 002			● ● ● ● ● ● ● ■ BUS BUS BUS BUS BUS BUS
č		RTS 003			
BUS	BUS	C €9 RPC 004			
		TRAFFIC SIGNAI	POLE (STAND, TALL POLE (C POLE NUMBE PUSH BUTTON CCTV CAMER, GENERAL: SITE BOUNDA TEMPORARY	CTV/TRAFFIG R N UNIT A RY LINE	C SIGNALS)
bbs.	CORE BUS CORRID		CORRIDOR SCI		
HOS	SWORDS ROAD / O Drawing File Name BCIDB-JAC-TSM_SJ -0002_XX_00		Sheet Number 19 of 44	Status A	Rev M01



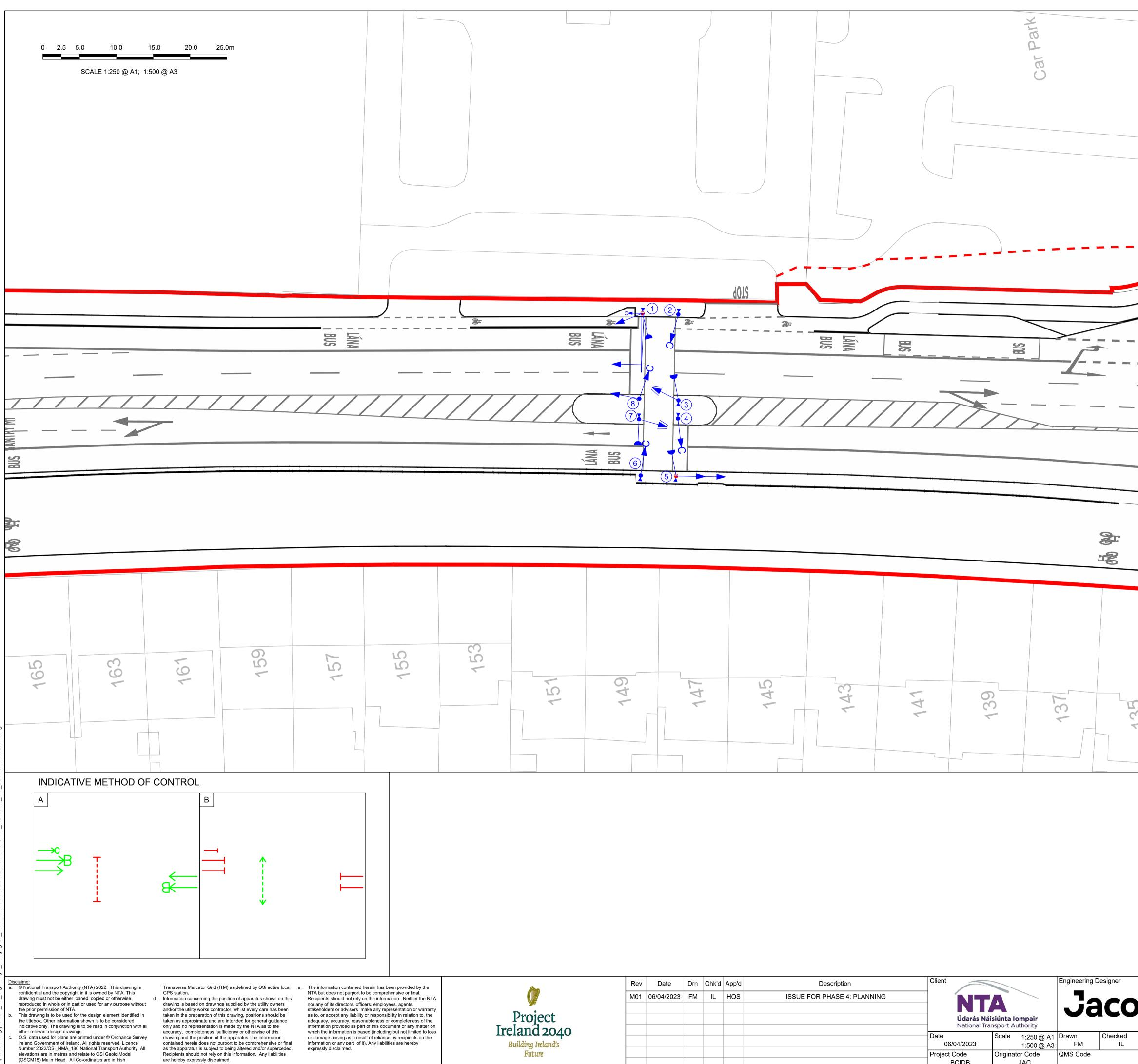
		EGEND: RAFFIC SIGNAL IS 001 IS 002 IS 002			● ● ● ● ● ● ● ● ● ● ● ● ● ● ● ● ● ● ●
32       32         32       32		RAFFIC SIGNAL	POLE (STAN TALL POLE ( POLE NUMBI PUSH BUTTO CCTV CAMEI <u>GENERAL:</u> SITE BOUND	DARD HEIGHT CCTV/TRAFFIG ER DN UNIT RA	C SIGNALS)
Drawing Title	JS CORRIDOR RDS TO CITY CENTR JUNCTIO SWORDS ROAD / S	RE CORE BUS ( IN SYSTEM DES SHANOWEN RO	CORRIDOR SC		Rev M01







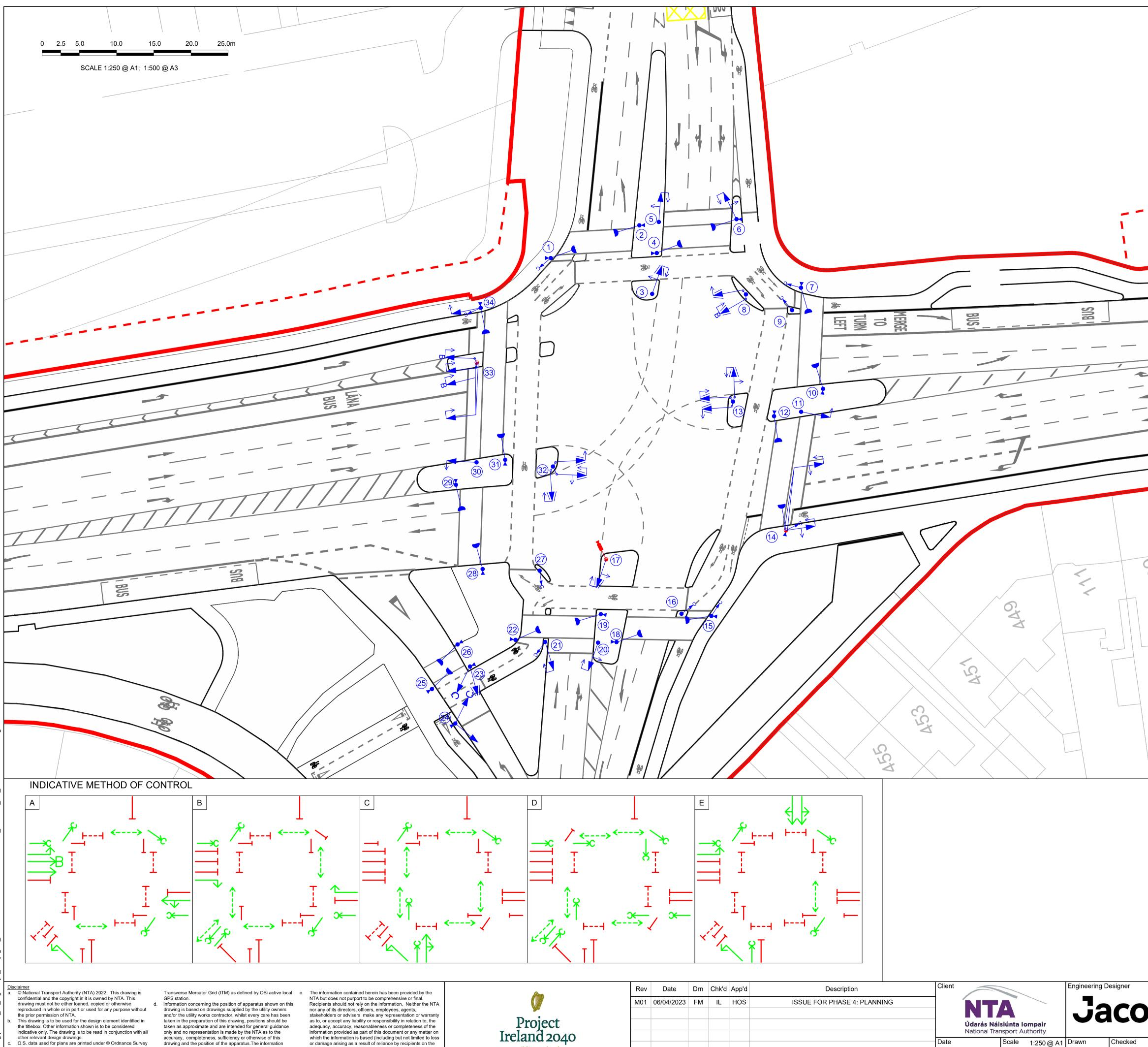
		LEGEND:			
		TRAFFIC SIGNA	L HEADS:		
		RTS 001			
		RTS 002	<b>&gt;</b>	<b>_</b> ↑	
					•
				s	
					BUS
			ві	JS SI	BUS BUS
		₩			$igodoldsymbol{igodoldsymbol{\Theta}}$
		BUS			
		BUS			
		RTS 003			
		← □			G
			E FA		
		FA←	- FA	*	
		RTS 007	_		
		<b>69</b>			
		C (⊗ ⊗	<b>-</b> C		
	Clubhouse	RPC 004			
	Ciubilouse				
		¶ (♠) (♠)			
		TRAFFIC SIGNA		<u>.</u>	
		•	POLE (STAN	DARD HEIGH	Т)
		۲	TALL POLE (	(CCTV/TRAFFI	C SIGNALS)
		$\bigotimes$	POLE NUMB	ER	
		•	PUSH BUTT	ON UNIT	
			CCTV CAME		
			GENERAL:		
			SITE BOUNE	DARY LINE	
			TEMPORAR	Y LAND ACQU	ISITION
10.0	15.0 20.0 25.0m				
ALF 1.250 @ 41	: 1:500 (a) A3				
ALE 1:250 @ A1	; 1:500 @ A3				
ALE 1:250 @ A1					
	Programme Title BUSC	ONNECTS D			
	Programme Title BUSC CORE BUS CORRID			E WORKS	;
CALE 1:250 @ A1	Programme Title <b>CORE BUS CORRID</b> Drawing Title	ORS INFRAS	TRUCTUR		5
bs	Programme Title BUSC CORE BUS CORRID Drawing Title SWORDS TO CITY CE	ORS INFRAS	CORRIDOR S		5
	Programme Title <b>CORE BUS CORRID</b> Drawing Title SWORDS TO CITY CE JUNC	ORS INFRAS	CORRIDOR S	CHEME	5



149	147	145	C4	141	230	131	205

	Rev	Date	Drn	Chk'd	App'd	Description	Client		Engineering D	esigner
et	M01	06/04/2023	FM	IL	HOS	ISSUE FOR PHASE 4: PLANNING	<b>NT</b> Údarás Nái	siúnta lompair	Ja	
040							National Trai Date	Scale 1:250 @ A1		Checked
nd's							06/04/2023 Project Code BCIDB	1:500 @ A3 Originator Code JAC	FM QMS Code	IL

		LEGEN	ID:				
		TRAFFIC	<u>SIG</u> NAL	<u>. HEA</u> DS:			
		RTS 001					
			•				
		RTS 002					
				<b>——</b> —	BUS		$\Theta$
			(†) (†) (†)		BUS	<b>&gt;</b>	
			<b>€</b> €		BUS	<b>—</b>	BUS
			$\check{igodol}$	B	BUS		BUS
		<b>8</b>	BUS			ш	
			BUS BUS				
		570.000	$\bigcirc$				
		RTS 003					
		013					
		013	0		$\mathbf{O}$		$\Theta$
		<b>_</b>					
							$\bigcirc$
		₽ ₽		FA	€ O		
		FA	X	FA	×		
		RTS 007					
	BUS		<b>6</b> 0				
		— <b>►</b> C	63) 63)	<b>-</b>			
		RPC 004					
			×				
		TRAFFIC	SIGNAL	_ EQUIPME			
			SIGNAL		<u></u>		
		•		POLE (ST	TANDAF	RD HEIGHT	-)
ANA	BUS	۲		TALL PO	LE (CC ⁻	TV/TRAFFI	C SIGNALS)
		$\otimes$		POLE NU	MBER		
		••		PUSH BU		JNIT	
				CCTV CA			
				<u>GENERA</u>	<u>L:</u>		
				SITE BOU	JNDAR	Y LINE	
				TEMPOR	ARY LA	ND ACQU	ISITION
	Programme Title BUSC	ONNEC [.]	וח צז	JBI IN			
	CORE BUS CORRID				JRE \	NORKS	
bs	Drawing Title						
	SWORDS TO CITY CE				R SCHE	ME	
Approved	JUNC	TION SYST					
HOS	SWORDS ROAD / HOLY	CHILD CHU	JRCH P	EDESTRIA	N CRO	SSING	



O.S. data used for plans are printed under © Ordnance Survey Ireland Government of Ireland. All rights reserved. Licence Number 2022/OSi_NMA_180 National Transport Authority. All elevations are in metres and relate to OSi Geoid Model (OSGM15) Malin Head. All Co-ordinates are in Irish

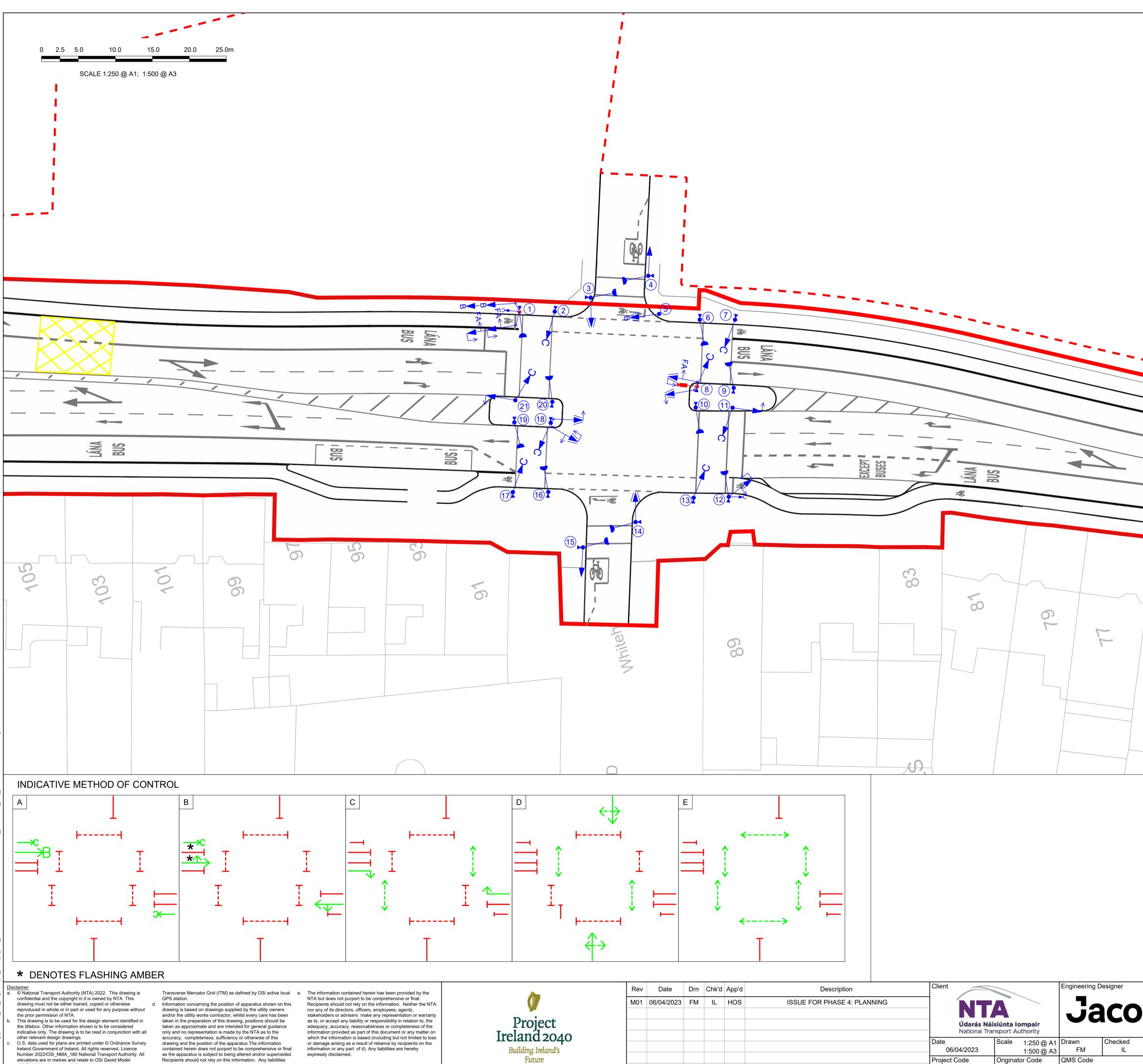
contained herein does not purport to be comprehensive or final as the apparatus is subject to being altered and/or superceded. Recipients should not rely on this information. Any liabilities are hereby expressly disclaimed.

adequacy, accuracy, reasonableness or completeness of the information provided as part of this document or any matter on which the information is based (including but not limited to loss or damage arising as a result of reliance by recipients on the information or any part of it). Any liabilities are hereby expressely disciplined expressly disclaimed.



	Rev	Date	Drn	Chk'd	App'd	Description	Client	Engineering Designer				
	M01	06/04/2023	FM	IL	HOS	ISSUE FOR PHASE 4: PLANNING	ŃT		- 12	CO		
ct							<b>Údarás Náisiúnta Iompair</b> National Transport Authority		Jace			
2040 md's							Date 06/04/2023	Scale 1:250 @ A1 1:500 @ A3	Drawn FM	Checked IL		
							Project Code BCIDB	Originator Code JAC	QMS Code			

		LEGEN TRAFFIC RTS 001			BUS BUS BUS BUS BUS BUS BUS BUS BUS BUS		● ● ● ● ● ● ● ● ● ● ● ● ● ●
		RTS 007					
2	Programme Title			TALL PO POLE NU PUSH BU CCTV CA SITE BOU TEMPOR	TANDA LE (CC JMBER JTTON MERA <u>L:</u> JNDAR	UNIT	C SIGNALS)
Approved HOS	Drawing Title SWORDS TO CITY CE JUNC SWORDS ROA Drawing File Name BCIDB-JAC-TSM_SJ -0002_XX_00	CTION SYST	TEM DE S AVEN	SIGN	TION	EME Status A	Rev M01

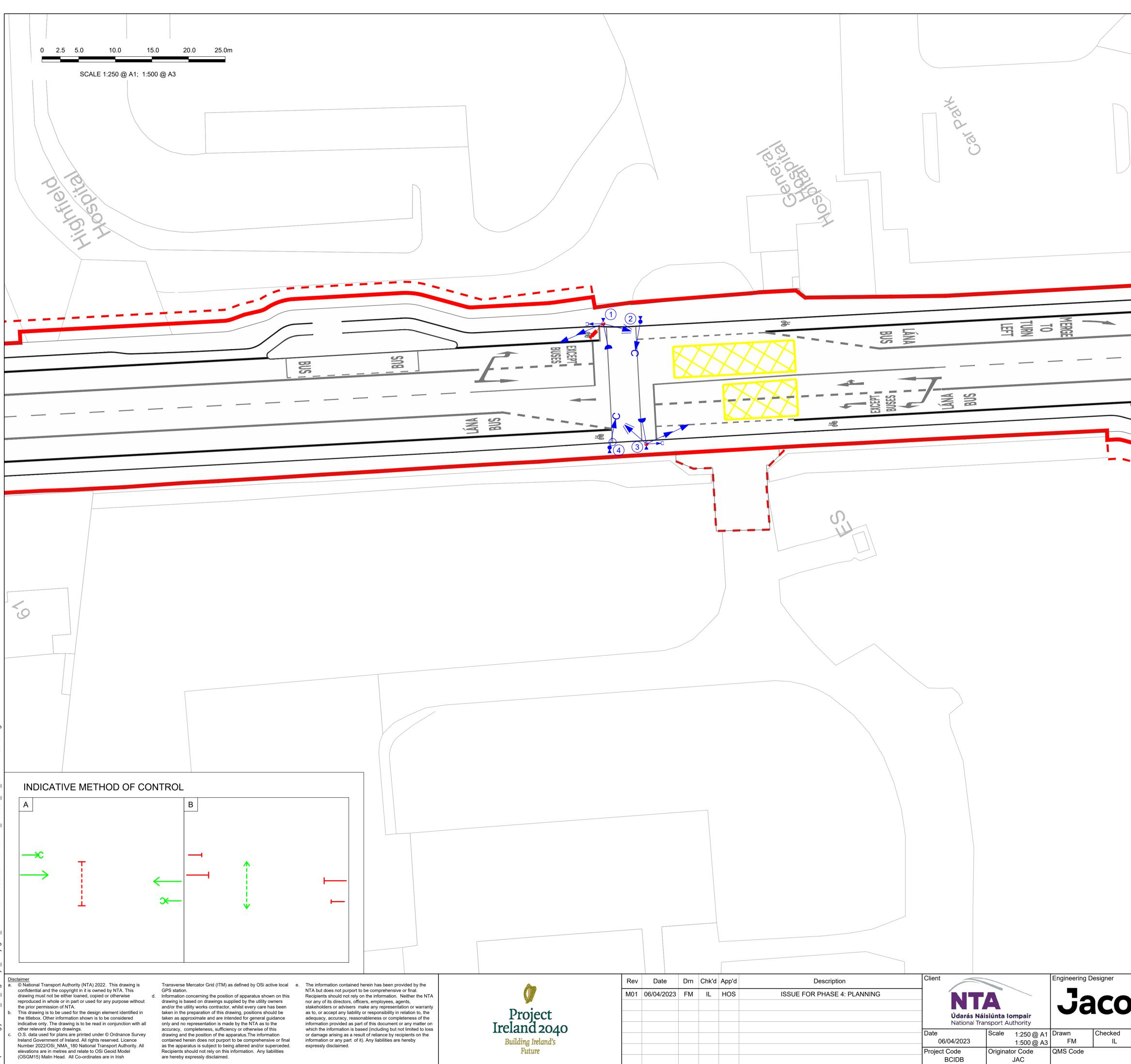


(OSGM15) Malin Head. All Co-ordinates are in Irish

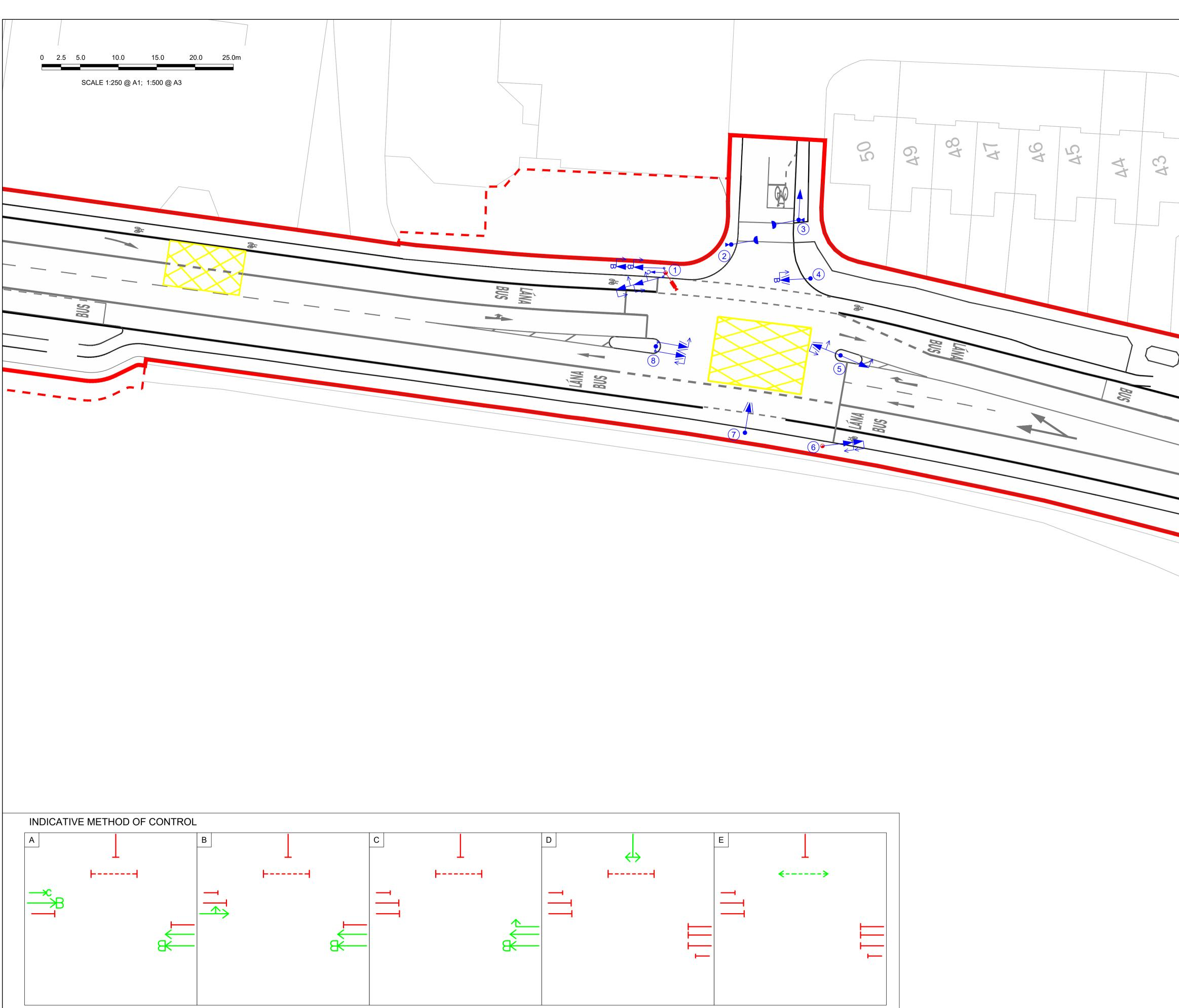
are hereby expressly disclaimed.

JAC

		LEGEND: TRAFFIC SIGNAL RTS 001 RTS 002 RTS 002 C C C C C C C C C C C C C			
		RTS 003			
		RPC 004		CTV/TRAFFI R N UNIT	
	S C C		GENERAL: SITE BOUNDA TEMPORARY		IISITION
bs.	CORE BUS CORRID		CORRIDOR SC		<b>)</b>
Approved HOS	SWORDS RO Drawing File Name BCIDB-JAC-TSM_SJ -0002_XX_00	AD / IVERAGH RO/ 	AD JUNCTION Sheet Number 25 of 44	Status A	Rev M01



	/						]
/		LEGEND	):				
		TRAFFIC SI	IGNAL	HEADS:			
	<b>A</b>	RTS 001					
			•				
		RTS 002	_			٨	
			• • •				•
						*	
			<ul> <li>(*)</li> <li>(*)</li></ul>	<b>⊳</b> ∞	BUS		
					BUS		
/			() () () ()		BUS BUS BUS		BUS BUS
					٢		BUS
			BUS				
			BUS				
		RTS 003					
		013	•	<b>_</b> _		<b>_</b> _	
			0				
		, r		1		1	
		↓	$\bigcirc$				• • • •
		¥		₹J		-	
		<u> </u>		FA			
		FA	<b>O</b>	FA	<del>x</del>		
		RTS 007		Ω.			
			<b>60</b>				
	BU	<b>−</b> C	<u>69</u> 69	— <b>►</b> C			
	BUS						
		RPC 004	<b>R</b> <b>R</b>				
			<b>?</b>				
					- N I <del>- T</del>		
		TRAFFIC SI	IGNAL		<u>-INT:</u>		
		•		POLE (ST	TANDA	RD HEIGHT	·)
		۲		TALL PO	LE (CC	TV/TRAFFI	C SIGNALS)
		$\otimes$		POLE NU	MBER		
		••		PUSH BU	ITTON	UNIT	
				CCTV CA			
				GENERA	<u>L:</u>		
				SITE BOU	JNDAF	INE INE	
				TEMPOR	ARY L	AND ACQUI	SITION
	Programme Title BUSC		S DL	JBLIN			
ha	CORE BUS CORRID				JRE	WORKS	
bs	Drawing Title						
	SWORDS TO CITY CE	ENTRE CORE			R SCH	EME	
Approved HOS	SWORDS ROAD / HIGHF				N CRC	SSING	
	Drawing File Name BCIDB-JAC-TSM_SJ -0002_XX_00 -	-DR-TR-002		Sheet Num 26 of 4		Status A	Rev M01
	י טע_^^_טוטי ייטרט-יטרטי ייטער^	UU2-۱۱۱-0U2			· •	1 1	



 <u>Disclaimer</u>
 a. © National Transport Authority (NTA) 2022. This drawing is confidential and the copyright in it is owned by NTA. This drawing must not be either loaned, copied or otherwise reproduced in whole or in part or used for any purpose without

the prior permission of NTA. This drawing is to be used for the design element identified in the titlebox. Other information shown is to be considered indicative only. The drawing is to be read in conjunction with all other relevant design drawings. O.S. data used for plans are printed under © Ordnance Survey Ireland Government of Ireland. All rights reserved. Licence Number 2022/OSi_NMA_180 National Transport Authority. All

- elevations are in metres and relate to OSi Geoid Model (OSGM15) Malin Head. All Co-ordinates are in Irish
- d. Information concerning the position of apparatus shown on this drawing is based on drawings supplied by the utility owners and/or the utility works contractor, whilst every care has been taken in the preparation of this drawing, positions should be taken as approximate and are intended for general guidance only and no representation is made by the NTA as to the accuracy, completeness, sufficiency or otherwise of this drawing and the position of the apparatus. The information contained herein does not purport to be comprehensive or final as the apparatus is subject to being altered and/or superceded. Recipients should not rely on this information. Any liabilities

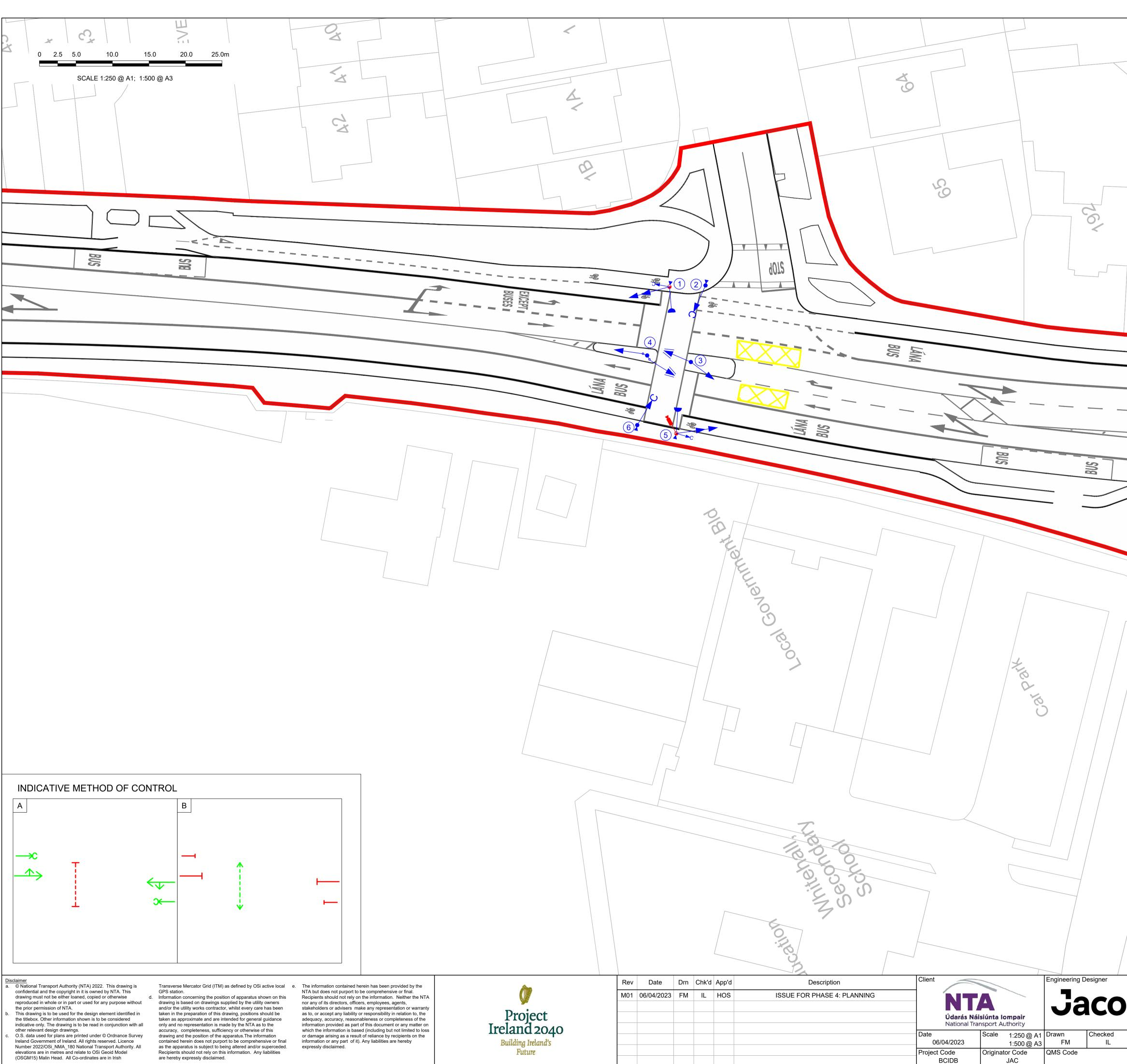
are hereby expressly disclaimed.

Transverse Mercator Grid (ITM) as defined by OSi active local GPS station. Information concerning the position of apparatus shown on this nor any of its directors, officers, employees, agents, stakeholders or advisers make any representation or warranty as to, or accept any liability or responsibility in relation to, the adequacy, accuracy, reasonableness or completeness of the information provided as part of this document or any matter on which the information is based (including but not limited to loss or damage arising as a result of reliance by recipients on the information or any part of it). Any liabilities are hereby expressely disciplined expressly disclaimed.

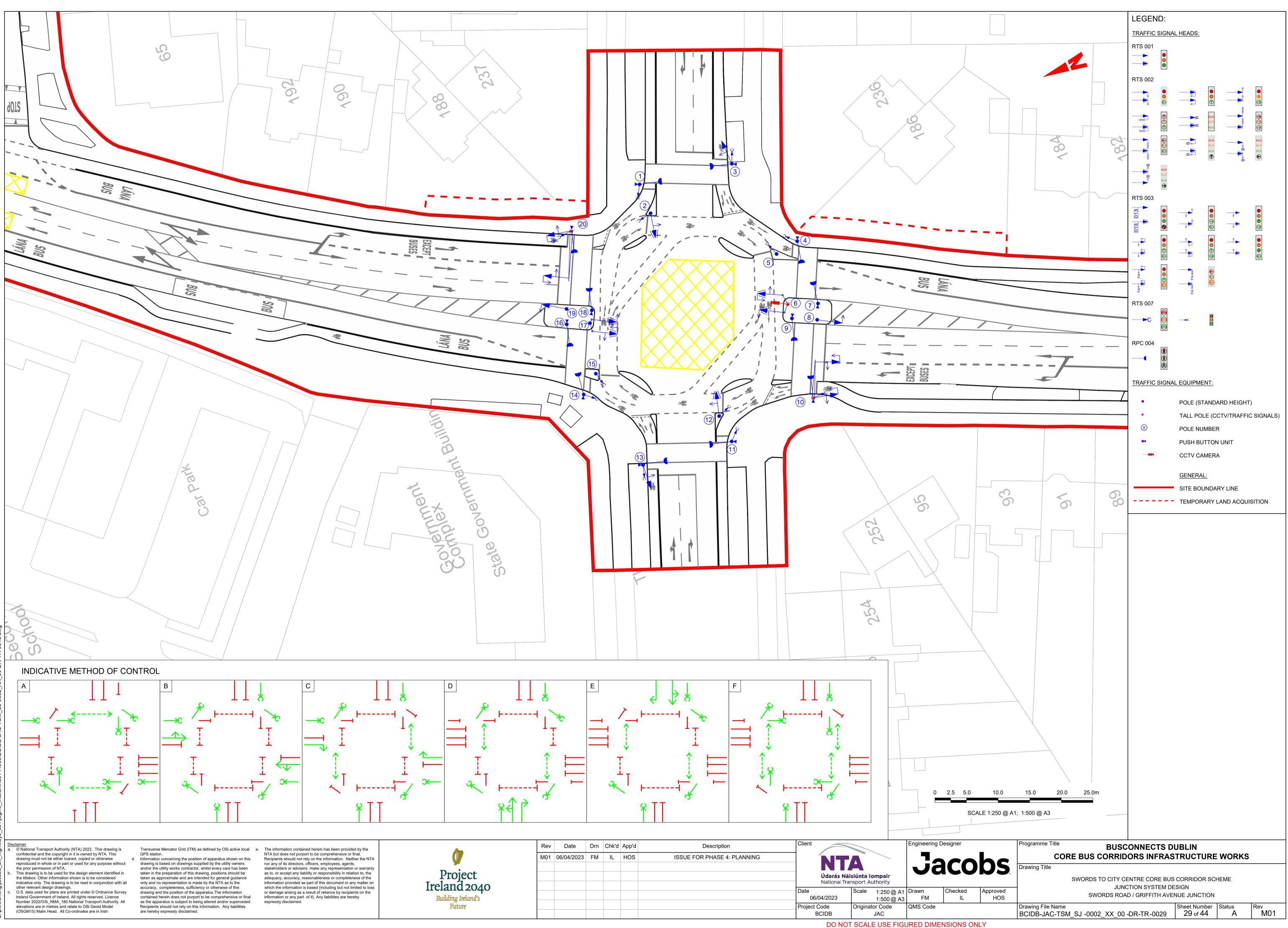


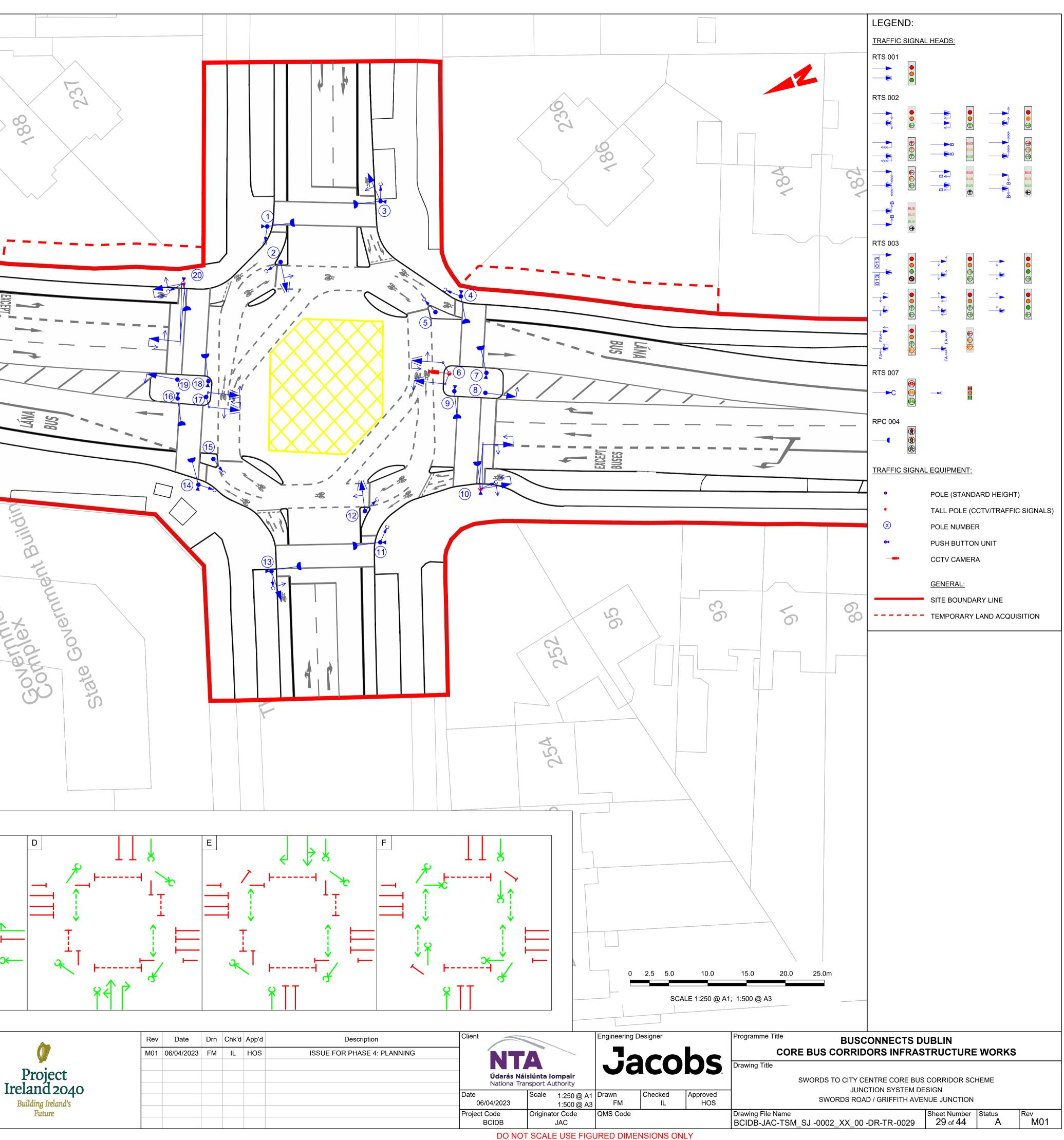
	Rev	Date	Drn	Chk'd	App'd	Description	Client			Engineering D	)esigner	
:t 040	M01	06/04/2023	FM	IL	HOS	ISSUE FOR PHASE 4: PLANNING		Náisiúnta Io		Ja	ICO	b
<b>040</b> 1d's							Date 06/04/2023	Scale	1:250 @ A1 1:500 @ A3	Drawn FM	Checked IL	Appro I
							Project Code BCIDB	Originato	or Code JAC	QMS Code		
							DON	NOT SCALE	E USE FIGU	JRED DIME	NSIONS ON	LY

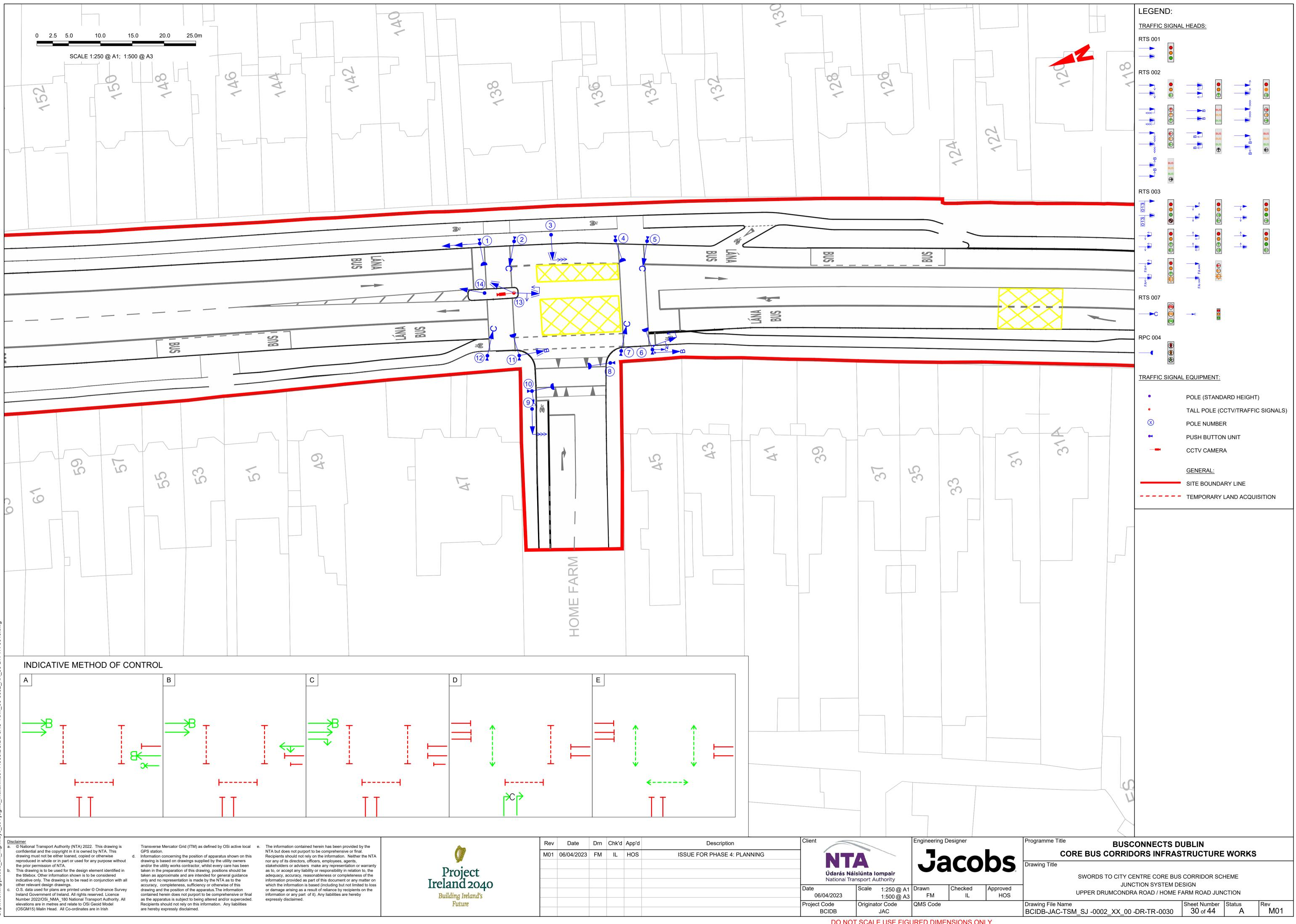
	LEGEND:			
	TRAFFIC SIGNA	L HEADS:		
	RTS 001			
SEVEN OAKS	RTS 002	、 □	*	
$\leq$				
A C			*	$\Theta$
0		BUS		
		BUS		$\Theta$
		BUS BUS	<b>—</b>	BUS
		BUS BUS		BUS
	¥ œ		B	$\bigcirc$
	BUS BUS			
	RTS 003			
	013			
			1	
			<b>↓</b>	
				$\bigcirc$
	RTS 007			
	<b>60</b>	A		
		— <b>→</b> C		
5				
	RPC 004			
	TRAFFIC SIGNA	<u>LEQUIPMENT:</u>		
	•	POLE (STAND		
	•	TALL POLE (C	CTV/TRAFFIC	SIGNALS)
	$\otimes$	POLE NUMBE	R	
	•	PUSH BUTTO	N UNIT	
		CCTV CAMER	A	
	1			
		GENERAL:		
		SITE BOUNDA		
		TEMPORARY		SITION
				SITION
	CONNECTS D	TEMPORARY		SITION
DUS		UBLIN		SITION
DUS		UBLIN		SITION
Drawing Title	ORS INFRAS			SITION
Approved BUS BUS CORE BUS CORRIN Drawing Title SWORDS TO CITY OF JUN SWORDS TO CITY OF SWORDS TO CITY	ENTRE CORE BUS			SITION
bos CORE BUS CORRIE Drawing Title SWORDS TO CITY O JUN	ORS INFRAS			SITION



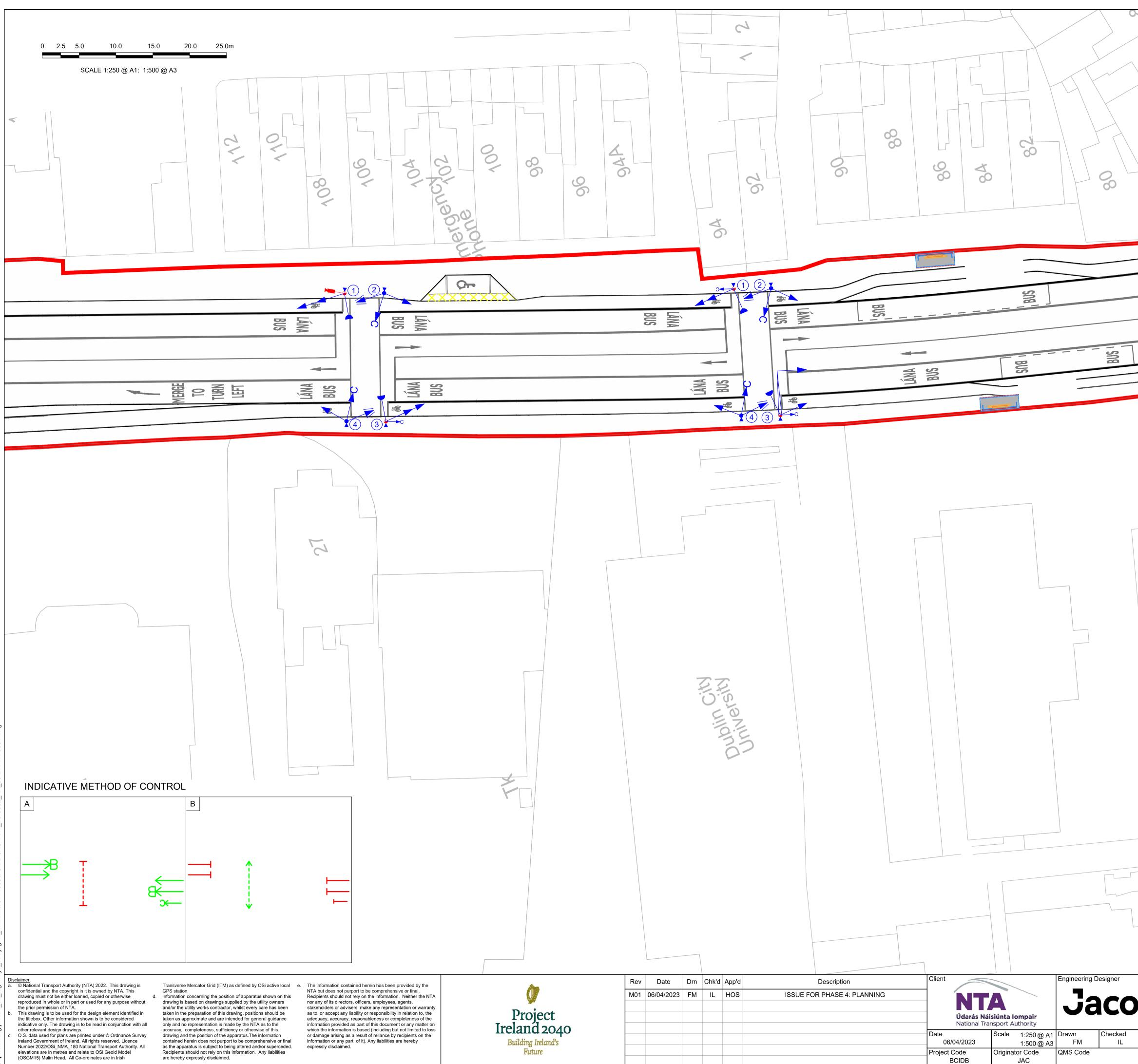
		LEGEND: TRAFFIC SIGNAL RTS 001	<u>- HEADS:</u>		
061		RTS 002			● ● ● ● ● ● ● ● ● ● ● ● ● ●
	EXCEPT	RTS 007	<b>→•</b> ℃		
		TRAFFIC SIGNAL	<u>- EQUIPMENT:</u> POLE (STAND TALL POLE (C POLE NUMBE PUSH BUTTOI CCTV CAMER	CTV/TRAFFI R N UNIT	
			<u>GENERAL:</u> SITE BOUNDA TEMPORARY		ISITION
	Programme Title BUSC	ONNECTS DI			
<b>bs</b>	Drawing Title SWORDS TO CITY CE	ORS INFRAS	CORRIDOR SC		
Approved HOS	SWORDS ROAD / GRII Drawing File Name BCIDB-JAC-TSM_SJ -0002_XX_00 -		DESTRIAN CRO Sheet Number 28 of 44	SSING Status A	Rev M01



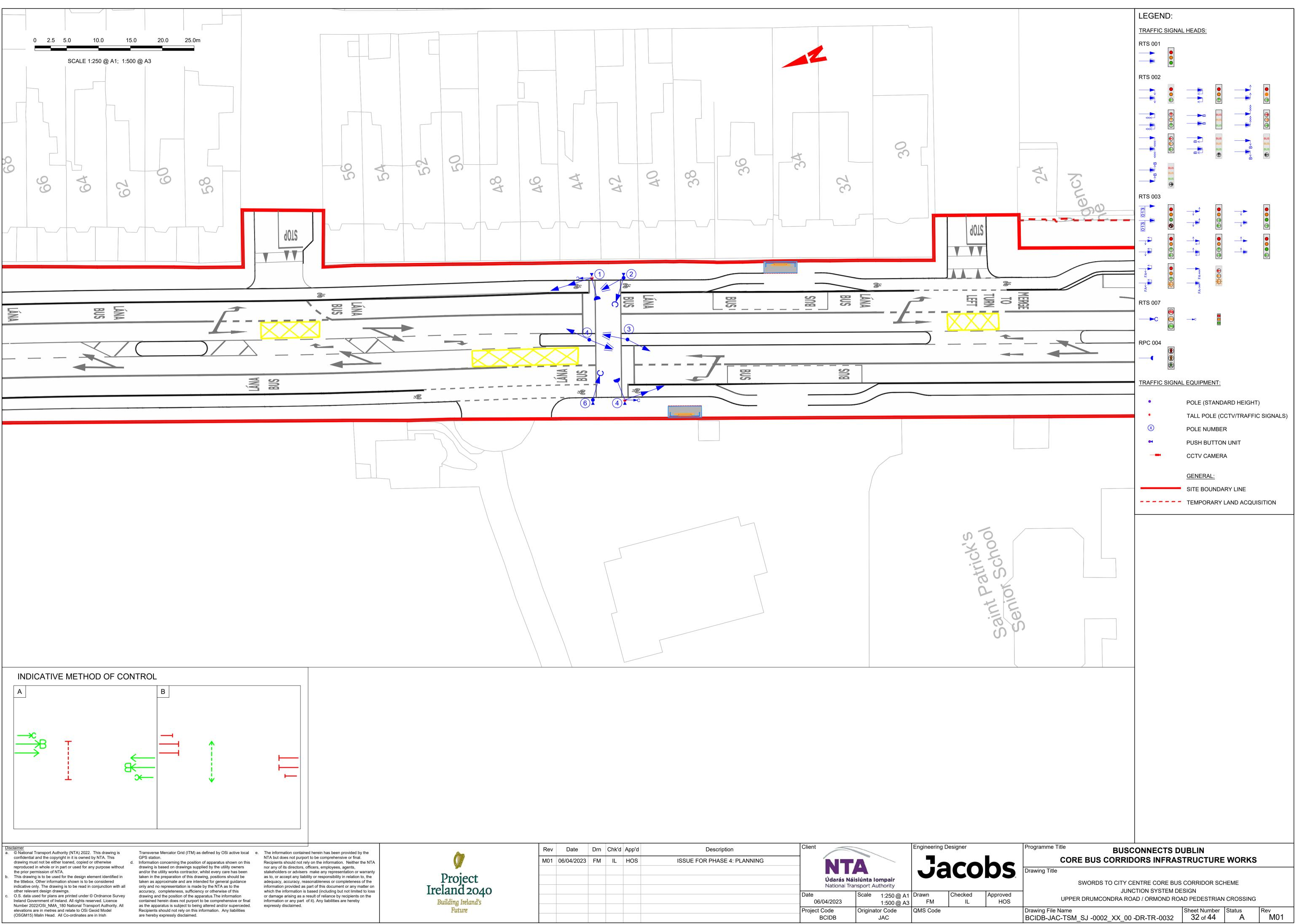




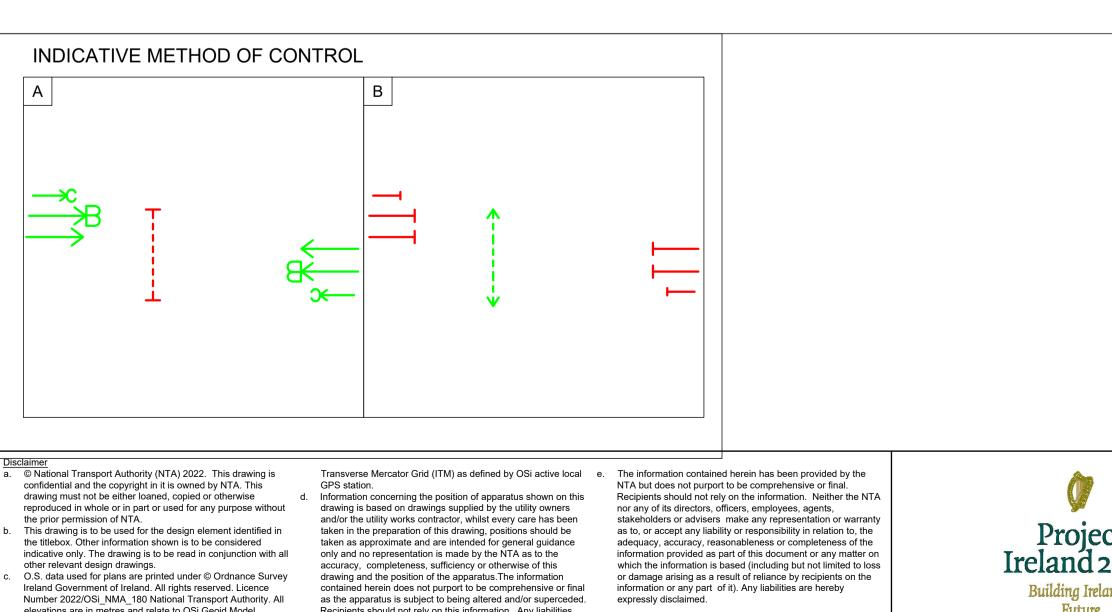
Rev	Date	Drn	Chk'd	Abb.a	Description	Ollerit				Ligineening D	oolgiloi			
M01	06/04/2023	FM	IL	HOS	ISSUE FOR PHASE 4: PLANNING		NT	Λ		٦_				
						Údarás Náisiúnta Iompair National Transport Authority				Jaco				
						Date 06/		Scale			Checked IL			
						1 1		Ŭ		QMS Code				
					- 11		M01         06/04/2023         FM         IL         HOS         ISSUE FOR PHASE 4: PLANNING           Image: Second state	M01       06/04/2023       FM       IL       HOS       ISSUE FOR PHASE 4: PLANNING         M01       06/04/2023       FM       IL       HOS       ISSUE FOR PHASE 4: PLANNING         M01       06/04/2023       FM       IL       HOS       ISSUE FOR PHASE 4: PLANNING         M01       IL       IL       HOS       ISSUE FOR PHASE 4: PLANNING       ISSUE FOR PHASE 4: PLANNING         M01       IL       IL       HOS       ISSUE FOR PHASE 4: PLANNING       ISSUE FOR PHASE 4: PLANNING         M01       IL       IL       HOS       ISSUE FOR PHASE 4: PLANNING       ISSUE FOR PHASE 4: PLANNING         M01       IL       IL       HOS       ISSUE FOR PHASE 4: PLANNING       ISSUE FOR PHASE 4: PLANNING	M01       06/04/2023       FM       IL       HOS       ISSUE FOR PHASE 4: PLANNING         M01       06/04/2023       FM       IL       HOS       ISSUE FOR PHASE 4: PLANNING         Varias       Maisiúnta lo       National Transport Au         Date       O6/04/2023       Scale         06/04/2023       Project Code       Originato	M01       06/04/2023       FM       IL       HOS       ISSUE FOR PHASE 4: PLANNING         M01       06/04/2023       FM       IL       HOS       ISSUE FOR PHASE 4: PLANNING         M01       M01       M01       M03       M04       M05       M05         M01       M04       M05       M05       ISSUE FOR PHASE 4: PLANNING       ISSUE FOR PHASE 4: PLANNING         M01       M04       M05       M05       M06       M06       M06         M01       M05       M05       M06       M06       M06       M06         M01       M06       M06       M06       M06       M06       M06       M06         M01       M01       M01       M01       M01       M01       M01       M01       M01         M01       M01       M01       M01       M01       M01       M01       M01       M01         M01       M01       M01       M01       M01       M01       M01       M01       M01       M01         M01       M01       M01       M01       M01       M01       M01       M01       M01       M01       M01       M01       M01       M01       M01       M01	M01       06/04/2023       FM       IL       HOS       ISSUE FOR PHASE 4: PLANNING         M01       06/04/2023       FM       IL       HOS       ISSUE FOR PHASE 4: PLANNING       Issue for phase 4: PLANNING			



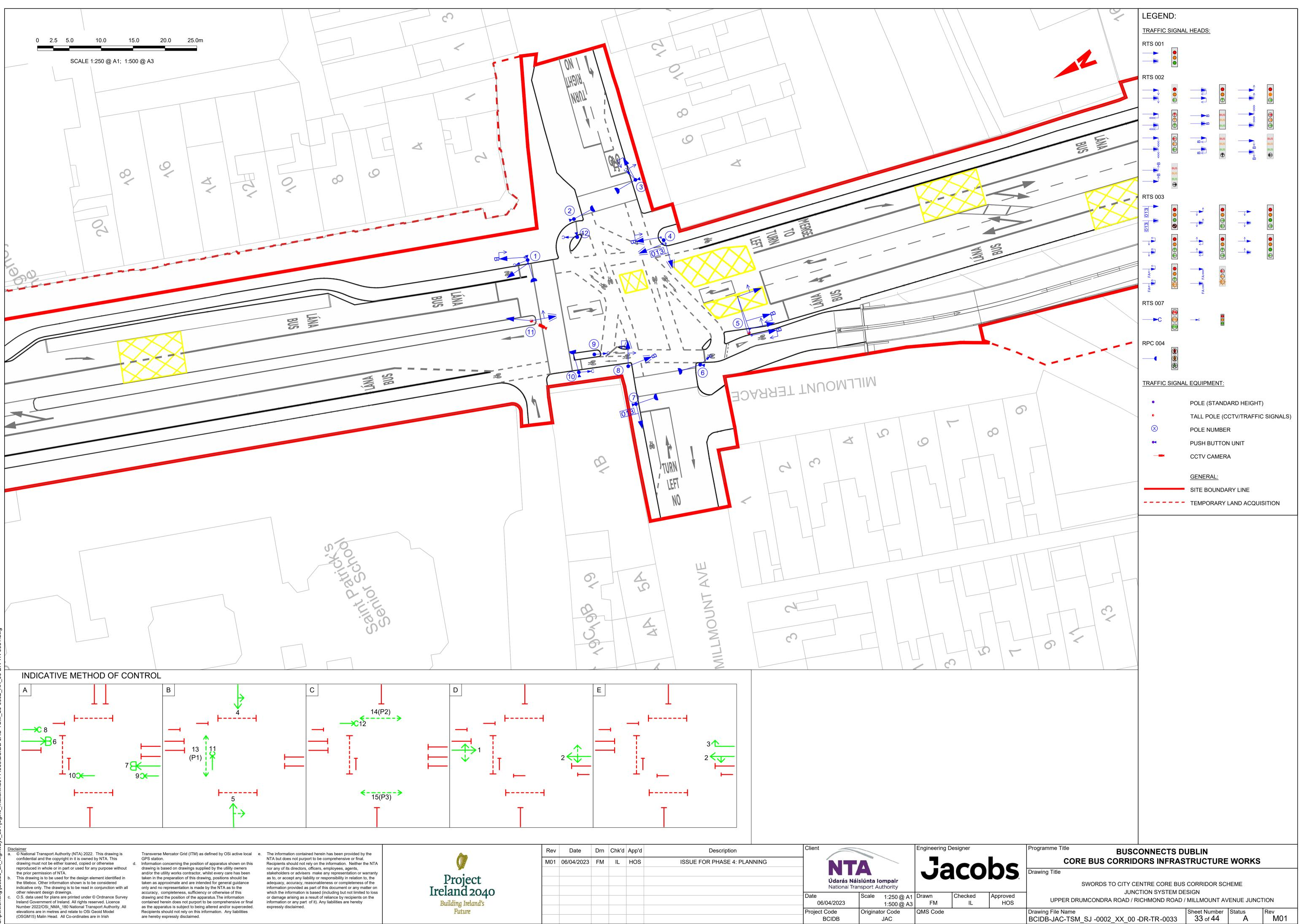
		LEGEND:			
		TRAFFIC SIGNA	L HEADS:		
0		RTS 001			
		RTS 002			
					•
			BUS		
\ \					BUS
			BUS BUS BUS BUS	B≪∎ S	BUS BUS
				_	
		RTS 003			
	ġ:			<b></b> ↓►	
	BUS	013			•
	5				• • •
		FA← IIIIIIIIIIIIIIIIIIIIIIIIIIIIIIIIIIII	FA C		
		RTS 007			
			►C		
		RPC 004			
		TRAFFIC SIGNA	L EQUIPMENT:		
		•	POLE (STAND	ARD HEIGHT	·)
		•	TALL POLE (C		C SIGNALS)
		•	POLE NUMBE		
			CCTV CAMER	A	
			<u>GENERAL:</u>		
			SITE BOUNDA		SITION
	Programme Title				
ha	CORE BUS CORRID	ONNECTS D ORS INFRAS		WORKS	
bs	Drawing Title SWORDS TO CITY CE			HEME	
Approved HOS		TION SYSTEM DE	ESIGN		
1 100	Drawing File Name BCIDB-JAC-TSM_SJ -0002_XX_00 ·	-DR-TR-0031	Sheet Number 31 of 44	Status A	Rev M01



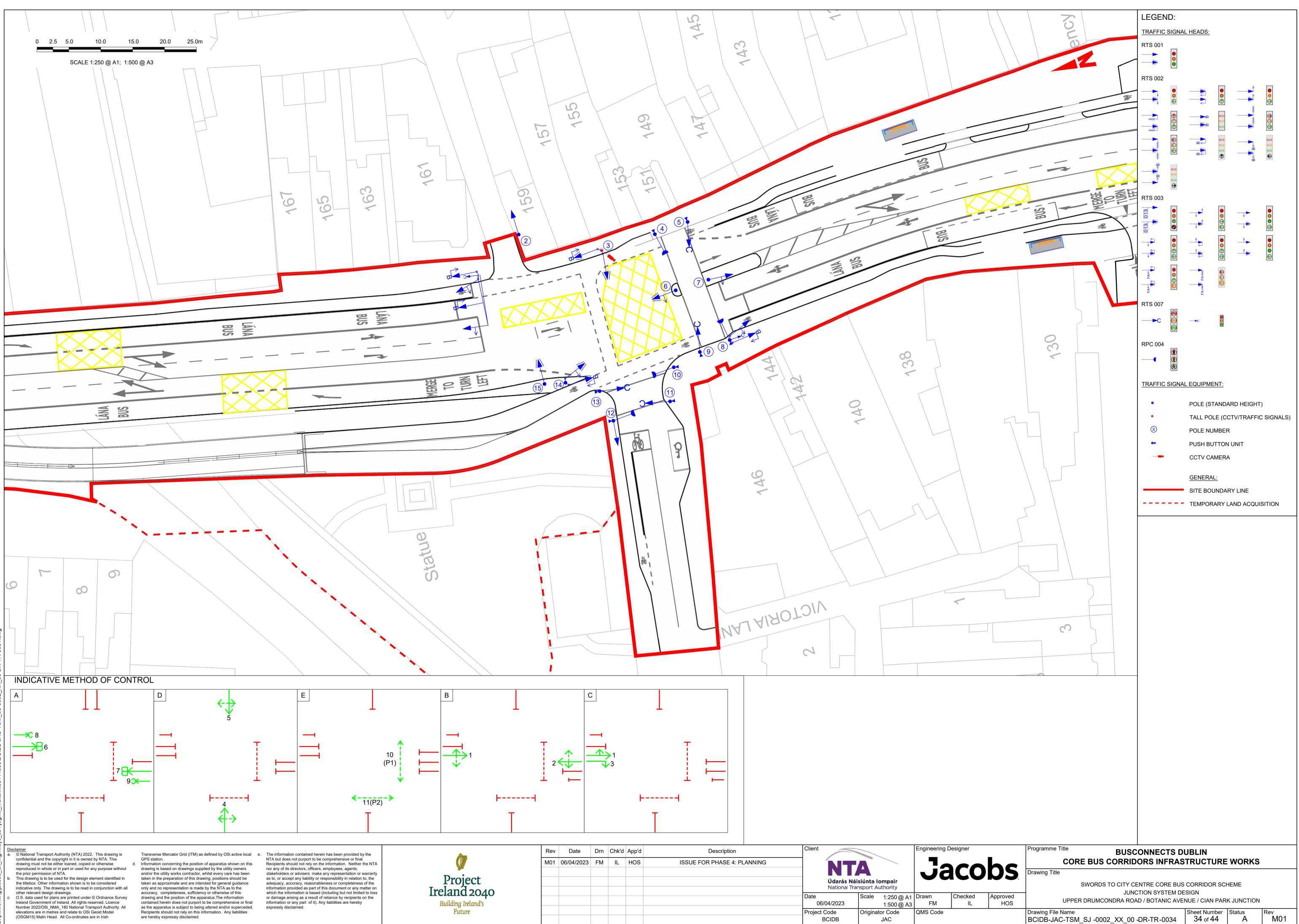




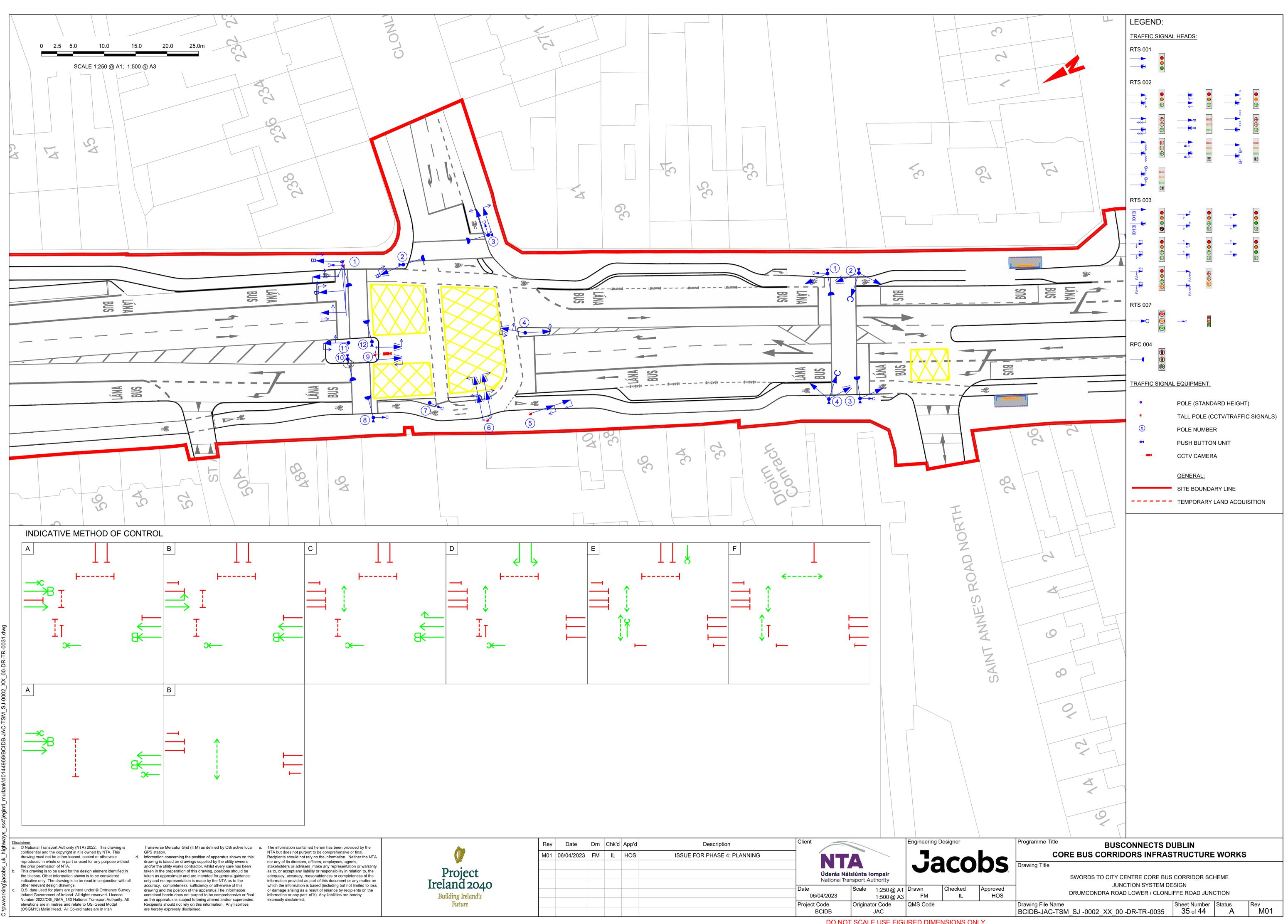
	Rev	Date	Drn	Chk'd	App'd	Description	Client			Engineering Designer					
	M01	06/04/2023	FM	IL	HOS	ISSUE FOR PHASE 4: PLANNING	<b>NTA</b>				Jaco				
et de							-	<b>Údarás Náisiúnta Iompair</b> National Transport Authority			VU				
040 nd's							Date 06/	04/2023	Scale	1:250 @ A1 1:500 @ A3		Checked IL			
							Project ( E	Code SCIDB	Originat	tor Code JAC	QMS Code	·			

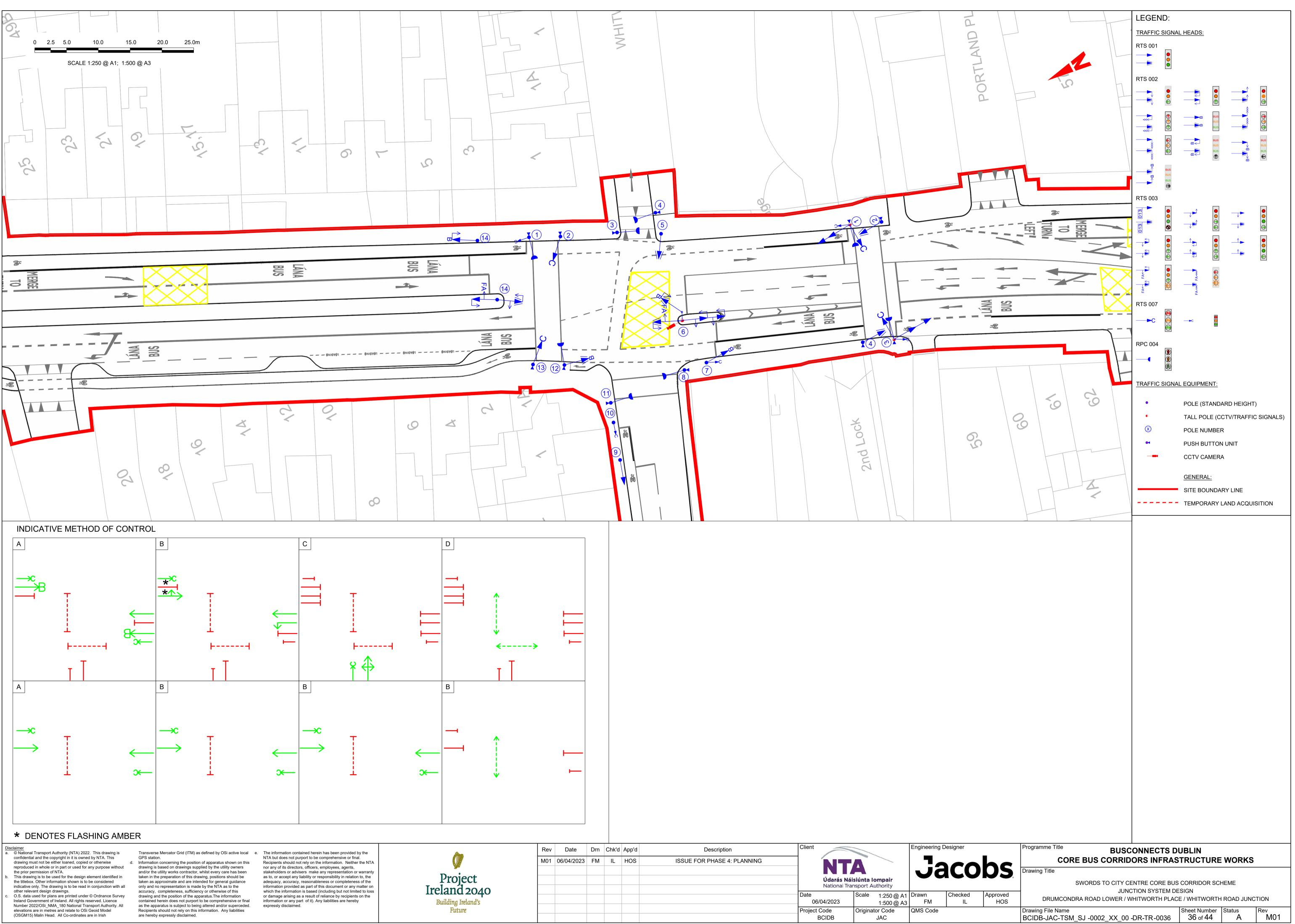


	<b>Údarás Nái</b> s National Trar	siúnta lo		VU		
	Date	Scale	1.200 @ //1		Checked	Ар
	06/04/2023	Oni si sa tu	1:500 @ A3		IL	
	Project Code BCIDB	Originato	JAC	QMS Code		
	DO NOT	SCALE	E USE FIGL	JRED DIMEN	ISIONS ON	LY



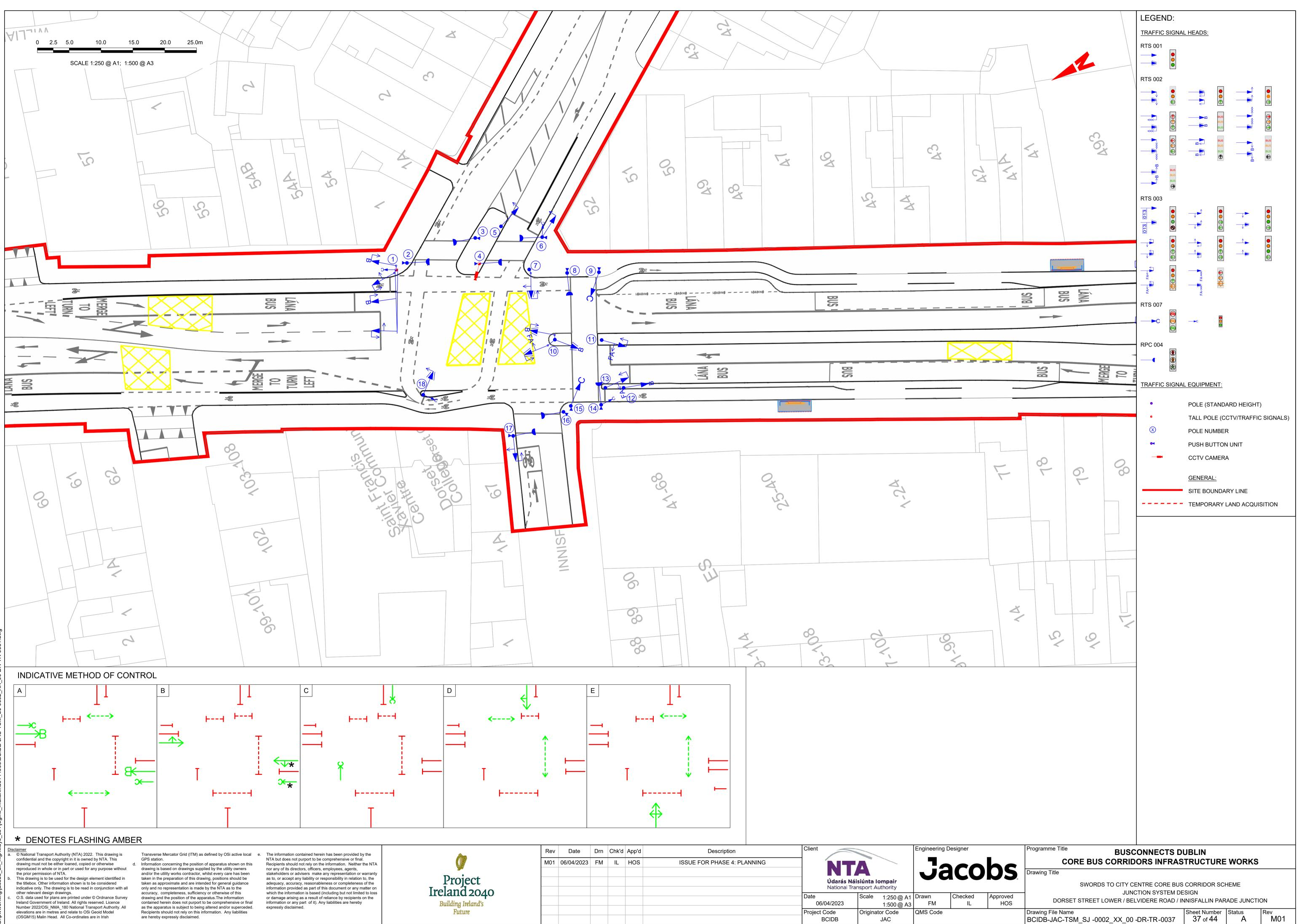
DO NOT SCALE USE FIGURED DIMENSIONS ONLY

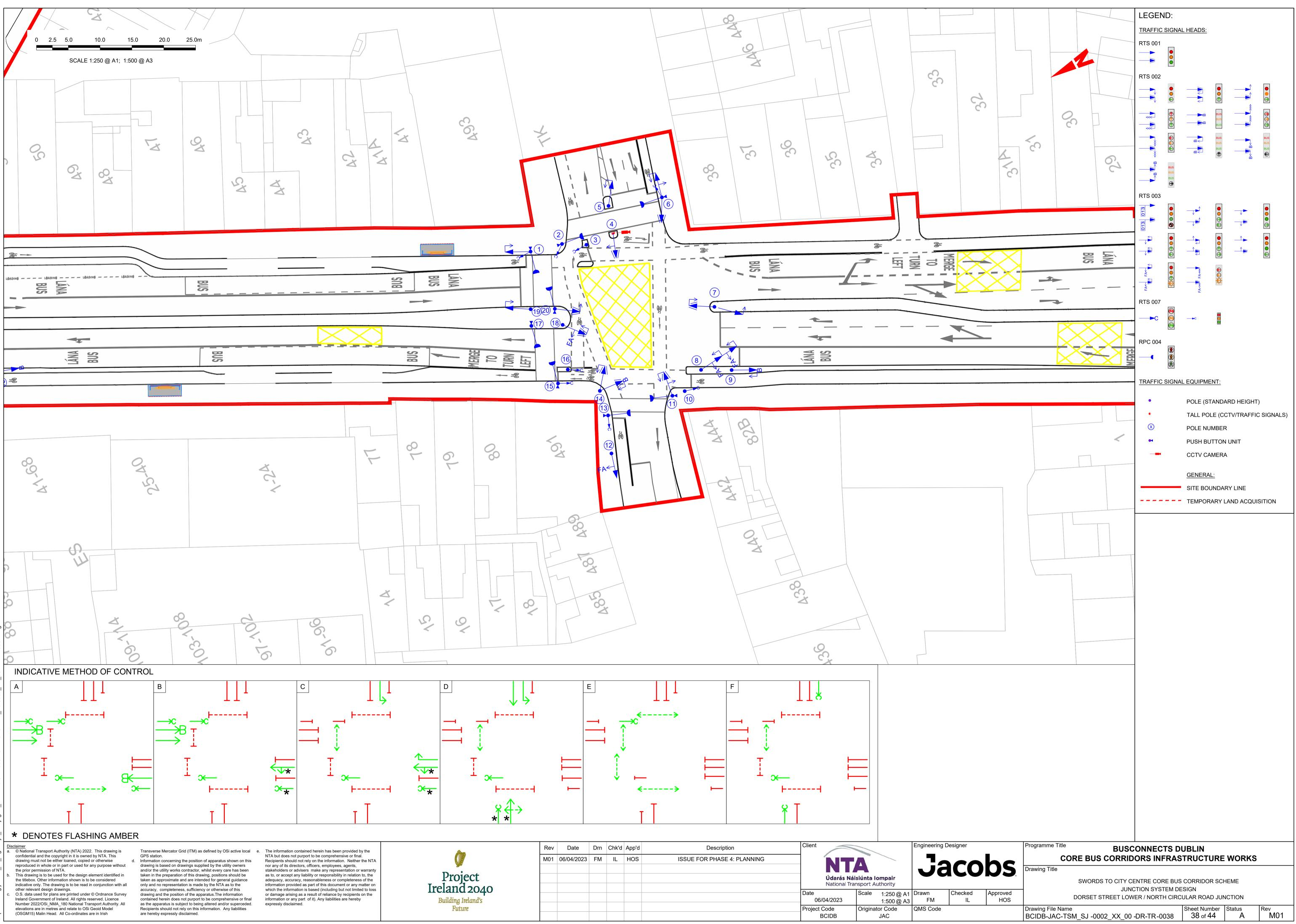


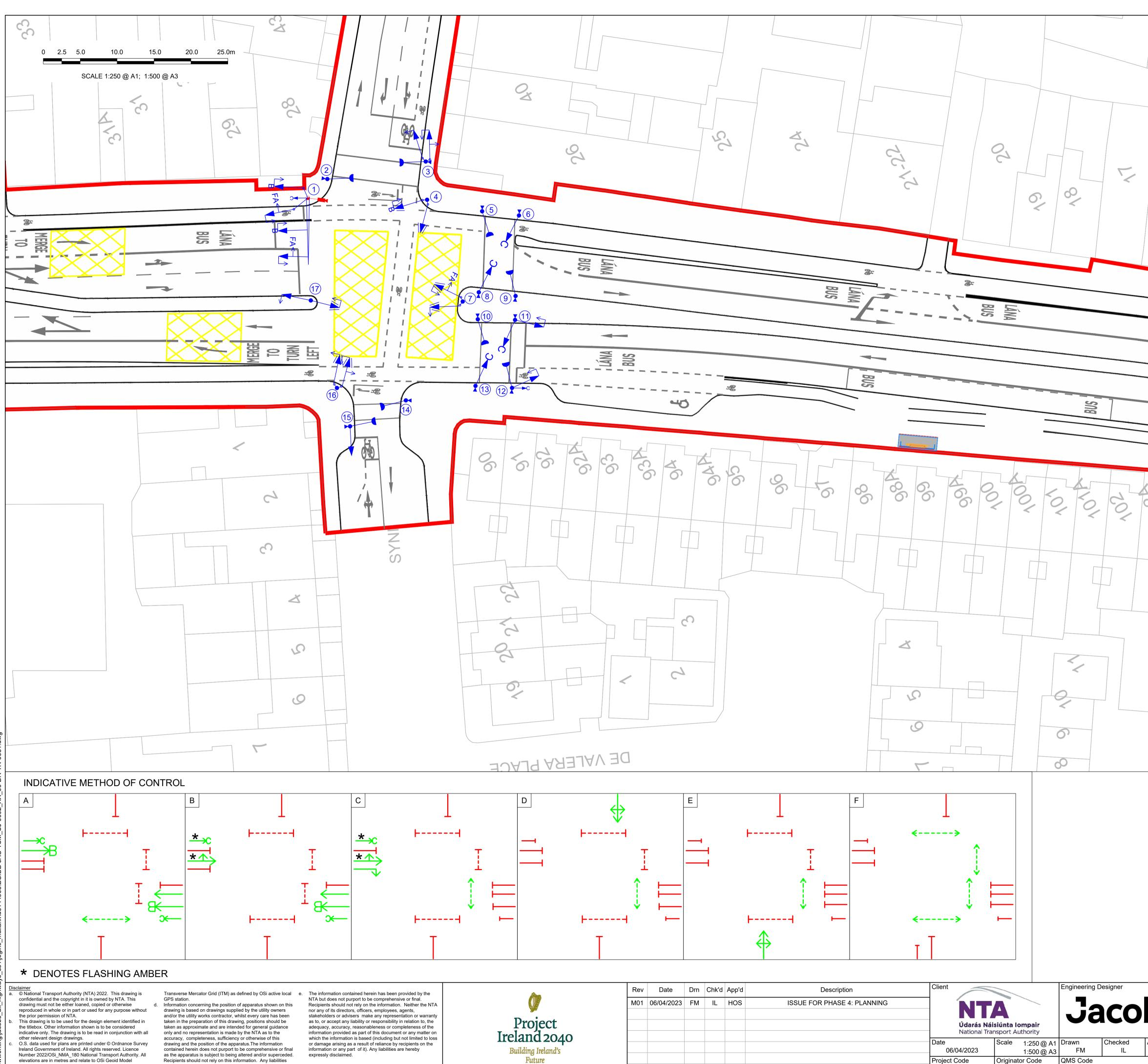




	Rev	Date	Drn	Chk'd	App'd	Description	Client				Engineering D	esigner
	M01	06/04/2023	FM	IL	HOS	ISSUE FOR PHASE 4: PLANNING						
ct								darás Náis lational Tran			Ja	
2040 md's							Date 06/04		Scale	1:250 @ A1 1:500 @ A3		Checked IL
							Project Co BCI		•	or Code JAC	QMS Code	







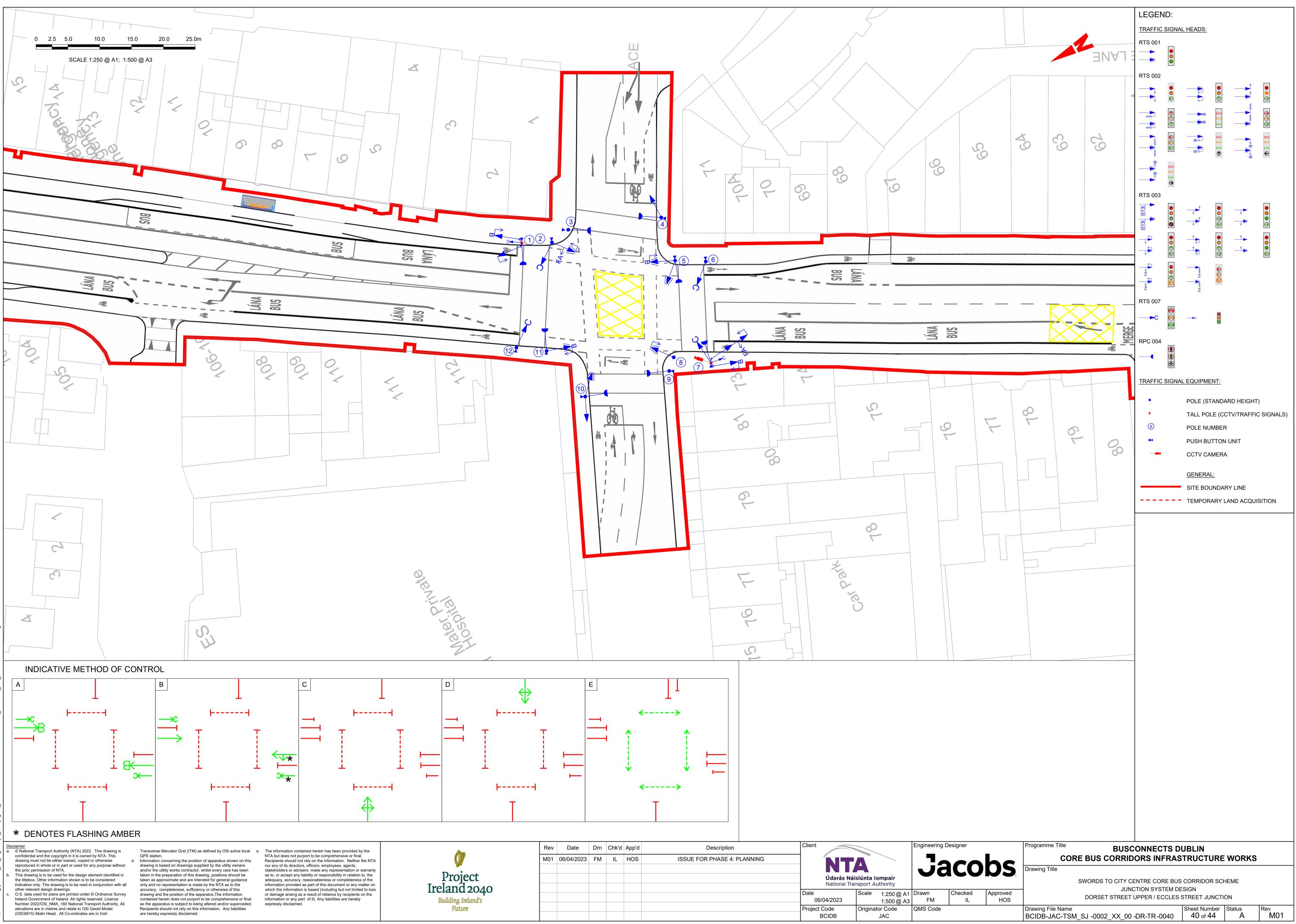
(OSGM15) Malin Head. All Co-ordinates are in Irish

are hereby expressly disclaimed.

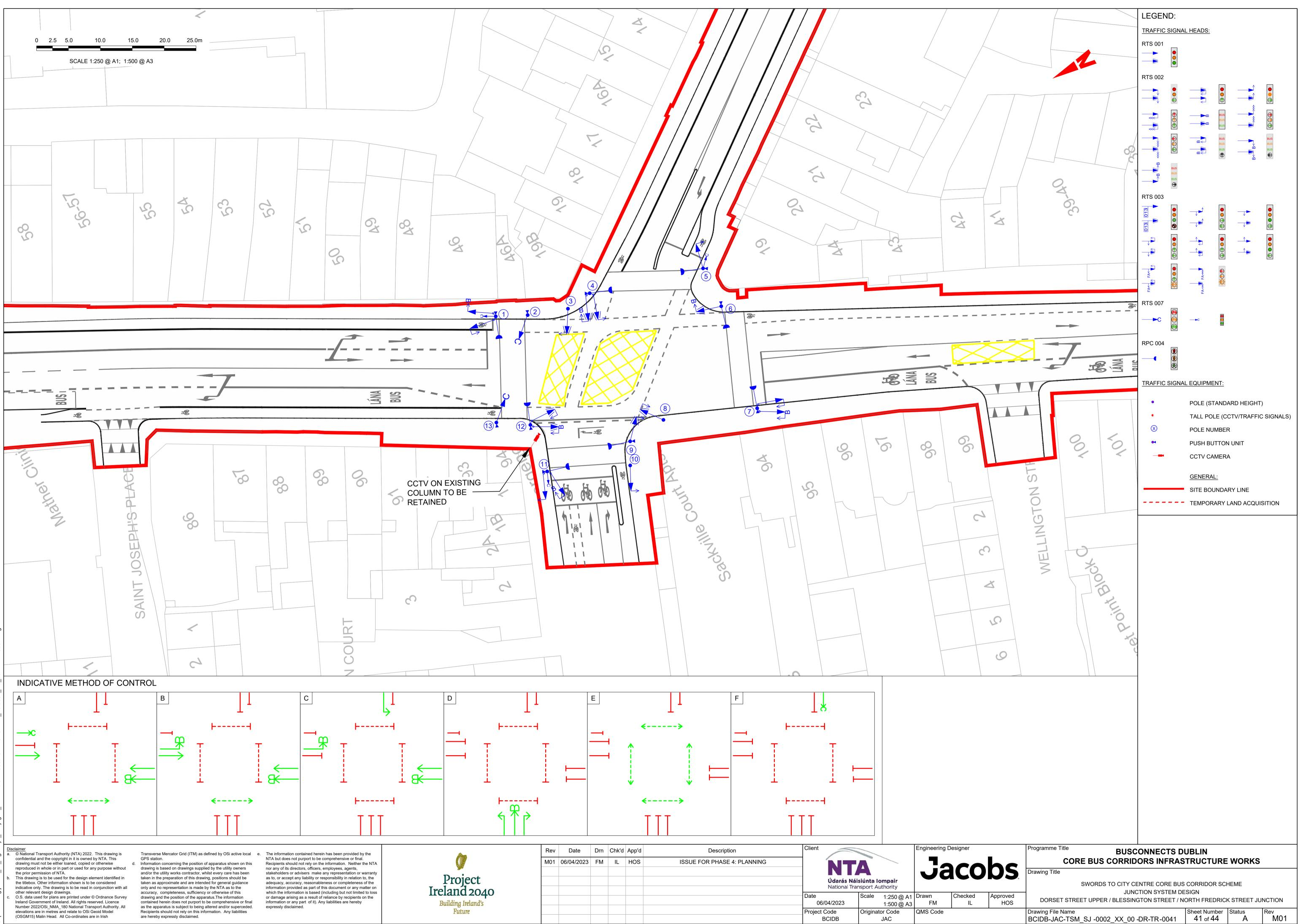
JAC

BCIDB

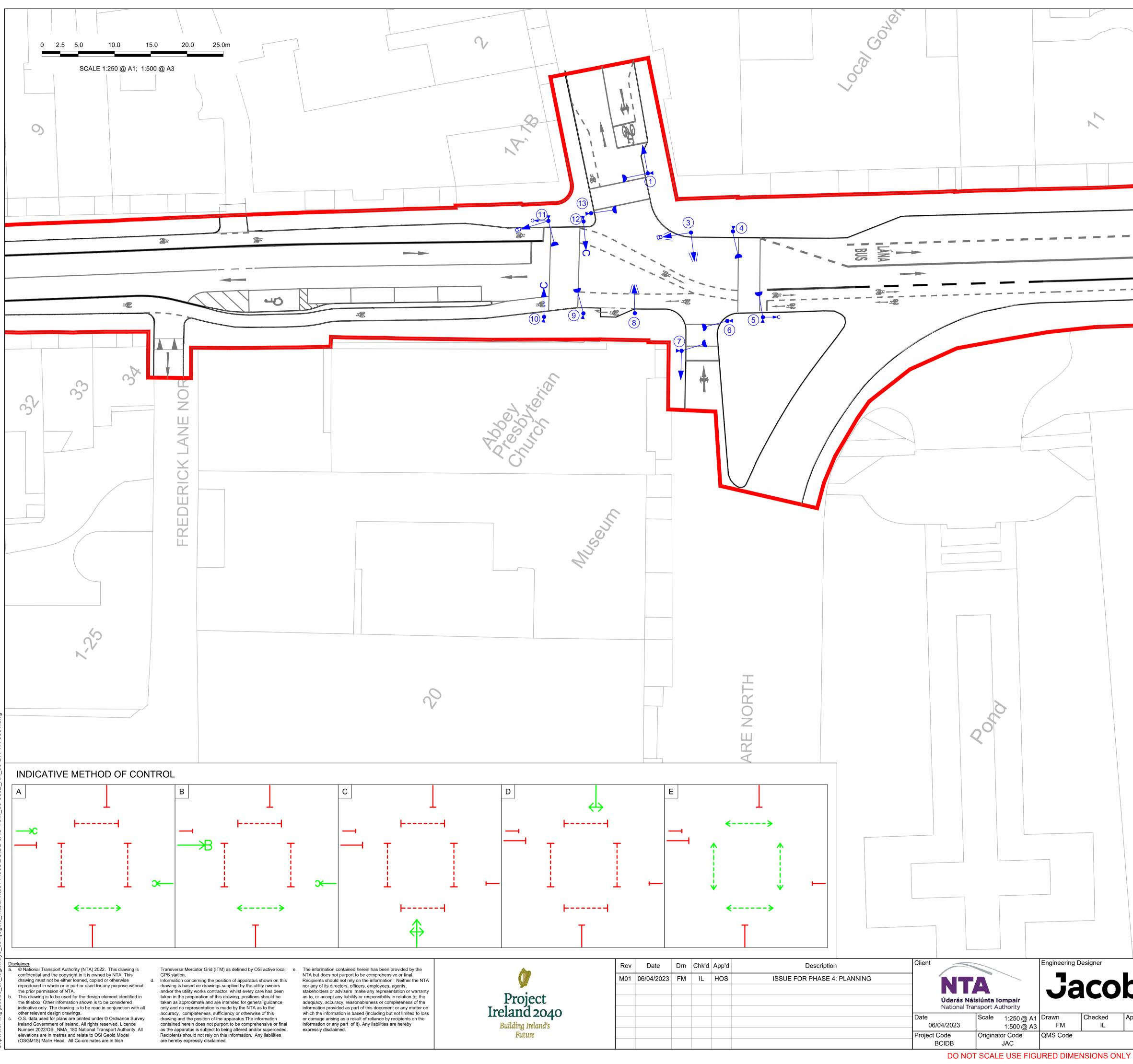
	LEGEND:         TRAFFIC SIGNAL HEADS:         RTS 001 $\bullet$
	$ \begin{array}{c} \\ \end{array} \\ \end{array} \\ \end{array} \\ \end{array} \\ \end{array} \\ \begin{array}{c} \\ \end{array} \\ \end{array} \\ \end{array} \\ \end{array} \\ \end{array} \\ \begin{array}{c} \\ \\ \end{array} \\ \end{array} \\ \end{array} \\ \end{array} \\ \begin{array}{c} \\ \\ \end{array} \\ \end{array} \\ \end{array} \\ \begin{array}{c} \\ \\ \end{array} \\ \end{array} \\ \end{array} \\ \begin{array}{c} \\ \\ \\ \end{array} \\ \end{array} \\ \end{array} \\ \begin{array}{c} \\ \\ \\ \end{array} \\ \end{array} \\ \end{array} \\ \begin{array}{c} \\ \\ \\ \end{array} \\ \end{array} \\ \begin{array}{c} \\ \\ \\ \\ \end{array} \\ \end{array} \\ \begin{array}{c} \\ \\ \\ \\ \\ \end{array} \\ \end{array} \\ \begin{array}{c} \\ \\ \\ \\ \\ \end{array} \\ \end{array} \\ \begin{array}{c} \\ \\ \\ \\ \\ \\ \end{array} \\ \end{array} \\ \begin{array}{c} \\ \\ \\ \\ \\ \\ \\ \end{array} \\ \end{array} \\ \begin{array}{c} \\ \\ \\ \\ \\ \\ \\ \\ \\ \\ \end{array} \\ \end{array} \\ \begin{array}{c} \\ \\ \\ \\ \\ \\ \\ \\ \\ \\ \\ \\ \\ \\ \\ \\ \\ \\ \\$
	TRAFFIC SIGNAL EQUIPMENT:         •       POLE (STANDARD HEIGHT)         •       TALL POLE (CCTV/TRAFFIC SIGNALS)         ③       POLE NUMBER         •       PUSH BUTTON UNIT         •       CCTV CAMERA <u>GENERAL:</u> SITE BOUNDARY LINE         •       TEMPORARY LAND ACQUISITION
Drawing Title	USCONNECTS DUBLIN RIDORS INFRASTRUCTURE WORKS TY CENTRE CORE BUS CORRIDOR SCHEME JUNCTION SYSTEM DESIGN REET LOWER / SYNOTT PLACE JUNCTION REET LOWER / SYNOTT PLACE JUNCTION



	M01	06/04/2023	FM	IL	HOS	ISSUE FOR PHASE 4: PLANNING	Údarás Nái National Trar	Jaco		
0							Date 06/04/2023	Scale 1:250 @ A1 1:500 @ A3	Drawn FM QMS Code	Checked IL



DO NOT SCALE USE FIGURED DIMENSIONS ONLY



		LEGEND:			
		TRAFFIC SIGNA	<u>HEADS:</u>		
		RTS 001			
		RTS 002		<b>_</b> _	
	.0				
			BUS BUS BUS		
			BUS BUS	— <b>—</b>	BUS BUS
		¥	BUS 👚	B≪∎	BUS
		BUS BUS BUS			
		RTS 003			
				<b>_</b> ►	
BUS		013			
<b>3</b>					
					•
		RTS 007	FA		
		<b>6</b> 9	►C		
		►C 68 69	-		
		RPC 004			
		( <b>®</b> &			
		TRAFFIC SIGNA	_ EQUIPMENT:		
		•	POLE (STAND	ARD HEIGHT	)
		•	TALL POLE (C		SIGNALS)
		⊗	POLE NUMBE		
			CCTV CAMER		
			<u>GENERAL:</u>		
			SITE BOUNDA	RY LINE	
			TEMPORARY	LAND ACQUI	SITION
	Cateant				
	Q.O				
	C?				
	Programme Title				
	CORE BUS CORRID	ONNECTS DI ORS INFRAS		WORKS	
bs	Drawing Title				
Approved	SWORDS TO CITY CE JUNC NORTH FREDRICK STRE	TION SYSTEM DE	SIGN		
HOS	Drawing File Name BCIDB-JAC-TSM_SJ -0002_XX_00		Sheet Number 42 of 44	Status A	Rev M01
		רוז-1וז-004∠	TL UI TT		

