Swords to City
Centre Core
Bus Corridor Scheme

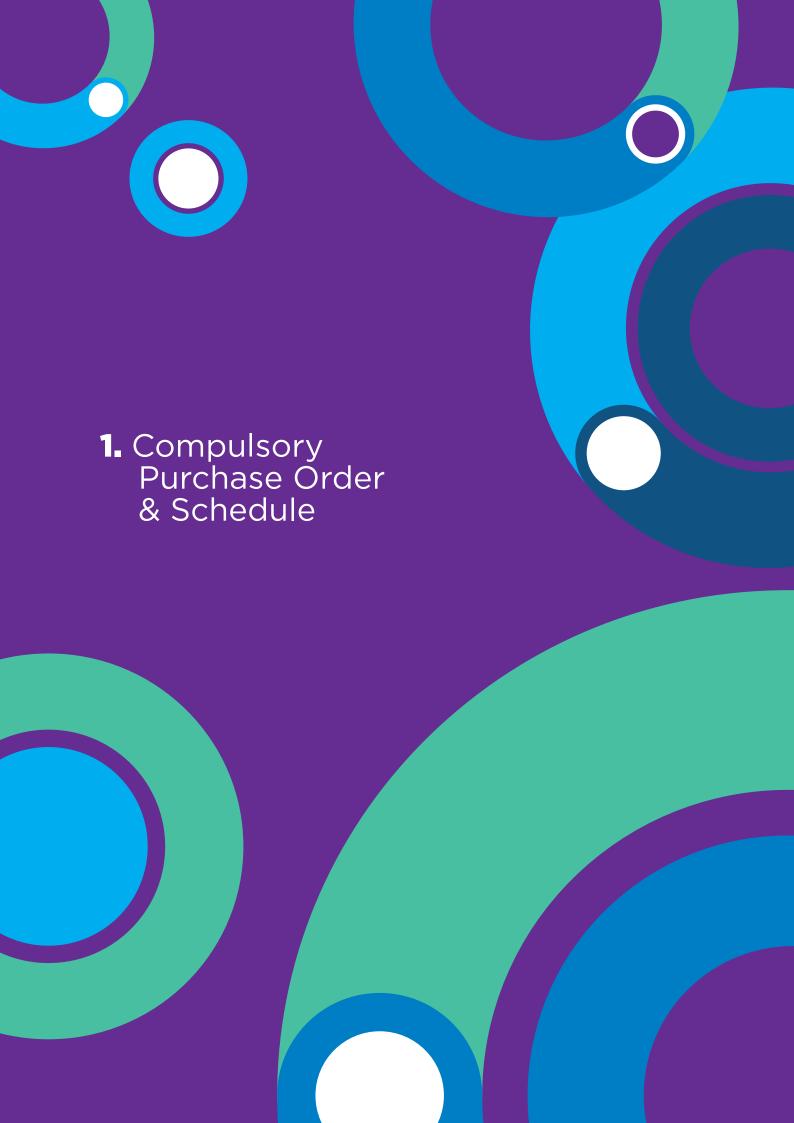
Compulsory Purchase Order

BUS CONNECTS

SUSTAINABLE TRANSPORT FOR A BETTER CITY.

## CONTENTS

	COMPULSORY PURCHASE	
1.	ORDER & SCHEDULE	
	COMPULSORY PURCHASE ORDER	
	SCHEDULE PART I	Lands Being Permanently Acquired
	SCHEDULE PART II	Lands Being Temporarily Acquired
	SCHEDULE PART III (SECTION A)	Description of public rights of way to be extinguished
	SCHEDULE PART III (SECTION B)	Description of public rights of way to be restricted or otherwise interfered with
	SCHEDULE PART IV (SECTION A)	Description of private rights to be acquired
	SCHEDULE PART IV (SECTION B)	Description of private rights to be restricted or otherwise interfered with
	SCHEDULE PART IV (SECTION C)	Description of private rights to be temporarily restricted or otherwise interfered with
2.	OFFICIAL SEAL	







### Swords to City Centre Core Bus Corridor Scheme Compulsory Purchase Order 2023

National Transport Authority
Dún Scéine
Harcourt Lane
Dublin 2
D02 WT20

Tel: 01-879 8300 Fax: 01-879 8333



National Transport Authority Údarás Náisúnta Iompair www.nationaltransport.ie

# Compulsory Acquisition of Land Swords to City Centre Core Bus Corridor Scheme Compulsory Purchase Order 2023

FORM OF COMPULSORY PURCHASE ORDER UNDER SECTION 76 OF AND THE THIRD SCHEDULE TO THE HOUSING ACT 1966 AS EXTENDED BY SECTION 10 OF THE LOCAL GOVERNMENT (NO. 2) ACT 1960 AND AMENDED BY THE PLANNING AND DEVELOPMENT ACT 2000 (AS AMENDED)

LOCAL GOVERNMENT (NO. 2) ACT, 1960 AND SECTION 213 OF THE PLANNING AND DEVELOPMENT ACT, 2000 (AS AMENDED), SECTION 184 OF THE LOCAL GOVERNMENT ACT 2001 AND SECTION 44 OF THE DUBLIN TRANSPORT AUTHORITY ACT 2008 (AS AMENDED).

WHEREAS in pursuance of Section 10 of the Local Government (No. 2) Act, 1960 as substituted by Section 86 of the Housing Act, 1966 as amended by Section 6 and the Second Schedule of the Roads Act, 1993, and Section 76 of the Housing Act 1966 and the Third Schedule thereto, and the Planning and Development Act, 2000 (as amended) and under Section 213 of the Planning and Development Act, 2000 (as amended), and Section 184 of the Local Government Act 2001 and Section 44 of the Dublin Transport Authority Act 2008 (as amended), the National Transport Authority (hereinafter referred to as the "NTA") have decided to effect the acquisition of the land to which this Order relates under the Housing Act, 1966 (as amended) and under the Planning and Development Act 2000 (as amended):

#### NOW THEREFORE it is hereby ordered that:

- 1. Subject to the provisions of this Order, the NTA are hereby authorised:
  - a. to acquire compulsorily for the purpose of the construction of the Swords to City Centre Core Bus Corridor Scheme which has an overall length of approximately 12km, and will commence south of Swords at Pinnock Hill Junction and travel in a southerly direction along the R132 Swords Road past Airside Retail Park,

Dublin Airport and Santry Park. The route will continue on the R132 past Santry Demesne, where the Swords Road joins the R104 at Coolock Lane. The route will continue on the R132 in a southerly direction through Santry village. It will continue along the Swords Road past Whitehall to Griffith Avenue. The route will follow Drumcondra Road Upper past the DCU St Patrick's Campus to the river Tolka. It will continue through Drumcondra, on Drumcondra Road Lower to Binns Bridge on the Royal Canal. From there it will continue on Dorset Street Lower as far as Eccles Street, from where it will continue on Dorset Street Upper to North Frederick Street and Parnell Square, all in the County of Dublin and within the Fingal County Council (FCC) and Dublin City Council (DCC) administrative areas, for the purposes of facilitating public transport, and together with all ancillary and consequential works associated therewith, the lands described in Part I and Part II of the Schedule hereto which land is shown grey on the maps, Drawing Nos. 0002-DM-0001, 0002-DM-0002, 0002-DM-0003, 0002-DM-0004, 0002-DM-0005, 0002-DM-0006, 0002-DM-0007, 0002-DM-0008, 0002-DM-0009, 0002-DM-0010, 0002-DM-0011, 0002-DM-0012, 0002-DM-0013, 0002-DM-0014, 0002-DM-0015, 0002-DM-0016, 0002-DM-0017, 0002-DM-0018, 0002-DM-0019, 0002-DM-0020, 0002-DM-0021, 0002-DM-0022, 0002-DM-0023, 0002-DM-0024, 0002-DM-0025, 0002-DM-0026, 0002-DM-0027, 0002-DM-0028 and 0002-DM-0029, and marked "Swords to City Centre Core Bus Corridor Scheme, Compulsory Purchase Order 2023", and sealed with the seal of the NTA and deposited at the offices of the NTA (hereinafter referred to as "the deposited maps"),

- b. to extinguish the public rights of way described in Part III (Section A) of the Schedule hereto by order made after the acquisition of the land, where the said public rights of way are over the land so acquired or any part thereof, or over land adjacent to or associated with the land so acquired or any part thereof,
- c. to restrict or otherwise interfere with the public rights of way described in Part III (Section B) of the Schedule hereto,
- d. to acquire the private rights described in Part IV (Section A) of the Schedule hereto,
- e. to restrict or otherwise interfere with the private rights described in Part IV (Section B) of the Schedule hereto,
- f. to temporarily restrict or otherwise interfere with the private rights described in Part IV (Section C) of the Schedule hereto.
- 2. The land described in Part I of the Schedule hereto and coloured grey on the said deposited maps is land being permanently acquired other than land consisting of a house or houses unfit for human habitation and not capable of being rendered fit for human habitation at reasonable expense.
- 3. The land described in Part II of the Schedule hereto and coloured grey on the said deposited maps is land being temporarily acquired other than land consisting of a house or houses unfit for human habitation and not capable of being rendered fit for human habitation at reasonable expense.

- 4. Subject to any necessary adaptation, the provisions of:
  - a. the Land Clauses Acts, (except Sections 127 to 132 of the Land Clauses Consolidation Act, 1845, and Article 20 of the Second Schedule to the Housing of the Working Classes Act, 1890), and
  - b. the Acquisition of Land (Assessment of Compensation) Act, 1919, as amended by the Acquisition of Land (Reference Committee) Act, 1925, the Property Values (Arbitrations and Appeals) Act, 1960, and the Local Government (Planning and Development) Acts, 1963 as applied by Section 265(3) of the Planning and Development Act, 2000 and as amended by Section 48 of the Planning and Development (Strategic Infrastructure) Act 2006.

as modified by the Third Schedule to the Housing Act, 1966, are hereby incorporated in this Order and the provisions of those Acts shall apply accordingly.

 The Order may be cited as the:
 "Swords to City Centre Core Bus Corridor Scheme, Compulsory Purchase Order 2023"

#### **SCHEDULE**

#### Part I

#### Lands Being Permanently Acquired

Land other than land consisting of a house or houses unfit for human habitation and not capable of being rendered fit for human habitation at reasonable expense.

#### Part II

#### Lands Being Temporarily Acquired

Land other than land consisting of a house or houses unfit for human habitation and not capable of being rendered fit for human habitation at reasonable expense.

#### Part III (Section A)

Description of public rights of way to be extinguished.

#### Part III (Section B)

Description of public rights of way to be restricted or otherwise interfered with.

#### Part IV (Section A)

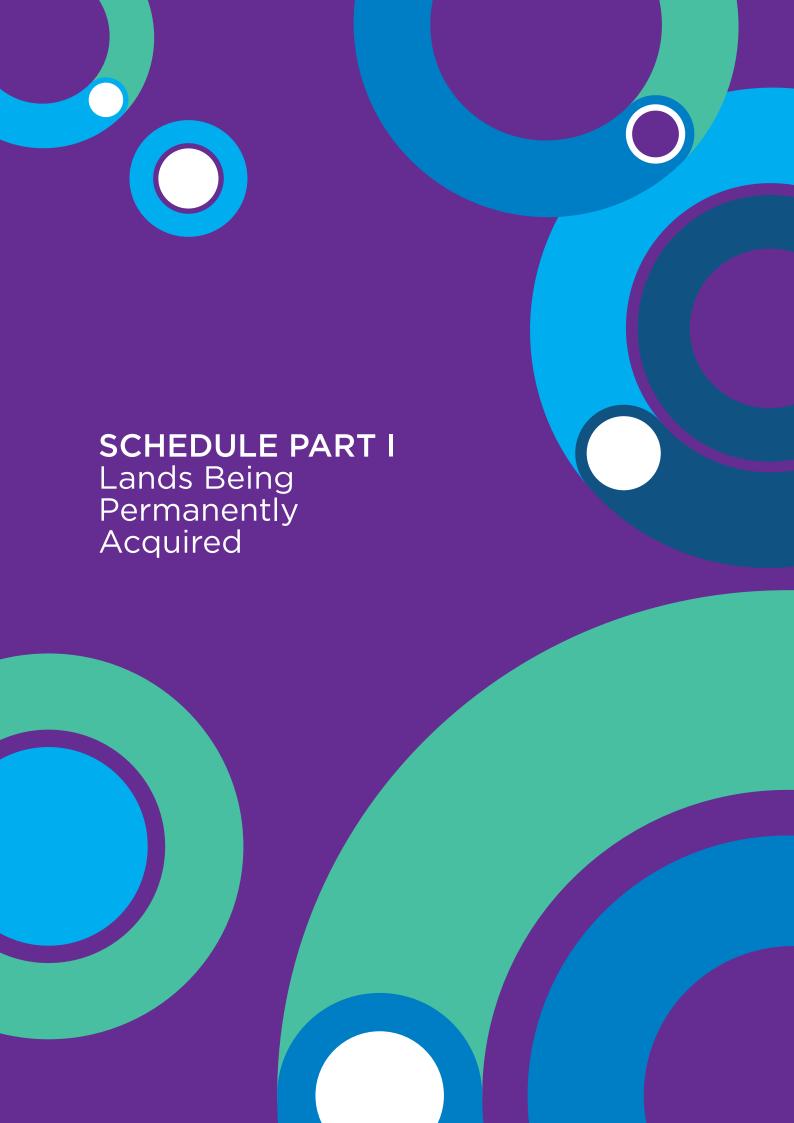
Description of private rights to be acquired.

#### Part IV (Section B)

Description of private rights to be restricted or otherwise interfered with.

#### Part IV (Section C)

Description of private rights to be temporarily restricted or otherwise interfered with.



#### **Lands Being Permanently Acquired**

#### **Lands Being Permanently Acquired**

Number on	Quantity,	Description, and situation of land	Owners or Reputed Owners	Lessees or Reputed Lessees	Occupiers
map					
deposited at					
NTA		T			
1001(1).1i	Area (Ha):	0.00366	Fingal County Council,	None	Jones Lang LaSalle,
	Area (m2):	36.6	County Hall,		Styne House,
	Description:	Community	Main Street,		Upper Hatch Street,
	County:	Dublin	Swords,		Dublin 2
	Address:	Lands at Dublin Road, Swords, Co.	Co. Dublin,		
		Dublin	K67 X8Y2		
			Garlin Capital Partners 3 Ltd		Northern Trust Fiduciary
			Partnership,		Services (Ireland) Ltd,
			3rd Floor,		Northern Trust,
			Broadmeadow Hall,		Georges Court,
			Applewood,		54-62 Townsend Street,
			Swords,		Dublin 2,
			Co. Dublin,		D02 R156
			K67Y5F2		
			Garlin Capital Partners 3 Ltd,		
			3rd Floor,		
			Broadmeadow Hall,		
			Applewood,		
			Swords,		
			Co. Dublin,		
			K67Y5F2		

#### **Lands Being Permanently Acquired**

Number on	Quantity,	Description, and situation of land	Owners or Reputed Owners	Lessees or Reputed Lessees	Occupiers
map deposited at NTA					
1001(1).1i	Area (Ha):	0.00366	Irish Life Assurance Plc.,		
(cont'd)	Area (m2):	36.6	Irish Life Centre,		
	Description:	Community	Lower Abbey Street,		
	County:	Dublin	Dublin 1		
	Address:	Lands at Dublin Road, Swords, Co.			
		Dublin			
			Mr. David Daly,		
			Estuary House,		
			New Street,		
			Malahide,		
			Co. Dublin,		
			K36 KH32		
			October Investments Two		
			(Ireland) ICAV,		
			Behan House,		
			10 Mount Street Lower,		
			Dublin 2,		
			D02HT71		

#### **Lands Being Permanently Acquired**

Number on	Quantity,	Description, and situation of land	Owners or Reputed Owners	Lessees or Reputed Lessees	Occupiers
map deposited at NTA					
1001(2).1i	Area (Ha): Area (m2): Description: County: Address:	0.00787 78.7 Community Dublin Lands at Dublin Road, Swords, Co. Dublin	Fingal County Council, County Hall, Main Street, Swords, Co. Dublin, K67 X8Y2  Garlin Capital Partners 3 Ltd Partnership, 3rd Floor, Broadmeadow Hall, Applewood, Swords, Co. Dublin, K67Y5F2  Garlin Capital Partners 3 Ltd, 3rd Floor, Broadmeadow Hall, Applewood, Swords, Co. Dublin, K67Y5F2  Garlin Capital Partners 3 Ltd, 3rd Floor, Broadmeadow Hall, Applewood, Swords, Co. Dublin, K67Y5F2	None	Jones Lang LaSalle, Styne House, Upper Hatch Street, Dublin 2  Northern Trust Fiduciary Services (Ireland) Ltd, Northern Trust, Georges Court, 54-62 Townsend Street, Dublin 2, D02 R156

#### **Lands Being Permanently Acquired**

Number on	Quantity,	Description, and situation of land	Owners or Reputed Owners	Lessees or Reputed Lessees	Occupiers
map deposited at NTA					
1001(2).1i	Area (Ha):	0.00787	Irish Life Assurance Plc.,		
(cont'd)	Area (m2):	78.7	Irish Life Centre,		
	Description:	Community	Lower Abbey Street,		
	County:	Dublin	Dublin 1		
	Address:	Lands at Dublin Road, Swords, Co.			
		Dublin			
			Mr. David Daly,		
			Estuary House,		
			New Street,		
			Malahide,		
			Co. Dublin,		
			K36 KH32		
			October Investments Two		
			(Ireland) ICAV,		
			Behan House,		
			10 Mount Street Lower,		
			Dublin 2,		
			D02HT71		

#### **Lands Being Permanently Acquired**

Number on	Quantity,	Description, and situation of land	Owners or Reputed Owners	Lessees or Reputed Lessees	Occupiers
map		•	•	_	•
deposited at NTA					
1002(1).1c	Area (Ha):	0.00726	Garlin Capital Partners 3 Ltd	Iput Plc,	Atlantic Home Care Ltd.,
	Area (m2):	72.6	Partnership,	47-49 Saint Stephen's Green,	Grafton Group Plc,
	Description:	Commercial	3rd Floor,	Dublin 2,	Heron House,
	County:	Dublin	Broadmeadow Hall,	D02 W634	Corrig Road,
	Address:	Ground at Airside Retail Park,	Applewood,		Sandyford Industrial Estate,
		Swords, Co. Dublin	Swords,		Dublin 18,
			Co. Dublin,		D18Y2X6
			K67Y5F2		
			Garlin Capital Partners 3 Ltd,	Irish Life Assurance Plc.,	DID Electrical,
			3rd Floor,	Irish Life Centre,	Unit 2,
			Broadmeadow Hall,	Lower Abbey Street,	Airside Retail Park,
			Applewood,	Dublin 1	Swords,
			Swords,		Co. Dublin
			Co. Dublin,		
			K67Y5F2		
			Mr. David Daly,		Electricity Supply Board,
			Estuary House,		ESB Head Office,
			New Street,		27 Fitzwilliam Street Lower,
			Malahide,		Dublin 2,
			Co. Dublin,		D02KT92
			K36 KH32		

#### **Lands Being Permanently Acquired**

Number on	Quantity,	Description, and situation of land	Owners or Reputed Owners	<b>Lessees or Reputed Lessees</b>	Occupiers
map deposited at NTA					
1002(1).1c	Area (Ha):	0.00726	October Investments Two		Ez Living Furniture,
(cont'd)	Area (m2):	72.6	(Ireland) ICAV,		Unit 9,
	Description:	Commercial	Behan House,		Airside Retail Park,
	County:	Dublin	10 Mount Street Lower,		Swords,
	Address:	Ground at Airside Retail Park, Swords, Co. Dublin	Dublin 2, D02HT71		Co. Dublin
					Harry Corry Limited, Unit 8 Dundalk Retail Park, Dundalk, Co. Louth  Harvey Norman Leasing (Dublin) Ltd, 1st Floor Brent House, Swords Business Park, Swords, Co. Dublin, K67Y2V0

#### **Lands Being Permanently Acquired**

Number on	Quantity,	Description, and situation of land	Owners or Reputed Owners	Lessees or Reputed Lessees	Occupiers
map	•	• /	•	•	•
deposited at					
NTA					
1002(1).1c	Area (Ha):	0.00726			Jones Lang LaSalle,
(cont'd)	Area (m2):	72.6			Styne House,
	Description:	Commercial			Upper Hatch Street,
	County:	Dublin			Dublin 2
	Address:	Ground at Airside Retail Park,			
		Swords, Co. Dublin			
					Livy Issue Ltd,
					44 North Park,
					North Road,
					Finglas,
					Dublin 11
					Michael Murphy & Company
					Ltd,
					Edward Street,
					Newbridge,
					Co. Kildare

#### **Lands Being Permanently Acquired**

Number on	Quantity,	Description, and situation of land	Owners or Reputed Owners	Lessees or Reputed Lessees	Occupiers
map deposited at					
NTA					
1002(1).1c	Area (Ha):	0.00726			Northern Trust Fiduciary
(cont'd)	Area (m2):	72.6			Services (Ireland) Ltd,
	Description:	Commercial			Northern Trust,
	County:	Dublin			Georges Court,
	Address:	Ground at Airside Retail Park,			54-62 Townsend Street,
		Swords, Co. Dublin			Dublin 2,
					D02 R156
					Pet Stop,
					Unit 4,
					Airside Retail Park,
					Swords,
					Co. Dublin
					Smyths Toys Ltd.,
					Lyrr Building,
					Mervue Business Park,
					Co. Galway

#### **Lands Being Permanently Acquired**

Number on	Quantity,	Description, and situation of land	Owners or Reputed Owners	Lessees or Reputed Lessees	Occupiers
map deposited at NTA					
1002(1).1c (cont'd)	Area (Ha): Area (m2): Description: County: Address:	0.00726 72.6 Commercial Dublin Ground at Airside Retail Park, Swords, Co. Dublin			Tanrat Ltd., Leisureplex Retail Park, Malahide Road, Coolock, Dublin 17, D17CP59
1002(2).1c	Area (Ha): Area (m2): Description: County: Address:	0.00041 4.1 Commercial Dublin Ground at Airside Retail Park, Swords, Co. Dublin	Garlin Capital Partners 3 Ltd Partnership, 3rd Floor, Broadmeadow Hall, Applewood, Swords, Co. Dublin, K67Y5F2	Iput Plc, 47-49 Saint Stephen's Green, Dublin 2, D02 W634	Atlantic Home Care Ltd., Grafton Group Plc, Heron House, Corrig Road, Sandyford Industrial Estate, Dublin 18, D18Y2X6
			Garlin Capital Partners 3 Ltd, 3rd Floor, Broadmeadow Hall, Applewood, Swords, Co. Dublin, K67Y5F2	Irish Life Assurance Plc., Irish Life Centre, Lower Abbey Street, Dublin 1	DID Electrical, Unit 2, Airside Retail Park, Swords, Co. Dublin

#### **Lands Being Permanently Acquired**

Number on map	Quantity,	Description, and situation of land	Owners or Reputed Owners	<b>Lessees or Reputed Lessees</b>	Occupiers
deposited at					
NTA					
1002(2).1c	Area (Ha):	0.00041	Mr. David Daly,		Electricity Supply Board,
(cont'd)	Area (m2):	4.1	Estuary House,		ESB Head Office,
	Description:	Commercial	New Street,		27 Fitzwilliam Street Lower,
	County:	Dublin	Malahide,		Dublin 2,
	Address:	Ground at Airside Retail Park,	Co. Dublin,		D02KT92
		Swords, Co. Dublin	K36 KH32		
			October Investments Two		Ez Living Furniture,
			(Ireland) ICAV,		Unit 9,
			Behan House,		Airside Retail Park,
			10 Mount Street Lower,		Swords,
			Dublin 2,		Co. Dublin
			D02HT71		
					Harry Corry Limited,
					Unit 8 Dundalk Retail Park,
					Dundalk,
					Co. Louth

#### **Lands Being Permanently Acquired**

Number on	Quantity,	Description, and situation of land	Owners or Reputed Owners	<b>Lessees or Reputed Lessees</b>	Occupiers
map					
deposited at					
NTA					
1002(2).1c	Area (Ha):	0.00041			Harvey Norman Leasing
(cont'd)	Area (m2):	4.1			(Dublin) Ltd,
	Description:	Commercial			1st Floor Brent House,
	County:	Dublin			Swords Business Park,
	Address:	Ground at Airside Retail Park,			Swords,
		Swords, Co. Dublin			Co. Dublin,
					K67Y2V0
					Jones Lang LaSalle,
					Styne House,
					Upper Hatch Street,
					Dublin 2
					Livy Issue Ltd,
					44 North Park,
					North Road,
					Finglas,
					Dublin 11

#### **Lands Being Permanently Acquired**

Number on	Quantity,	Description, and situation of land	Owners or Reputed Owners	Lessees or Reputed Lessees	Occupiers
map deposited at NTA					
1002(2).1c	Area (Ha):	0.00041			Michael Murphy & Company
(cont'd)	Area (m2):	4.1			Ltd,
	Description:	Commercial			Edward Street,
	County:	Dublin			Newbridge,
	Address:	Ground at Airside Retail Park,			Co. Kildare
		Swords, Co. Dublin			
					Northern Trust Fiduciary
					Services (Ireland) Ltd,
					Northern Trust,
					Georges Court,
					54-62 Townsend Street,
					Dublin 2,
					D02 R156
					Pet Stop,
					Unit 4,
					Airside Retail Park,
					Swords,
					Co. Dublin

#### **Lands Being Permanently Acquired**

Number on		Description, and situation of land	Owners or Reputed Owners	Lessees or Reputed Lessees	Occupiers
map deposited at NTA					
1002(2).1c (cont'd)	Area (Ha): Area (m2): Description: County: Address:	0.00041 4.1 Commercial Dublin Ground at Airside Retail Park, Swords, Co. Dublin			Smyths Toys Ltd., Lyrr Building, Mervue Business Park, Co. Galway  Tanrat Ltd., Leisureplex Retail Park, Malahide Road,
					Coolock, Dublin 17, D17CP59
1003(3).1h	Area (Ha): Area (m2): Description: County: Address:	0.00035 3.5 Zoned Dublin Land to West of R132 Dublin Road, between Boroimhe Willows and Boroimhe Elms, Fosterstown North, Swords, Co. Dublin	Castlestar (Swords) Ltd, c/o Ronan Barrett, 23 Rock Hill, Blackrock, Co. Dublin, A94F1H7	None	Owner(s)

#### **Lands Being Permanently Acquired**

Number on	Quantity,	Description, and situation of land	Owners or Reputed Owners	Lessees or Reputed Lessees	Occupiers
map deposited at NTA					
1003(5).1h	Area (Ha): Area (m2): Description: County: Address:	0.02826 282.6 Zoned Dublin Land to West of R132 Dublin Rd, to front of Boroimhe Elms, Fosterstown North, Swords, Co. Dublin	Castlestar (Swords) Ltd, c/o Ronan Barrett, 23 Rock Hill, Blackrock, Co. Dublin, A94F1H7	None	Owner(s)
1004(1).1d	Area (Ha): Area (m2): Description: County: Address:	0.02142 214.2 House Garden Dublin Land & Buildings to the south entrance to Boroimhe Estate, Hollytree House, Nevinstown, Swords, Co. Dublin	Clondev Properties Ltd., c/o The Company Secretary, 18 The Seapoint Building, 44/45 Clontarf Road, Clontarf, Dublin 3, D03XD77	None	Fingal County Council, County Hall, Main Street, Swords, Co. Dublin, K67 X8Y2  The Occupier, Hollytree House, Nevinstown, Swords, Dublin, K67D1R8

#### **Lands Being Permanently Acquired**

Number on		Description, and situation of land	Owners or Reputed Owners	Lessees or Reputed Lessees	Occupiers
map	<b>C</b>	<b>r</b> , , , , , , , , , , , , , , , , , , ,	•	•	
deposited at					
NTA					
1005(1).1c	Area (Ha):	0.04227	Fingal County Council,	None	Centra,
	Area (m2):	422.7	County Hall,		Airside,
	Description:	Commercial	Main Street,		Nevinstown,
	County:	Dublin	Swords,		Swords,
	Address:	Land & Buildings to west of R132	Co. Dublin,		Dublin,
		Dublin Road, Texaco Service Station,	K67 X8Y2		K67 F3X4
		Airside, Nevinstown, Swords, Co.			
		Dublin			
			Frank Grant Garages Ltd.,		Clondev Properties Ltd.,
			Unit 278,		c/o The Company Secretary,
			Blanchardstown Corporate Park		18 The Seapoint Building,
			2,		44/45 Clontarf Road,
			Dublin 15		Clontarf,
					Dublin 3,
					D03XD77
					T
					Texaco,
					Airside,
					Nevinstown,
					Swords,
					Dublin,
					K67 F3X4

#### **Lands Being Permanently Acquired**

Number on		Description, and situation of land	Owners or Reputed Owners	Lessees or Reputed Lessees	Occupiers
map deposited at NTA					
1006(1).1d	Area (Ha): Area (m2): Description: County: Address:	0.00892 89.2 House Garden Dublin Land & Dwelling House to East of R132 Dublin Rd, Nevinstown Lane, Swords, Co. Dublin	Fingal County Council, County Hall, Main Street, Swords, Co. Dublin, K67 X8Y2  National Roads Authority operating as Transport Infrastructure Ireland, Parkgate Business Centre, Parkgate Street, Northside, Dublin 8, D08DK10	None	Owner(s)
1009(1).1h	Area (Ha): Area (m2): Description: County: Address:	0.00320 32.0 Zoned Dublin Ground at junction of Boroimhe Road and R132, Swords, Co. Dublin	Bovale Developments Unlimited Company, 27 Dublin Road, Swords, Co. Dublin, K67H4X8	None	Fingal County Council, County Hall, Main Street, Swords, Co. Dublin, K67 X8Y2

#### **Lands Being Permanently Acquired**

Number on	Quantity,	Description, and situation of land	Owners or Reputed Owners	Lessees or Reputed Lessees	Occupiers
map					
deposited at					
NTA					
1009(1).1h	Area (Ha):	0.00320	Castlestar (Swords) Ltd,		
(cont'd)	Area (m2):	32.0	c/o Ronan Barrett,		
	Description:	Zoned	23 Rock Hill,		
	County:	Dublin	Blackrock,		
	Address:	Ground at junction of Boroimhe	Co. Dublin,		
		Road and R132, Swords, Co. Dublin	A94F1H7		
1010(1).1i	Area (Ha):	0.05075	Bovale Developments	None	Fingal County Council,
. ,	Area (m2):	507.5	Unlimited Company,		County Hall,
	Description:	Community	27 Dublin Road,		Main Street,
	County:	Dublin	Swords,		Swords,
	Address:	Ground at junction of Boroimhe	Co. Dublin,		Co. Dublin,
		Road and R132, Swords, Co. Dublin	K67H4X8		K67 X8Y2
1011(1).1c	Area (Ha):	0.01334	Fingal County Council,	None	Owner(s)
	Area (m2):	133.4	County Hall,		
	Description:	Commercial	Main Street,		
	County:	Dublin	Swords,		
	Address:	Lands to front of Boland Car	Co. Dublin,		
		Dismantlers, Newtown West,	K67 X8Y2		
		Swords, Co. Dublin			

#### **Lands Being Permanently Acquired**

Number on	Quantity,	Description, and situation of land	Owners or Reputed Owners	Lessees or Reputed Lessees	Occupiers
map					
deposited at					
NTA		I o o4224	11. 5		26 20 12 12 12 1
1011(1).1c	Area (Ha):	0.01334	Mr. Francis McGuiness,		Mr. Patrick Joseph Boland,
(cont'd)	Area (m2):	133.4	7 The Green,		The Bungalow,
	Description:	Commercial	Seatown Park,		Nevinstown,
	County:	Dublin	Swords,		Swords,
	Address:	Lands to front of Boland Car	Co. Dublin,		Co. Dublin
		Dismantlers, Newtown West,	K67TR90		
		Swords, Co. Dublin			
			Ms. Anne McGuiness,		The Personal Representatives
			15 Tymon North Court,		of the Estate of Seamus
			=		
			Dublin 24,		Murphy,
			D24 FF8H		c/o Emma Murphy,
					1 Hampton Green,
					Ballbriggan,
					Co. Dublin,
					K32RK59
			The Estate of Christopher		
			McGuiness,		
			Hillcrest,		
			Cloghran,		
			Swords,		
			Dublin		

#### **Lands Being Permanently Acquired**

Number on	Quantity,	Description, and situation of land	Owners or Reputed Owners	Lessees or Reputed Lessees	Occupiers
map					
deposited at					
NTA					
1012(1).1b	Area (Ha):	0.00031	Ms. Elizabeth Moran,	None	Fingal County Council,
	Area (m2):	3.1	Bachelor's Walk,		County Hall,
	Description:	Agriculture	Ashbourne,		Main Street,
	County:	Dublin	Co. Meath		Swords,
	Address:	Lands at Nevinstown West, Swords,			Co. Dublin,
		Co. Dublin			K67 X8Y2
1013(1).1c	Area (Ha):	0.02551	Glenmore Accommodation Ltd,	None	Airside Pitstop Ltd,
	Area (m2):	255.1	c/o Rebecca Gibney,		Merchamp House,
	Description:	Commercial	Nevinstown,		Vernon Avenue,
	County:	Dublin	Swords,		Clontarf,
	Address:	Outside N1 Business Park and	Co. Dublin,		Dublin 3
		Glenmore House, Nevinstown,	K67 C6Y5		
		Swords, Co. Dublin			
			Nevinstown N1 Business Park		Electricity Supply Board,
			Ltd,		ESB Head Office,
			c/o Thomas Gammell,		27 Fitzwilliam Street Lower,
			38 Main Street,		Dublin 2,
			Swords,		D02KT92
			Co. Dublin		

#### **Lands Being Permanently Acquired**

Number on	Quantity, Description, and situation of land	Owners or Reputed Owners	Lessees or Reputed Lessees	Occupiers
map deposited at NTA				
1013(1).1c Are (cont'd) Are Des Con	rea (Ha): rea (m2): escription: ounty: ddress:  O.02551  Commercial Dublin Outside N1 Business Park and Glenmore House, Nevinstown, Swords, Co. Dublin			Fingal County Council, County Hall, Main Street, Swords, Co. Dublin, K67 X8Y2  Harreds Bathroom & Tiles Ltd, Unit 8&9, N1 Business Park, Dublin Road, Swords, Co. Dublin  HB Dennis, Unit 1, N1 Business Park, Swords, Co. Dublin

#### **Lands Being Permanently Acquired**

Number on	Quantity,	Description, and situation of land	Owners or Reputed Owners	Lessees or Reputed Lessees	Occupiers
map					
deposited at					
NTA					
1013(1).1c	Area (Ha):	0.02551			Marine Parts Direct Ltd,
(cont'd)	Area (m2):	255.1			Unit 7,
	Description:	Commercial			N1 Business Park,
	County:	Dublin			Swords,
	Address:	Outside N1 Business Park and			Co. Dublin
		Glenmore House, Nevinstown,			
		Swords, Co. Dublin			
					Mc Mahon and Nagle
					Windows and Doors,
					Unit 6,
					N1 Business Park,
					Dublin Road,
					Swords,
					Co. Dublin
					Pat O'Farrell Schoolwear Ltd,
					Unit 2,
					North Road Business Park,
					Swords,
					Co. Dublin
					Co. Edollii

#### **Lands Being Permanently Acquired**

Number on	Quantity,	Description, and situation of land	Owners or Reputed Owners	<b>Lessees or Reputed Lessees</b>	Occupiers
map					
deposited at					
NTA		T			
1013(1).1c	Area (Ha):	0.02551			Signs ASAP Ltd,
(cont'd)	Area (m2):	255.1			Unit 4,
	Description:	Commercial			N1 Business Park,
	County:	Dublin			Nevinstown West,
	Address:	Outside N1 Business Park and			Swords,
		Glenmore House, Nevinstown,			Co. Dublin
		Swords, Co. Dublin			
					SPL Paints Ireland Ltd.,
					Unit 3,
					Nevinstown N1 Business
					Park,
					Swords,
					Co. Dublin
					Streamline Kitchens &
					Bedrooms,
					Unit 5,
					N1 Business Park,
					Swords,
					Co. Dublin

#### **Lands Being Permanently Acquired**

Number on	Quantity,	Description, and situation of land	Owners or Reputed Owners	Lessees or Reputed Lessees	Occupiers
map deposited at NTA					
1014(03).1b	Area (Ha): Area (m2): Description: County: Address:	0.19768 1976.8 Agriculture Dublin Ground adjacent to R132, Swords, Co. Dublin	Fingal County Council, County Hall, Main Street, Swords, Co. Dublin, K67 X8Y2	None	Owner(s)
1014(04).1b	Area (Ha): Area (m2): Description: County: Address:	0.00885 88.5 Agriculture Dublin Ground adjacent to R132, Swords, Co. Dublin	Fingal County Council, County Hall, Main Street, Swords, Co. Dublin, K67 X8Y2	None	Owner(s)
1014(05).1b	Area (Ha): Area (m2): Description: County: Address:	0.00039 3.9 Agriculture Dublin Ground adjacent to R132, Swords, Co. Dublin	Fingal County Council, County Hall, Main Street, Swords, Co. Dublin, K67 X8Y2	None	Owner(s)

#### **Lands Being Permanently Acquired**

Number on	Quantity, Description, and situation of land		Owners or Reputed Owners	Lessees or Reputed Lessees	Occupiers
map					
deposited at					
NTA					
1014(07).1c	Area (Ha):	0.00025	Fingal County Council,	None	Owner(s)
	Area (m2):	2.5	County Hall,		
	Description:	Commercial	Main Street,		
	County:	Dublin	Swords,		
	Address:	Plot at Stockhole Lane, Cloghran,	Co. Dublin,		
		Co. Dublin	K67 X8Y2		
1014(08).1a	Area (Ha):	0.01032	Fingal County Council,	None	Owner(s)
	Area (m2):	103.2	County Hall,		
	Description:	Access Road	Main Street,		
	County:	Dublin	Swords,		
	Address:	Plot at Old Stockhole Lane,	Co. Dublin,		
		Cloghran, Co. Dublin	K67 X8Y2		
		_			
1014(10).1i	Area (Ha):	0.00910	Fingal County Council,	None	Owner(s)
	Area (m2):	91.0	County Hall,		
	Description:	Community	Main Street,		
	County:	Dublin	Swords,		
	Address:	Lands adjacent to Roundabout,	Co. Dublin,		
		Dublin Road, Swords, Co. Dublin	K67 X8Y2		

#### **Lands Being Permanently Acquired**

Number on	Quantity, Description, and situation of land		Owners or Reputed Owners	Lessees or Reputed Lessees	Occupiers
map deposited at NTA					
1014(11).1i	Area (Ha): Area (m2): Description: County: Address:	0.01540 154.0 Community Dublin Lands adjacent to Roundabout, Dublin Road, Swords, Co. Dublin	Fingal County Council, County Hall, Main Street, Swords, Co. Dublin, K67 X8Y2	None	Owner(s)
1014(12).1i	Area (Ha): Area (m2): Description: County: Address:	0.00457 45.7 Community Dublin Ground at junction of Dublin Road and Pinnock Hill Roundabout, Miltonsfields, Swords, Co. Dublin	Fingal County Council, County Hall, Main Street, Swords, Co. Dublin, K67 X8Y2	None	Owner(s)
1014(13).1a	Area (Ha): Area (m2): Description: County: Address:	0.03531 353.1 Access Road Dublin Access road to Halpenny Golf, off R132, Swords, Co. Dublin	Fingal County Council, County Hall, Main Street, Swords, Co. Dublin, K67 X8Y2	None	Owner(s)

### **Lands Being Permanently Acquired**

Number on	Quantity,	Description, and situation of land	Owners or Reputed Owners	Lessees or Reputed Lessees	Occupiers
map deposited at					
NTA					
1014(15).1i	Area (Ha):	0.03708	Fingal County Council,	None	Owner(s)
	Area (m2):	370.8	County Hall,		
	Description:	Community	Main Street,		
	County:	Dublin	Swords,		
	Address:	Grass verge along Swords Road,	Co. Dublin,		
		Santry, Dublin 9	K67 X8Y2		
1014(17).1i	Area (Ha):	0.15798	Fingal County Council,	None	Owner(s)
	Area (m2):	1579.8	County Hall,		
	Description:	Community	Main Street,		
	County:	Dublin	Swords,		
	Address:	Green area adjacent to Coolock Lane,	Co. Dublin,		
		Santry, Dublin 9	K67 X8Y2		
1015(1).1d	Area (Ha):	0.02801	Fingal County Council,	None	Owner(s)
	Area (m2):	280.1	County Hall,		
	Description:	House Garden	Main Street,		
	County:	Dublin	Swords,		
	Address:	Verge adjoining Kilronan Equestrian	Co. Dublin,		
		Centre, Cloghran, Swords, Co.	K67 X8Y2		
		Dublin			

## **Lands Being Permanently Acquired**

Number on		Description, and situation of land	Owners or Reputed Owners	Lessees or Reputed Lessees	Occupiers
map					
deposited at NTA					
1015(1).1d	Area (Ha):	0.02801	Ms. Helena Dawson,		
(cont'd)	Area (m2):	280.1	Kilronan House & Equestrian		
	Description:	House Garden	Centre,		
	County:	Dublin	Cloghran,		
	Address:	Verge adjoining Kilronan Equestrian	Swords,		
		Centre, Cloghran, Swords, Co.	Co. Dublin		
		Dublin			
1015(3).1b	Area (Ha):	0.01262	Fingal County Council,	None	Owner(s)
- (-).	Area (m2):	126.2	County Hall,		
	Description:	Agriculture	Main Street,		
	County:	Dublin	Swords,		
	Address:	Verge adjoining Kilronan Equestrian	Co. Dublin,		
		Centre, Cloghran, Swords, Co.	K67 X8Y2		
		Dublin			
			Ms. Helena Dawson,		
			Kilronan House & Equestrian		
			Centre,		
			Cloghran,		
			Swords,		
			Co. Dublin		

### **Lands Being Permanently Acquired**

Number on		Description, and situation of land	Owners or Reputed Owners	Lessees or Reputed Lessees	Occupiers
map deposited at NTA					
1017(1).1a	Area (Ha): Area (m2): Description: County: Address:	0.00165 16.5 Access Road Dublin Outside Glenmore House, Nevinstown, Swords, Co. Dublin	Fingal County Council, County Hall, Main Street, Swords, Co. Dublin, K67 X8Y2  Glenmore Accommodation Ltd, c/o Rebecca Gibney, Nevinstown, Swords, Co. Dublin, K67 C6Y5	None	Owner(s)
1017(2).1a	Area (Ha): Area (m2): Description: County: Address:	0.00217 21.7 Access Road Dublin Outside Glenmore House, Nevinstown, Swords, Co. Dublin	Fingal County Council, County Hall, Main Street, Swords, Co. Dublin, K67 X8Y2	None	Owner(s)

### **Lands Being Permanently Acquired**

Number on	Quantity,	Description, and situation of land	Owners or Reputed Owners	<b>Lessees or Reputed Lessees</b>	Occupiers
map deposited at NTA					
1017(2).1a	Area (Ha):	0.00217	Glenmore Accommodation Ltd,		
(cont'd)	Area (m2):	21.7	c/o Rebecca Gibney,		
	Description:	Access Road	Nevinstown,		
	County:	Dublin	Swords,		
	Address:	Outside Glenmore House,	Co. Dublin,		
		Nevinstown, Swords, Co. Dublin	K67 C6Y5		
1017(3).1i	Area (Ha):	0.00700	Fingal County Council,	None	Owner(s)
	Area (m2):	70.0	County Hall,		
	Description:	Community	Main Street,		
	County:	Dublin	Swords,		
	Address:	Outside Glenmore House,	Co. Dublin,		
		Nevinstown, Swords, Co. Dublin	K67 X8Y2		
			Glenmore Accommodation Ltd,		
			c/o Rebecca Gibney,		
			Nevinstown,		
			Swords,		
			Co. Dublin,		
			K67 C6Y5		

### **Lands Being Permanently Acquired**

Number on	Quantity,	Description, and situation of land	Owners or Reputed Owners	Lessees or Reputed Lessees	Occupiers
map deposited at					
NTA					
1017(4).1i	Area (Ha): Area (m2):	0.00362 36.2	Fingal County Council, County Hall,	None	Owner(s)
	Description:	Community	Main Street,		
	County:	Dublin	Swords,		
	Address:	Outside Glenmore House, Nevinstown, Swords, Co. Dublin	Co. Dublin, K67 X8Y2		
			Glenmore Accommodation Ltd, c/o Rebecca Gibney, Nevinstown, Swords, Co. Dublin, K67 C6Y5		
1018(1).1b	Area (Ha): Area (m2): Description: County: Address:	0.00084 8.4 Agriculture Dublin Entrance to Kilronan Equestrian Centre, Cloghran, Swords, Co. Dublin	Ms. Helena Dawson, Kilronan House & Equestrian Centre, Cloghran, Swords, Co. Dublin	None	Owner(s)

### **Lands Being Permanently Acquired**

Number on map deposited at NTA	Quantity,	Description, and situation of land	Owners or Reputed Owners	Lessees or Reputed Lessees	Occupiers
1018(2).1d	Area (Ha): Area (m2): Description: County: Address:	0.00211 21.1 House Garden Dublin Entrance to Kilronan Equestrian Centre, Cloghran, Swords, Co. Dublin	Ms. Helena Dawson, Kilronan House & Equestrian Centre, Cloghran, Swords, Co. Dublin	None	Owner(s)
1019(1).1i	Area (Ha): Area (m2): Description: County: Address:	0.02103 210.3 Community Dublin Verge adjoining Kilronan Equestrian Centre, Cloghran, Swords, Co. Dublin	Ms. Helena Dawson, Kilronan House & Equestrian Centre, Cloghran, Swords, Co. Dublin	None	Owner(s)  Fingal Body Transformations, D1 Metropoint Business Park, Swords, Co. Dublin, K67K038

## **Lands Being Permanently Acquired**

Number on	Quantity,	Description, and situation of land	Owners or Reputed Owners	Lessees or Reputed Lessees	Occupiers
map deposited at NTA					
1019(1).1i (cont'd)	Area (Ha): Area (m2): Description: County: Address:	0.02103 210.3 Community Dublin Verge adjoining Kilronan Equestrian Centre, Cloghran, Swords, Co. Dublin			Fingal County Council, County Hall, Main Street, Swords, Co. Dublin, K67 X8Y2
1020(1).1i	Area (Ha): Area (m2): Description: County: Address:	0.20996 2099.6 Community Dublin Verge adjacent to National Show Centre, Cloghran, Swords, Co. Dublin	Fingal County Council, County Hall, Main Street, Swords, Co. Dublin, K67 X8Y2  The Irish Kennel Club CLG,	None	Owner(s)  Health Service Executive,
			c/o Karen Murphy, Fottrell House, Greenmount Office Park, Harolds Cross Road, Dublin 6W, D6W PF76		Dr. Steevens' Hospital, Dublin 8

## **Lands Being Permanently Acquired**

Number on	Quantity,	Description, and situation of land	Owners or Reputed Owners	Lessees or Reputed Lessees	Occupiers
map deposited at NTA					
1020(1).1i	Area (Ha):	0.20996			National Show Centre,
(cont'd)	Area (m2):	2099.6			Kettles Lane,
	Description:	Community			Cloghran,
	County:	Dublin			Swords,
	Address:	Verge adjacent to National Show			Co. Dublin,
		Centre, Cloghran, Swords, Co.			K67VF43
		Dublin			
					The Irish Kennel Club CLG, c/o Karen Murphy, Fottrell House, Greenmount Office Park, Harolds Cross Road, Dublin 6W, D6W PF76
1021(1).1i	Area (Ha):	0.00371	The Irish Kennel Club CLG,	None	Owner(s)
	Area (m2):	37.1	c/o Karen Murphy,		
	Description:	Community	Fottrell House,		
	County: Address:	Dublin Entrance to Kettle's Lane, Cloghran,	Greenmount Office Park, Harolds Cross Road,		
	Address.	Swords, Co. Dublin	Dublin 6W,		
		Swords, Co. Dubini	D6W PF76		
			DOW 11 /0		

# **Lands Being Permanently Acquired**

Number on	Quantity,	Description, and situation of land	Owners or Reputed Owners	Lessees or Reputed Lessees	Occupiers
map deposited at NTA					
1021(1).1i (cont'd)	Area (Ha): Area (m2): Description: County: Address:	0.00371 37.1 Community Dublin Entrance to Kettle's Lane, Cloghran, Swords, Co. Dublin			Fingal County Council, County Hall, Main Street, Swords, Co. Dublin, K67 X8Y2  National Show Centre, Kettles Lane, Cloghran, Swords, Co. Dublin, K67VF43
1022(1).1c	Area (Ha): Area (m2): Description: County: Address:	0.03440 344.0 Commercial Dublin Grass Verge to front of Metropoint Business Park, Nevinstown East, Swords, Co. Dublin	Ms. Helena Dawson, Kilronan House & Equestrian Centre, Cloghran, Swords, Co. Dublin	None	Owner(s)

### **Lands Being Permanently Acquired**

Number on	Quantity,	Description, and situation of land	Owners or Reputed Owners	Lessees or Reputed Lessees	Occupiers
map		•	•	_	•
deposited at					
NTA					
1022(1).1c (cont'd)	Area (Ha): Area (m2):	0.03440 344.0	Pecan Investments Limited, 38 Main Street,		Apo Valet Parking Dublin Limited,
	Description:	Commercial	Swords,		Park View House,
	County:	Dublin	Co. Dublin,		Beech Hill Office Campus,
	Address:	Grass Verge to front of Metropoint	K67E0A2		Beech Hill Road,
		Business Park, Nevinstown East,			Clonskeagh,
		Swords, Co. Dublin			Dublin 4,
					D04A563
					Barry Power Golf Academy, Drynam Park Golf Centre, Kettles Lane, Swords, Co. Dublin, K67N6C4  Bathrooms & More, A3 Metropoint Business Park, Swords,
					Co. Dublin, K67DC84

### **Lands Being Permanently Acquired**

Number on	Quantity,	Description, and situation of land	Owners or Reputed Owners	Lessees or Reputed Lessees	Occupiers
map deposited at		- '	-	-	-
NTA					
1022(1).1c	Area (Ha):	0.03440			Drynam Park Golf Centre,
(cont'd)	Area (m2):	344.0			Kettles Lane,
	Description:	Commercial			Swords,
	County:	Dublin			Co. Dublin,
	Address:	Grass Verge to front of Metropoint			K67N6C4
		Business Park, Nevinstown East,			
		Swords, Co. Dublin			
					Electric Bike Store Limited,
					A1 - A2 Metropoint Business
					Park,
					Swords,
					Co. Dublin,
					K67DY05
					Fingal County Council,
					County Hall,
					Main Street,
					Swords,
					Co. Dublin,
					K67 X8Y2

### **Lands Being Permanently Acquired**

		sisting of a nouse or nouses until for num	1		
Number on	Quantity,	Description, and situation of land	Owners or Reputed Owners	<b>Lessees or Reputed Lessees</b>	Occupiers
map					
deposited at					
NTA					
1022(1).1c	Area (Ha):	0.03440			Gold Star Chaffeur Drive,
(cont'd)	Area (m2):	344.0			A1 Metropoint Business Park,
	Description:	Commercial			Swords,
	County:	Dublin			Co. Dublin,
	Address:	Grass Verge to front of Metropoint			K67WF85
		Business Park, Nevinstown East,			
		Swords, Co. Dublin			
		,			
					House Of Swag,
					B6 Metropoint Business Park,
					Swords,
					Co. Dublin,
					K67VH57
					Katie's Furry Tails,
					B1 Metropoint Business Park,
					Swords,
					Co. Dublin,
					K67 V0N8

### **Lands Being Permanently Acquired**

Number on	Quantity,	Description, and situation of land	Owners or Reputed Owners	Lessees or Reputed Lessees	Occupiers
map deposited at NTA					
1022(1).1c	Area (Ha):	0.03440			M.T. Services,
(cont'd)	Area (m2):	344.0			A2 Metropoint Business Park,
	Description:	Commercial			Swords,
	County:	Dublin			Co. Dublin,
	Address:	Grass Verge to front of Metropoint			K67DY05
		Business Park, Nevinstown East,			
		Swords, Co. Dublin			
					Nail & Beauty Systems,
					A4 Metropoint Business Park,
					Swords,
					Co. Dublin,
					K67VW40
					The Car Spa,
					A1 Metropoint Business Park,
					Swords,
					Co. Dublin,
					K67WF85

### **Lands Being Permanently Acquired**

Number on map deposited at NTA	Quantity,	Description, and situation of land	Owners or Reputed Owners	Lessees or Reputed Lessees	Occupiers
1022(2).1i	Area (Ha): Area (m2): Description: County: Address:	0.01004 100.4 Community Dublin Grass Verge to front of Metropoint Business Park, Nevinstown East, Swords, Co. Dublin	Ms. Helena Dawson, Kilronan House & Equestrian Centre, Cloghran, Swords, Co. Dublin  Pecan Investments Limited, 38 Main Street, Swords, Co. Dublin, K67E0A2	None	Apo Valet Parking Dublin Limited, Park View House, Beech Hill Office Campus, Beech Hill Road, Clonskeagh, Dublin 4, D04A563  Barry Power Golf Academy, Drynam Park Golf Centre, Kettles Lane, Swords, Co. Dublin, K67N6C4

### **Lands Being Permanently Acquired**

		sisting of a house or houses unfit for hum	*	<u> </u>	*
Number on	Quantity,	Description, and situation of land	Owners or Reputed Owners	<b>Lessees or Reputed Lessees</b>	Occupiers
map					
deposited at					
NTA					
1022(2).1i	Area (Ha):	0.01004			Bathrooms & More,
(cont'd)	Area (m2):	100.4			A3 Metropoint Business Park,
	Description:	Community			Swords,
	County:	Dublin			Co. Dublin,
	Address:	Grass Verge to front of Metropoint			K67DC84
		Business Park, Nevinstown East,			
		Swords, Co. Dublin			
					Drynam Park Golf Centre,
					Kettles Lane,
					Swords,
					Co. Dublin,
					K67N6C4
					Electric Bike Store Limited,
					A1 - A2 Metropoint Business
					Park,
					Swords,
					Co. Dublin,
					K67DY05

### **Lands Being Permanently Acquired**

		sisting of a nouse or nouses until for num	*	, <del></del>	<u> </u>
Number on	Quantity,	Description, and situation of land	Owners or Reputed Owners	<b>Lessees or Reputed Lessees</b>	Occupiers
map					
deposited at					
NTA					
1022(2).1i	Area (Ha):	0.01004			Fingal County Council,
(cont'd)	Area (m2):	100.4			County Hall,
	Description:	Community			Main Street,
	County:	Dublin			Swords,
	Address:	Grass Verge to front of Metropoint			Co. Dublin,
		Business Park, Nevinstown East,			K67 X8Y2
		Swords, Co. Dublin			
					Gold Star Chaffeur Drive,
					A1 Metropoint Business Park,
					Swords,
					Co. Dublin,
					K67WF85
					House Of Swag,
					B6 Metropoint Business Park,
					Swords,
					Co. Dublin,
					K67VH57

### **Lands Being Permanently Acquired**

		sisting of a nouse or nouses until for num	<u> </u>	, <del></del>	
Number on	Quantity,	Description, and situation of land	Owners or Reputed Owners	Lessees or Reputed Lessees	Occupiers
map					
deposited at					
NTA					
1022(2).1i	Area (Ha):	0.01004			Katie's Furry Tails,
(cont'd)	Area (m2):	100.4			B1 Metropoint Business Park,
	Description:	Community			Swords,
	County:	Dublin			Co. Dublin,
	Address:	Grass Verge to front of Metropoint			K67 V0N8
		Business Park, Nevinstown East,			
		Swords, Co. Dublin			
		,			
					M.T. Services,
					A2 Metropoint Business Park,
					Swords,
					Co. Dublin,
					K67DY05
					Nail & Beauty Systems,
					A4 Metropoint Business Park,
					Swords,
					Co. Dublin,
					K67VW40

## **Lands Being Permanently Acquired**

Number on	Quantity,	Description, and situation of land	Owners or Reputed Owners	Lessees or Reputed Lessees	Occupiers
map deposited at NTA					
1022(2).1i	Area (Ha):	0.01004			The Car Spa,
(cont'd)	Area (m2):	100.4			A1 Metropoint Business Park,
	Description:	Community			Swords,
	County:	Dublin			Co. Dublin,
	Address:	Grass Verge to front of Metropoint			K67WF85
		Business Park, Nevinstown East,			
		Swords, Co. Dublin			
1023(1).1i	Area (Ha):	0.03142	DAA Public Limited Company,	None	Owner(s)
	Area (m2):	314.2	Three The Green,		
	Description:	Community	Dublin Airport Central,		
	County:	Dublin	Dublin Airport,		
	Address:	Land West of Junction of R132	Swords,		
		Dublin Rd and Naul Rd, Cloghran,	Co. Dublin,		
		Co. Dublin	K67 X4X5		
			Fingal County Council,		Irish Water,
			County Hall,		Colvill House,
			Main Street,		24-26 Talbot Street,
			Swords,		Dublin 1,
			Co. Dublin,		D01 NP86
			K67 X8Y2		

## **Lands Being Permanently Acquired**

Number on		Description, and situation of land	Owners or Reputed Owners	Lessees or Reputed Lessees	Occupiers
map deposited at NTA					
1024(1).1i	Area (Ha): Area (m2): Description: County: Address:	0.04331 433.1 Community Dublin Land to East of R132 Dublin Road, in front of Coachmans Inn, Cloghran, Co. Dublin	Fingal County Council, County Hall, Main Street, Swords, Co. Dublin, K67 X8Y2	None	Owner(s)  DAA Public Limited Company, Three The Green, Dublin Airport Central, Dublin Airport, Swords, Co. Dublin, K67 X4X5
1025(1).1c	Area (Ha): Area (m2): Description: County: Address:	0.02000 200.0 Commercial Dublin Land to East of R132 Dublin Road, in front of Coachmans Inn, Cloghran, Co. Dublin	Fingal County Council, County Hall, Main Street, Swords, Co. Dublin, K67 X8Y2	None	DAA Public Limited Company, Three The Green, Dublin Airport Central, Dublin Airport, Swords, Co. Dublin, K67 X4X5

### **Lands Being Permanently Acquired**

Number on	Quantity, Des	escription, and situation of land	Owners or Reputed Owners	<b>Lessees or Reputed Lessees</b>	Occupiers
map deposited at NTA					
1025(1).1c (cont'd)	Area (m2): Description: County: DAddress: La	.02000 00.0 Commercial Dublin Land to East of R132 Dublin Road, In front of Coachmans Inn, Cloghran, Co. Dublin			Flexlease Ltd., Lanis View, Turvey Avenue, Donabate, Co. Dublin, K36A074  Mr. Patrick Fitzsimons, Old School House, Cloghran, Co. Dublin  Par-Fit GRP (Moulds & Products) Ltd., Old Schoolhouse Works, Cloghran, Swords, Co. Dublin

## **Lands Being Permanently Acquired**

Number on	Quantity,	Description, and situation of land	Owners or Reputed Owners	Lessees or Reputed Lessees	Occupiers
map deposited at NTA					
1026(1).1c	Area (Ha): Area (m2): Description: County: Address:	0.04180 418.0 Commercial Dublin Land to East of R132 Dublin Road, in front of Coachmans Inn, Cloghran, Co. Dublin	Fingal County Council, County Hall, Main Street, Swords, Co. Dublin, K67 X8Y2  The Coach Ltd., c/o Hugh Curran, College House, Rock Road, Blackrock, Co. Dublin, A94F9X9	None	Owner(s)
1027(1).1b	Area (Ha): Area (m2): Description: County: Address:	0.00022 2.2 Agriculture Dublin Land north west of junction of R132 Dublin Rd. and Naul Road, Cloghran, Co. Dublin	DAA Public Limited Company, Three The Green, Dublin Airport Central, Dublin Airport, Swords, Co. Dublin, K67 X4X5	None	Owner(s)

# **Lands Being Permanently Acquired**

Number on		Description, and situation of land	Owners or Reputed Owners	Lessees or Reputed Lessees	
map deposited at NTA					
1028(01).1b	Area (Ha): Area (m2): Description: County: Address:	0.01361 136.1 Agriculture Dublin Land north-west of junction of R132 Dublin Rd. and Naul Road, Cloghran, Co. Dublin	DAA Public Limited Company, Three The Green, Dublin Airport Central, Dublin Airport, Swords, Co. Dublin, K67 X4X5  Fingal County Council, County Hall, Main Street, Swords, Co. Dublin, K67 X8Y2	None	Owner(s)
1028(02).1b	Area (Ha): Area (m2): Description: County: Address:	0.04719 471.9 Agriculture Dublin Land north-west of junction of R132 Dublin Rd. and Naul Road, Cloghran, Co. Dublin	DAA Public Limited Company, Three The Green, Dublin Airport Central, Dublin Airport, Swords, Co. Dublin, K67 X4X5	None	Owner(s)

## **Lands Being Permanently Acquired**

Qualitity,	Description, and situation of land	Owners or Reputed Owners	Lessees or Reputed Lessees	Occupiers
Area (Ha):	0.04719	Fingal County Council,		
Area (m2):	471.9	County Hall,		
Description:	Agriculture	Main Street,		
County:	Dublin	Swords,		
Address:	Land north-west of junction of R132	Co. Dublin,		
	Dublin Rd. and Naul Road, Cloghran,	K67 X8Y2		
	Co. Dublin			
Area (Ha):	0.00709	DAA Public Limited Company,	None	Owner(s)
Area (m2):	70.9	Three The Green,		
Description:	Community	Dublin Airport Central,		
County:	Dublin	Dublin Airport,		
Address:	Land north-east of junction of R132	Swords,		
	Dublin Rd. and Stockhole Lane,	Co. Dublin,		
	Cloghran, Co. Dublin	K67 X4X5		
		Fingal County Council,		
		County Hall,		
		Main Street,		
		Swords,		
		Co. Dublin,		
		K67 X8Y2		
	Area (m2): Description: County: Address:  Area (Ha): Area (m2): Description: County:	Area (m2):  Description: County: Address: Dublin Land north-west of junction of R132 Dublin Rd. and Naul Road, Cloghran, Co. Dublin  Area (Ha): O.00709 Area (m2): Description: County: Dublin County: Dublin Land north-east of junction of R132 Dublin Rd. and Stockhole Lane,	Area (m2): Description: County: Address: Dublin Area (Ha): Area (Ha): Description: County: Area (m2): Dublin Rd. and Naul Road, Cloghran, Co. Dublin  Area (m3): Description: Community Dublin County: Address: Dublin Rd. and Stockhole Lane, Cloghran, Co. Dublin  County: Address: Dublin Rd. and Stockhole Lane, Cloghran, Co. Dublin County: Address: Dublin Rd. and Stockhole Lane, Cloghran, Co. Dublin County Hall, Main Street, Swords, Co. Dublin, K67 X4X5  Fingal County Council, County Hall, Main Street, Swords, Co. Dublin,	Area (m2): Description: County: Dublin Address: Land north-west of junction of R132 Dublin Rd. and Naul Road, Cloghran, Co. Dublin  Area (Ha): Area (m2): Description: County: Dublin Rd. and Naul Road, Cloghran, Co. Dublin  Area (m2): Description: County: Dublin Address: Dublin Rd. and Stockhole Lane, Cloghran, Co. Dublin  County: Address: Dublin Rd. and Stockhole Lane, Cloghran, Co. Dublin  Early County Council, County Hall, Main Street, Swords, Co. Dublin, K67 X4X5  Fingal County Council, County Hall, Main Street, Swords, Co. Dublin, K67 X4X5

## **Lands Being Permanently Acquired**

Number on	Quantity,	Description, and situation of land	Owners or Reputed Owners	Lessees or Reputed Lessees	Occupiers
map					
deposited at NTA					
1028(06).1i	Area (Ha):	0.27379	DAA Public Limited Company,	None	Owner(s)
	Area (m2):	2737.9	Three The Green,		
	Description:	Community	Dublin Airport Central,		
	County:	Dublin	Dublin Airport,		
	Address:	Land north-east of junction of R132	Swords,		
		Dublin Rd. and Stockhole Lane,	Co. Dublin,		
		Cloghran, Co. Dublin	K67 X4X5		
			Fig. and Country Council		
			Fingal County Council,		
			County Hall, Main Street,		
			Swords,		
			Co. Dublin,		
			K67 X8Y2		
			K0/ X012		
1028(08).1c	Area (Ha):	0.01306	DAA Public Limited Company,	None	Owner(s)
	Area (m2):	130.6	Three The Green,		
	Description:	Commercial	Dublin Airport Central,		
	County:	Dublin	Dublin Airport,		
	Address:	Land to North of Main Entrance to	Swords,		
		Dublin Airport, Cloghran, Co. Dublin	Co. Dublin,		
			K67 X4X5		

### **Lands Being Permanently Acquired**

Number on	Quantity,	Description, and situation of land	Owners or Reputed Owners	Lessees or Reputed Lessees	Occupiers
map deposited at NTA					
1028(08).1c	Area (Ha):	0.01306	Fingal County Council,		
(cont'd)	Area (m2):	130.6	County Hall,		
	Description:	Commercial	Main Street,		
	County:	Dublin	Swords,		
	Address:	Land to North of Main Entrance to	Co. Dublin,		
		Dublin Airport, Cloghran, Co. Dublin	K67 X8Y2		
1028(11).1c	Area (Ha):	0.02578	DAA Public Limited Company,	None	Owner(s)
	Area (m2):	257.8	Three The Green,		
	Description:	Commercial	Dublin Airport Central,		
	County:	Dublin	Dublin Airport,		
	Address:	Land to South of Main Entrance to	Swords,		
		Dublin Airport and West of R 132	Co. Dublin,		
		Swords Road, Cloghran, Co. Dublin	K67 X4X5		
			Fingal County Council,		
			County Hall,		
			Main Street,		
			Swords,		
			Co. Dublin,		
			K67 X8Y2		
1					

### **Lands Being Permanently Acquired**

Number on	Quantity,	Description, and situation of land	Owners or Reputed Owners	Lessees or Reputed Lessees	Occupiers
map deposited at NTA					
1028(13).1i	Area (Ha): Area (m2): Description: County: Address:	0.12355 1235.5 Community Dublin Grass area adjacent to R132, Dublin Road, Swords, Co. Dublin	DAA Public Limited Company, Three The Green, Dublin Airport Central, Dublin Airport, Swords, Co. Dublin, K67 X4X5  Fingal County Council, County Hall, Main Street, Swords, Co. Dublin, K67 X8Y2	None	Owner(s)
1029(1).1c	Area (Ha): Area (m2): Description: County: Address:	0.01167 116.7 Commercial Dublin Swords Veterinary Hospital, Milton Fields, Pinnockhill, Swords, Co. Dublin, K67 YX67	Fingal County Council, County Hall, Main Street, Swords, Co. Dublin, K67 X8Y2	None	Devonmill Ltd., 31 Northwood Court, Northwood Park, Santry, Dublin 9

### **Lands Being Permanently Acquired**

Number on	Quantity,	Description, and situation of land	Owners or Reputed Owners	Lessees or Reputed Lessees	Occupiers
map deposited at NTA					
1029(1).1c	Area (Ha):	0.01167	Mr. Conor O'Scanaill,		Mr. Conor O'Scanaill,
(cont'd)	Area (m2): Description:	116.7 Commercial	'Ceim Dearg', Miltonsfields,		'Ceim Dearg', Miltonsfields,
	County: Address:	Dublin Swords Veterinary Hospital, Milton Fields, Pinnockhill, Swords, Co. Dublin, K67 YX67	Swords, Co. Dublin		Swords, Co. Dublin
			Mrs. Maureen O'Scanaill, Ceim Dearg', Miltonsfields, Swords, Co. Dublin		Mr. David Daly, Estuary House, New Street, Malahide, Co. Dublin, K36 KH32 Ms. Maire Ui Scanaill,
					'Ceim Dearg', Miltonsfields, Swords, Co. Dublin

### **Lands Being Permanently Acquired**

Number on	Quantity,	Description, and situation of land	Owners or Reputed Owners	<b>Lessees or Reputed Lessees</b>	Occupiers
map deposited at NTA					
1029(2).1c	Area (Ha): Area (m2): Description: County: Address:	0.01089 108.9 Commercial Dublin Swords Veterinary Hospital, Milton Fields, Pinnockhill, Swords, Co. Dublin, K67 YX67	Fingal County Council, County Hall, Main Street, Swords, Co. Dublin, K67 X8Y2  Mr. Conor O'Scanaill, 'Ceim Dearg', Miltonsfields, Swords, Co. Dublin  Mrs. Maureen O'Scanaill, Ceim Dearg', Miltonsfields, Swords, Co. Dublin	None	Devonmill Ltd., 31 Northwood Court, Northwood Park, Santry, Dublin 9  Mr. Conor O'Scanaill, 'Ceim Dearg', Miltonsfields, Swords, Co. Dublin  Mr. David Daly, Estuary House, New Street, Malahide, Co. Dublin, K36 KH32

# **Lands Being Permanently Acquired**

Number on	Quantity,	Description, and situation of land	Owners or Reputed Owners	<b>Lessees or Reputed Lessees</b>	Occupiers
map deposited at NTA					
1029(2).1c (cont'd)	Area (Ha): Area (m2): Description: County: Address:	0.01089 108.9 Commercial Dublin Swords Veterinary Hospital, Milton Fields, Pinnockhill, Swords, Co. Dublin, K67 YX67			Ms. Maire Ui Scanaill, 'Ceim Dearg', Miltonsfields, Swords, Co. Dublin
1029(3).1i	Area (Ha): Area (m2): Description: County: Address:	0.00079 7.9 Community Dublin Swords Veterinary Hospital, Milton Fields, Pinnockhill, Swords, Co. Dublin, K67 YX67	Fingal County Council, County Hall, Main Street, Swords, Co. Dublin, K67 X8Y2  Mr. Conor O'Scanaill, 'Ceim Dearg', Miltonsfields, Swords, Co. Dublin	None	Devonmill Ltd., 31 Northwood Court, Northwood Park, Santry, Dublin 9  Mr. Conor O'Scanaill, 'Ceim Dearg', Miltonsfields, Swords, Co. Dublin

### **Lands Being Permanently Acquired**

Number on	Quantity,	Description, and situation of land	Owners or Reputed Owners	Lessees or Reputed Lessees	Occupiers
map deposited at NTA					
1029(3).1i	Area (Ha):	0.00079	Mrs. Maureen O'Scanaill,		Mr. David Daly,
(cont'd)	Area (m2):	7.9	Ceim Dearg',		Estuary House,
	Description:	Community	Miltonsfields,		New Street,
	County:	Dublin	Swords,		Malahide,
	Address:	Swords Veterinary Hospital, Milton	Co. Dublin		Co. Dublin,
		Fields, Pinnockhill, Swords, Co.			K36 KH32
		Dublin, K67 YX67			
					Ms. Maire Ui Scanaill, 'Ceim Dearg', Miltonsfields, Swords, Co. Dublin
1030(1).1i	Area (Ha):	0.06818	Fingal County Council,	None	Mr. Conor O'Scanaill,
	Area (m2):	681.8	County Hall,		'Ceim Dearg',
	Description:	Community	Main Street,		Miltonsfields,
	County:	Dublin	Swords,		Swords,
	Address:	Access to O'Scanaill Veterinary and	Co. Dublin,		Co. Dublin
		Ceim Dearg, Miltonsfields, Swords,	K67 X8Y2		
		Co. Dublin			

### **Lands Being Permanently Acquired**

Number on	Quantity,	Description, and situation of land	Owners or Reputed Owners	Lessees or Reputed Lessees	Occupiers
map deposited at NTA					
1030(1).1i	Area (Ha):	0.06818	Mr. Conor McGreevy,		Mrs. Maureen O'Scanaill,
(cont'd)	Area (m2):	681.8	Clonaloney,		Ceim Dearg',
	Description:	Community	223 Mount Prospect Avenue,		Miltonsfields,
	County:	Dublin	Dublin 3,		Swords,
	Address:	Access to O'Scanaill Veterinary and	D03DX04		Co. Dublin
		Ceim Dearg, Miltonsfields, Swords,			
		Co. Dublin			
			Mr. Conor O'Scanaill,		Ms. Maire Ui Scanaill,
			'Ceim Dearg',		'Ceim Dearg',
			Miltonsfields,		Miltonsfields,
			Swords,		Swords,
			Co. Dublin		Co. Dublin
			Mr. Darren Taylor,		
			Spion Kop,		
			Dungriffen Villas,		
			Howth,		
			Co. Dublin		
			Co. Dublin		

### **Lands Being Permanently Acquired**

Number on	Quantity,	Description, and situation of land	Owners or Reputed Owners	Lessees or Reputed Lessees	Occupiers
map					
deposited at					
NTA					
1030(1).1i	Area (Ha):	0.06818	Mr. Hugh McGreevy,		
(cont'd)	Area (m2):	681.8	Clonaloney,		
	Description:	Community	223 Mount Prospect Avenue,		
	County:	Dublin	Dublin 3,		
	Address:	Access to O'Scanaill Veterinary and	D03DX04		
		Ceim Dearg, Miltonsfields, Swords,			
		Co. Dublin			
			Mr. Matthew Taylor,		
			Spion Kop,		
			Dungriffen Villas,		
			Howth,		
			Co. Dublin		
			M. P. C.		
			Mr. Peter McGreevy,		
			South Hill,		
			Sutton,		
			Dublin 13		

### **Lands Being Permanently Acquired**

Number on		Description, and situation of land	Owners or Reputed Owners	Lessees or Reputed Lessees	Occupiers
map	Quantity,	Description, and stead on or land	Owners of Reputeu Owners	Lessees of Reputed Lessees	Occupiers
deposited at					
NTA					
1030(1).1i	Area (Ha):	0.06818	Mr. Robert McGreevy,		
(cont'd)	Area (m2):	681.8	South Hill,		
	Description:	Community	Sutton,		
	County:	Dublin	Dublin 13		
	Address:	Access to O'Scanaill Veterinary and			
		Ceim Dearg, Miltonsfields, Swords,			
		Co. Dublin			
			Mrs. Maureen O'Scanaill,		
			Ceim Dearg',		
			Miltonsfields,		
			Swords,		
			Co. Dublin		
			\ \ \ \ \ \ \ \ \ \ \ \ \ \ \ \ \ \ \		
			Ms. Ciara McGreevy,		
			Clonaloney,		
			223 Mount Prospect Avenue,		
			Dublin 3,		
			D03DX04		

### **Lands Being Permanently Acquired**

Number on	Quantity,	Description, and situation of land	Owners or Reputed Owners	Lessees or Reputed Lessees	Occupiers
map					
deposited at					
NTA					
1030(1).1i	Area (Ha):	0.06818	Ms. Ellen McGreevy,		
(cont'd)	Area (m2):	681.8	Clonaloney,		
	Description:	Community	223 Mount Prospect Avenue,		
	County:	Dublin	Dublin 3,		
	Address:	Access to O'Scanaill Veterinary and	D03DX04		
		Ceim Dearg, Miltonsfields, Swords,			
		Co. Dublin			
			Ms. Emma McGreevy,		
			South Hill,		
			Sutton,		
			Dublin 13		
			Ms. Maire Ui Scanaill,		
			'Ceim Dearg',		
			Miltonsfields,		
			Swords,		
			Co. Dublin		

## **Lands Being Permanently Acquired**

Number on	Quantity,	Description, and situation of land	Owners or Reputed Owners	Lessees or Reputed Lessees	Occupiers
map deposited at NTA					
1031(1).1i	Area (Ha): Area (m2): Description: County: Address:	0.00237 23.7 Community Dublin Ground at junction of Dublin Road and Pinnock Hill Roundabout, Miltonsfields, Swords, Co. Dublin	Fingal County Council, County Hall, Main Street, Swords, Co. Dublin, K67 X8Y2  Lidl Ireland GMBH, Lidl Head Office, Main Road, Tallaght, Dublin 24, D24PW6K	None	Owner(s)  Fingal County Council, County Hall, Main Street, Swords, Co. Dublin, K67 X8Y2
1032(1).1c	Area (Ha): Area (m2): Description: County: Address:	0.00689 68.9 Commercial Dublin Grass verge at R132 Swords Road, Co. Dublin	Fingal County Council, County Hall, Main Street, Swords, Co. Dublin, K67 X8Y2	None	DAA Public Limited Company, Three The Green, Dublin Airport Central, Dublin Airport, Swords, Co. Dublin, K67 X4X5

### **Lands Being Permanently Acquired**

Number on map	Quantity,	Description, and situation of land	Owners or Reputed Owners	Lessees or Reputed Lessees	Occupiers
deposited at NTA					
1033(1).1c	Area (Ha): Area (m2): Description: County: Address:	0.01211 121.1 Commercial Dublin Plot to west of R132, Swords Road, Co. Dublin	DAA Public Limited Company, Three The Green, Dublin Airport Central, Dublin Airport, Swords, Co. Dublin, K67 X4X5  Devonton Ltd., c/o Aisling Hall, 23 Redleaf Business Park, Turvey Avenue, Donabate, Co. Dublin, K36CC03  Fingal County Council, County Hall,	None	Owner(s)
			Main Street, Swords, Co. Dublin, K67 X8Y2		

# **Lands Being Permanently Acquired**

Number on	Quantity,	Description, and situation of land	Owners or Reputed Owners	Lessees or Reputed Lessees	Occupiers
map deposited at NTA					
1034(2).1c	Area (Ha): Area (m2): Description: County: Address:	0.00335 33.5 Commercial Dublin Airport car park and path, Swords Road, Co. Dublin	DAA Public Limited Company, Three The Green, Dublin Airport Central, Dublin Airport, Swords, Co. Dublin, K67 X4X5	None	Fingal County Council, County Hall, Main Street, Swords, Co. Dublin, K67 X8Y2
1035(1).1c	Area (Ha): Area (m2): Description: County: Address:	0.00540 54.0 Commercial Dublin Pavement to front of Kealy's of Cloghran, Swords Road, Co. Dublin	Kealy's of Cloghran, Swords Road, Cloghran, Swords, Dublin  Trendridge Limited, c/o Alison Kealy, Kealy's Pub, Old Airport Road, Cloghran, Swords, Dublin, K67P957	None	Fingal County Council, County Hall, Main Street, Swords, Co. Dublin, K67 X8Y2

## **Lands Being Permanently Acquired**

Number on	Quantity,	Description, and situation of land	Owners or Reputed Owners	<b>Lessees or Reputed Lessees</b>	Occupiers
map deposited at NTA					
1036(1).1d	Area (Ha): Area (m2): Description: County: Address:	0.00779 77.9 House Garden Dublin Corballis, Cloghran, Co. Dublin	Mr. Ciaran Crosbie, Corballis, Cloghran, Co. Dublin	None	Owner(s)
			Ms. Mary Crosbie, Corballis, Cloghran, Co. Dublin		Fingal County Council, County Hall, Main Street, Swords, Co. Dublin, K67 X8Y2
			Ms. Una Crosbie, Corballis, Cloghran, Co. Dublin		

# **Lands Being Permanently Acquired**

Number on		Description, and situation of land	Owners or Reputed Owners	Lessees or Reputed Lessees	Occupiers
map deposited at					
NTA		I			
1036(1).1d	Area (Ha):	0.00779	The Estate of Bridget Catherine		
(cont'd)	Area (m2):	77.9	Crosbie, deceased,		
	Description:	House Garden	c/o Una Crosbie,		
	County:	Dublin	Corballis,		
	Address:	Corballis, Cloghran, Co. Dublin	Cloghran,		
			Co. Dublin		
1037(1).1c	Area (Ha):	0.00276	DAA Public Limited Company,	None	Fingal County Council,
	Area (m2):	27.6	Three The Green,		County Hall,
	Description:	Commercial	Dublin Airport Central,		Main Street,
	County:	Dublin	Dublin Airport,		Swords,
	Address:	Plot to west of R132, Swords Road,	Swords,		Co. Dublin,
		Co. Dublin	Co. Dublin,		K67 X8Y2
			K67 X4X5		
			Devonton Ltd.,		
			c/o Aisling Hall,		
			23 Redleaf Business Park,		
			Turvey Avenue,		
			Donabate,		
			Co. Dublin,		
			K36CC03		

## **Lands Being Permanently Acquired**

Number on map deposited at NTA	Quantity,	Description, and situation of land	Owners or Reputed Owners	Lessees or Reputed Lessees	Occupiers
1038(1).1d	Area (Ha): Area (m2): Description: County: Address:	0.00796 79.6 House Garden Dublin San Antoine and Tig Mór, Swords Road, Corballis, Co. Dublin	Mr. Patrick Devoy, The Cottage, Irishtown, Lusk, Co. Dublin  Ms. Elaine Devoy, The Cottage, Irishtown, Lusk, Co. Dublin  The Personal Representatives in the Estate of Brigid Devoy, deceased, c/o San Antoine, Corballis, Cloghran, Swords, Co. Dublin	None	Fingal County Council, County Hall, Main Street, Swords, Co. Dublin, K67 X8Y2  Mad4tales, Irishtown, Lusk, Co. Dublin, K45VN53  The Occupier, Airport Bed & Breakfast, Tig Mor, Swords Road, Corballis, Swords, Co. Dublin, K67E634

## **Lands Being Permanently Acquired**

Number on map		Description, and situation of land	Owners or Reputed Owners	Lessees or Reputed Lessees	Occupiers
deposited at NTA					
1038(1).1d	Area (Ha):	0.00796			The Occupier,
(cont'd)	Area (m2):	79.6			San Antoine,
	Description:	House Garden			Corballis,
	County:	Dublin			Cloghran,
	Address:	San Antoine and Tig Mór, Swords			Swords,
		Road, Corballis, Co. Dublin			Co. Dublin,
					K67 RW02
					The Occupier,
					Tig Mor,
					Swords Road,
					Corballis,
					Swords,
					Co. Dublin,
					K67E634
					The Personal Representatives
					in the Estate of Brigid Devoy,
					deceased,
					c/o San Antoine,
					Corballis,
					Cloghran,
					Swords,
					Co. Dublin

# **Lands Being Permanently Acquired**

Number on	Quantity,	Description, and situation of land	Owners or Reputed Owners	Lessees or Reputed Lessees	Occupiers
map deposited at NTA					
1039(1).1d	Area (Ha): Area (m2): Description: County: Address:	0.00372 37.2 House Garden Dublin Cloghran Guest House, Swords Road, Corballis, Swords, Co. Dublin, K67EA03	Mr. Matthew Smith (Junior), 32B Markievicz House, Pearse Street, Dublin 2	None	Owner(s)
			Mr. Patrick Devoy, The Cottage, Irishtown, Lusk, Co. Dublin		Fingal County Council, County Hall, Main Street, Swords, Co. Dublin, K67 X8Y2  The Occupier, Cloghran Guest House, Swords Road, Corballis, Swords, Dublin, K67EA03

# **Lands Being Permanently Acquired**

Number on		Description, and situation of land	Owners or Reputed Owners	Lessees or Reputed Lessees	Occupiers
map deposited at NTA					
1040(1).1d	Area (Ha): Area (m2): Description: County: Address:	0.00354 35.4 House Garden Dublin Lowlands', 2, Swords Road, Corballis, Cloghran, Swords, Co. Dublin	Mr. Sean Smith, Lowlands, 2 Swords Road, Corballis, Cloghran, Co. Dublin	None	Owner(s)  Fingal County Council, County Hall, Main Street, Swords, Co. Dublin, K67 X8Y2
1041(1).1d	Area (Ha): Area (m2): Description: County: Address:	0.00264 26.4 House Garden Dublin 1 Swords Road, Corballis, Swords, Co. Dublin, K67H0F4	DAA Public Limited Company, Three The Green, Dublin Airport Central, Dublin Airport, Swords, Co. Dublin, K67 X4X5	None	Fingal County Council, County Hall, Main Street, Swords, Co. Dublin, K67 X8Y2

## **Lands Being Permanently Acquired**

<b>C</b>	Description, and situation of land	Owners or Reputed Owners	Lessees or Reputed Lessees	Occupiers
Area (Ha):	0.00264	FBRBL,		The Occupier,
Area (m2):	26.4	Athlone Road,		1 Swords Road,
Description:	House Garden	Roscommon,		Corballis,
County:	Dublin	Co. Roscommon		Swords,
Address:	1 Swords Road, Corballis, Swords,			Co. Dublin,
	Co. Dublin, K67H0F4			K67H0F4
Area (Ha):	0.00246	DAA Public Limited Company,	None	Fingal County Council,
Area (m2):	24.6	Three The Green,		County Hall,
Description:	House Garden	Dublin Airport Central,		Main Street,
County:	Dublin	Dublin Airport,		Swords,
Address:	1 Swords Road, Corballis, Swords,	Swords,		Co. Dublin,
	Co. Dublin, K67H0F4	Co. Dublin,		K67 X8Y2
		K67 X4X5		
		FBRBL,		The Occupier,
		Athlone Road,		1 Swords Road,
		Roscommon,		Corballis,
		Co. Roscommon		Swords,
				Co. Dublin,
				K67H0F4
1	Area (m2): Description: County: Address:  Area (Ha): Area (m2): Description: County:	Area (m2):  Description: County: Address:  Dublin  1 Swords Road, Corballis, Swords, Co. Dublin, K67H0F4  Area (Ha): Area (m2): Description: County: Address:  Dublin  Lour Garden  Dublin	Area (m2): Description: County: Address: Dublin Address: Dublin Area (Ha): Area (m2): Description:  Outhin, K67H0F4  Area (Ha): Area (m2): Description: County: Dublin Area (m2): Description: County: Dublin Address: Description: County: Address: Dublin Dublin Dublin Area (M2): Description: County: Address: Dublin Area (M3): Area (M4): Area (M2): Description: County: Area (M2): Description: County: Address: Dublin Arport Central, Dublin Airport, Swords, Co. Dublin, K67 X4X5  FBRBL, Athlone Road, Roscommon,	Area (m2): Description: County: Address: Dublin Co. Dublin, K67H0F4  Area (m2): Description: Address:  DaA Public Limited Company, Three The Green, Dublin Airport Central, Dublin Airport, Swords, Co. Dublin, K67H0F4  Dublin Airport, Swords, Co. Dublin, K67H0F4  Area (m2): Description: County: Dublin County: Address: Description: County: Address: Dublin Co. Dublin, K67H0F4  Athlone Road, Roscommon  None  None  Fire The Green, Dublin Airport Central, Dublin Airport, Swords, Co. Dublin, K67 X4X5  FBRBL, Athlone Road, Roscommon,

# **Lands Being Permanently Acquired**

Number on		Description, and situation of land	Owners or Reputed Owners	Lessees or Reputed Lessees	Occupiers
map deposited at NTA					
1042(1).1c	Area (Ha): Area (m2): Description: County: Address:	0.00455 45.5 Commercial Dublin Property at Airport, Swords Road, Co. Dublin	DAA Public Limited Company, Three The Green, Dublin Airport Central, Dublin Airport, Swords, Co. Dublin, K67 X4X5	None	Ervia, Webworks, Eglinton Street, Cork, T12YHR3  Fingal County Council, County Hall, Main Street, Swords, Co. Dublin, K67 X8Y2
1043(1).1b	Area (Ha): Area (m2): Description: County: Address:	0.00720 72.0 Agriculture Dublin Lands adjacent to entrance to Dardistown Cemetery, Swords Road, Co. Dublin	DAA Public Limited Company, Three The Green, Dublin Airport Central, Dublin Airport, Swords, Co. Dublin, K67 X4X5	None	Owner(s)

## **Lands Being Permanently Acquired**

Number on map deposited at NTA	Quantity,	Description, and situation of land	Owners or Reputed Owners	Lessees or Reputed Lessees	Occupiers
1043(1).1b	Area (Ha):	0.00720	Dublin Cemeteries Committee,		Fingal County Council,
(cont'd)	Area (m2):	72.0	Glasnevin Cemetery,		County Hall,
	Description:	Agriculture	Finglas Road,		Main Street,
	County:	Dublin	Dublin 11		Swords,
	Address:	Lands adjacent to entrance to			Co. Dublin,
		Dardistown Cemetery, Swords Road,			K67 X8Y2
		Co. Dublin			
1044(1).1i	Area (Ha):	0.00463	Dublin Cemeteries Committee,	None	Owner(s)
	Area (m2):	46.3	Glasnevin Cemetery,		
	Description:	Community	Finglas Road,		
	County:	Dublin	Dublin 11		
	Address:	Land at Entrance to Dardistown			
		Cemetery, Dardistown, Co. Dublin			
1045(1).1c	Area (Ha):	0.00802	Castro Cross Limited,	None	Owner(s)
	Area (m2):	80.2	c/o Niall Kavanagh,		
	Description:	Commercial	Cambridge,		
	County:	Dublin	18 Pembroke Park,		
	Address:	Land in front of Collinstown Cross	Ballsbridge,		
		Industrial Estate, Swords Road,	Dublin 4,		
		Dardistown, Co. Dublin	D04Y5Y8		

## **Lands Being Permanently Acquired**

Number on	Quantity,	Description, and situation of land	Owners or Reputed Owners	Lessees or Reputed Lessees	Occupiers
map deposited at NTA					
1045(1).1c (cont'd)	Area (Ha): Area (m2): Description: County: Address:	0.00802 80.2 Commercial Dublin Land in front of Collinstown Cross Industrial Estate, Swords Road, Dardistown, Co. Dublin	Mr. Brendan Coakley, Collinstown Cross Industrial Estate, Cloghran, Co. Dublin  Mr. Colm Menton, Cambridge, 18 Herbert Park, Ballsbridge, Dublin 4  Mr. Kevin Menton,		Fingal County Council, County Hall, Main Street, Swords, Co. Dublin, K67 X8Y2
			Collinstown Cross Industrial Estate, Cloghran, Co. Dublin		

## **Lands Being Permanently Acquired**

Number on map deposited at NTA	Quantity,	Description, and situation of land	Owners or Reputed Owners	Lessees or Reputed Lessees	Occupiers
1045(1).1c	Area (Ha):	0.00802	Mr. Malachy Menton,		
(cont'd)	Area (m2):	80.2	32 Offington awn,		
	Description:	Commercial	Howth Demesne,		
	County:	Dublin	Dublin 13		
	Address:	Land in front of Collinstown Cross			
		Industrial Estate, Swords Road,			
		Dardistown, Co. Dublin			
1046(1).1d	Area (Ha):	0.00014	Mr. Stephen Gueret,	None	Owner(s)
	Area (m2):	1.4	The Thatch Cottage,		
	Description:	House Garden	Swords Road,		
	County:	Dublin	Cloghran,		
	Address:	The Thatch Cottage, Swords Road,	Swords,		
		Cloghran, Swords, Co. Dublin, K67	Co. Dublin,		
		R8H3	K67 R8H3		
			Ms. Tara Brown,		
			The Thatch Cottage,		
			Swords Road,		
			Cloghran,		
			Swords,		
			Co. Dublin,		
			K67 R8H3		

# **Lands Being Permanently Acquired**

Number on	1	Description, and situation of land	Owners or Reputed Owners	Lessees or Reputed Lessees	-
map deposited at NTA					
1047(1).1c	Area (Ha): Area (m2): Description: County: Address:	0.00371 37.1 Commercial Dublin Entrance to JJ Gillian site and grass area, Swords Road, Cloghran, Swords, Co. Dublin	JJ Gillan & Co. Ltd., Collinstown Cross, Airport Road, Cloghran, Co. Dublin	Airport Motors Holdings Ltd., Fleet Craft, Swords Road, Cloghran, Swords, Co. Dublin, K67 C5F3	Owner(s)  JCDecaux Ireland Ltd., 6 Sandyford Park, Burton Hall Road, Leopardstown, Dublin 18, D18R2K3
1048(1).1c	Area (Ha): Area (m2): Description: County: Address:	0.01693 169.3 Commercial Dublin Paddy Shanahan Cars, Cloghran, Co. Dublin	JJ Gillan & Co. Ltd., Collinstown Cross, Airport Road, Cloghran, Co. Dublin	Owner(s)	Lessee(s)

# **Lands Being Permanently Acquired**

Number on	Quantity,	Description, and situation of land	Owners or Reputed Owners	Lessees or Reputed Lessees	Occupiers
map					
deposited at					
NTA					
1048(1).1c	Area (Ha):	0.01693		Airport Motors Holdings	Paddy Shanahan Cars,
(cont'd)	Area (m2):	169.3		Ltd.,	Swords Road,
	Description:	Commercial		Fleet Craft,	Cloghran,
	County:	Dublin		Swords Road,	Swords,
	Address:	Paddy Shanahan Cars, Cloghran, Co.		Cloghran,	Co. Dublin,
		Dublin		Swords,	K67C5F3
				Co. Dublin,	
				K67 C5F3	
1040(1) 1-	A man (IIIn).	0.03620	Eineal County Council	None	DAA Public Limited
1049(1).1c	Area (Ha):	362.0	Fingal County Council,	None	
	Area (m2):		County Hall, Main Street,		Company,
	Description:	Commercial	, and the second		Three The Green,
	County:	Dublin Con Park Con Park	Swords,		Dublin Airport Central,
	Address:	Land at entrance to Car Park, Swords	Co. Dublin,		Dublin Airport,
		Road, Cloghran, Swords, Co. Dublin	K67 X8Y2		Swords,
					Co. Dublin,
					K67 X4X5
			Leycett Ltd.,		Electricity Supply Board,
			12 Northbrook Road,		ESB Head Office,
			Ranelagh,		27 Fitzwilliam Street Lower,
			Dublin 6		Dublin 2,
					D02KT92

## **Lands Being Permanently Acquired**

Number on	Quantity,	Description, and situation of land	Owners or Reputed Owners	Lessees or Reputed Lessees	Occupiers
map					
deposited at					
NTA					
1049(1).1c	Area (Ha):	0.03620	Mr. Gerard Gannon,		JCDecaux Ireland Ltd.,
(cont'd)	Area (m2):	362.0	Gannon Properties,		6 Sandyford Park,
	Description:	Commercial	Kinvara House,		Burton Hall Road,
	County:	Dublin	52 Northumberland Road,		Leopardstown,
	Address:	Land at entrance to Car Park, Swords	Dublin 4,		Dublin 18,
		Road, Cloghran, Swords, Co. Dublin	D04 A665		D18R2K3
1050(1).1d	Area (Ha): Area (m2): Description: County: Address:	0.00029 2.9 House Garden Dublin Land adjoining Dardistown House, Swords Road, Dardistown, Co. Dublin	Dublin Cemeteries Committee, Glasnevin Cemetery, Finglas Road, Dublin 11	None	Owner(s)
			Mr. George McCullough, Dardistown House, Collinstown Cross, Swords, Co. Dublin, K67 XD74		Electricity Supply Board, ESB Head Office, 27 Fitzwilliam Street Lower, Dublin 2, D02KT92

## **Lands Being Permanently Acquired**

Number on map deposited at NTA		Description, and situation of land	Owners or Reputed Owners	Lessees or Reputed Lessees	Occupiers
1050(1).1d	Area (Ha):	0.00029	Ms. Bernadette Barker,		
(cont'd)	Area (m2):	2.9	Derryloam,		
	Description:	House Garden	Swords Road,		
	County:	Dublin	Swords,		
	Address:	Land adjoining Dardistown House,	Co. Dublin,		
		Swords Road, Dardistown, Co.	K67 YD42		
		Dublin			
1050(2).1d	Area (Ha):	0.00107	Dublin Cemeteries Committee,	None	Owner(s)
	Area (m2):	10.7	Glasnevin Cemetery,		
	Description:	House Garden	Finglas Road,		
	County:	Dublin	Dublin 11		
	Address:	Land adjoining Dardistown House,			
		Swords Road, Dardistown, Co.			
		Dublin			
			Mr. George McCullough,		Electricity Supply Board,
			Dardistown House,		ESB Head Office,
			Collinstown Cross,		27 Fitzwilliam Street Lower,
			Swords,		Dublin 2,
			Co. Dublin,		D02KT92
			K67 XD74		

# **Lands Being Permanently Acquired**

Number on	Quantity,	Description, and situation of land	Owners or Reputed Owners	Lessees or Reputed Lessees	Occupiers
map deposited at NTA					
1050(2).1d	Area (Ha):	0.00107	Ms. Bernadette Barker,		
(cont'd)	Area (m2):	10.7	Derryloam,		
	Description:	House Garden	Swords Road,		
	County:	Dublin	Swords,		
	Address:	Land adjoining Dardistown House,	Co. Dublin,		
		Swords Road, Dardistown, Co.	K67 YD42		
		Dublin			
1051(1).1d	Area (Ha):	0.00084	Mr. Declan Barker,	None	Owner(s)
	Area (m2):	8.4	Derryolam,		
	Description:	House Garden	Swords Road,		
	County:	Dublin	Swords,		
	Address:	Land at Derryolam, Swords Road,	Co. Dublin,		
		Swords, Co. Dublin, K67 YD42	K67YD42		
			Ms. Bernadette Barker,		
			Derryloam,		
			Swords Road,		
			Swords,		
			Co. Dublin,		
			K67 YD42		

## **Lands Being Permanently Acquired**

Number on map deposited at NTA	Quantity,	Description, and situation of land	Owners or Reputed Owners	Lessees or Reputed Lessees	Occupiers
1052(1).1a	Area (Ha): Area (m2): Description: County: Address:	0.00120 12.0 Access Road Dublin Lands at Collinstown Cross, Swords Road, Cloghran, Co. Dublin	DAA Public Limited Company, Three The Green, Dublin Airport Central, Dublin Airport, Swords, Co. Dublin, K67 X4X5  Fingal County Council, County Hall, Main Street, Swords, Co. Dublin, K67 X8Y2	None	Ervia, Colvill House, 24-26 Talbot Street, Dublin 1, D01NP86
1052(2).1a	Area (Ha): Area (m2): Description: County: Address:	0.00221 22.1 Access Road Dublin Lands at Collinstown Cross, Swords Road, Cloghran, Co. Dublin	DAA Public Limited Company, Three The Green, Dublin Airport Central, Dublin Airport, Swords, Co. Dublin, K67 X4X5	None	Owner(s)

## **Lands Being Permanently Acquired**

Number on	Quantity,	Description, and situation of land	Owners or Reputed Owners	Lessees or Reputed Lessees	Occupiers
map					
deposited at					
NTA					
1052(2).1a	Area (Ha):	0.00221	Fingal County Council,		Ervia,
(cont'd)	Area (m2):	22.1	County Hall,		Colvill House,
	Description:	Access Road	Main Street,		24-26 Talbot Street,
	County:	Dublin	Swords,		Dublin 1,
	Address:	Lands at Collinstown Cross, Swords	Co. Dublin,		D01NP86
		Road, Cloghran, Co. Dublin	K67 X8Y2		
1052(3).1c	Area (Ha):	0.05488	DAA Public Limited Company,	None	Owner(s)
	Area (m2):	548.8	Three The Green,		
	Description:	Commercial	Dublin Airport Central,		
	County:	Dublin	Dublin Airport,		
	Address:	Lands at Collinstown Cross, Swords	Swords,		
		Road, Cloghran, Co. Dublin	Co. Dublin,		
			K67 X4X5		
			Fingal County Council,		Ervia,
			County Hall,		Colvill House,
			Main Street,		24-26 Talbot Street,
			Swords,		Dublin 1,
			Co. Dublin,		D01NP86
			K67 X8Y2		DOTTALOU
			NU/ A012		

# **Lands Being Permanently Acquired**

Number on	1	Description, and situation of land	Owners or Reputed Owners	Lessees or Reputed Lessees	
map deposited at NTA					
1052(4).1c	Area (Ha): Area (m2): Description: County: Address:	0.00375 37.5 Commercial Dublin Lands at Collinstown Cross, Swords Road, Cloghran, Co. Dublin	DAA Public Limited Company, Three The Green, Dublin Airport Central, Dublin Airport, Swords, Co. Dublin, K67 X4X5  Fingal County Council, County Hall, Main Street, Swords, Co. Dublin, K67 X8Y2	None	Owner(s)  Ervia, Colvill House, 24-26 Talbot Street, Dublin 1, D01NP86
1052(5).1i	Area (Ha): Area (m2): Description: County: Address:	0.02543 254.3 Community Dublin Lands at Collinstown Cross, Swords Road, Cloghran, Co. Dublin	DAA Public Limited Company, Three The Green, Dublin Airport Central, Dublin Airport, Swords, Co. Dublin, K67 X4X5	None	Owner(s)

## **Lands Being Permanently Acquired**

Number on map deposited at NTA	Quantity,	Description, and situation of land	Owners or Reputed Owners	Lessees or Reputed Lessees	Occupiers
1052(5).1i (cont'd)	Area (Ha): Area (m2): Description: County: Address:	0.02543 254.3 Community Dublin Lands at Collinstown Cross, Swords Road, Cloghran, Co. Dublin	Fingal County Council, County Hall, Main Street, Swords, Co. Dublin, K67 X8Y2		Ervia, Colvill House, 24-26 Talbot Street, Dublin 1, D01NP86
1052(6).1i	Area (Ha): Area (m2): Description: County: Address:	0.00645 64.5 Community Dublin Lands at Collinstown Cross, Swords Road, Cloghran, Co. Dublin	DAA Public Limited Company, Three The Green, Dublin Airport Central, Dublin Airport, Swords, Co. Dublin, K67 X4X5  Fingal County Council, County Hall, Main Street, Swords, Co. Dublin, K67 X8Y2	None	Ervia, Colvill House, 24-26 Talbot Street, Dublin 1, D01NP86

## **Lands Being Permanently Acquired**

Number on map deposited at NTA	Quantity,	Description, and situation of land	Owners or Reputed Owners	Lessees or Reputed Lessees	Occupiers
1053(1).1a	Area (Ha): Area (m2): Description: County: Address:	0.04358 435.8 Access Road Dublin Plot to east of R132 Dublin Rd., Cloghran, Co. Dublin	Fingal County Council, County Hall, Main Street, Swords, Co. Dublin, K67 X8Y2	The Coach Ltd., c/o Hugh Curran, College House, Rock Road, Blackrock, Co. Dublin, A94F9X9	Owner(s)
			Mr. Kenneth O'Carroll, 174 Glasnevin Avenue, Dublin 11, D11H2W2		Lessee(s)
			Onwec Ltd., 29 Earlsfort Terrace, Dublin 2, D02AY28		DAA Public Limited Company, Three The Green, Dublin Airport Central, Dublin Airport, Swords, Co. Dublin, K67 X4X5

# **Lands Being Permanently Acquired**

Number on	Quantity,	Description, and situation of land	Owners or Reputed Owners	Lessees or Reputed Lessees	Occupiers
map deposited at NTA					
1053(1).1a (cont'd)	Area (Ha): Area (m2):	0.04358 435.8			McMonagle Stone, Swords Road,
(cont a)	Description:	Access Road			Cloghran,
	County: Address:	Dublin Plot to east of R132 Dublin Rd., Cloghran, Co. Dublin			Swords, Dublin, K67FK80
					Ulster Bank Ireland DAC, Ulster Bank Head Office, Block B, Central Park, Leopardstown, Dublin 18, D18 N153
1055(1).1i	Area (Ha): Area (m2): Description: County: Address:	0.00107 10.7 Community Dublin Open Space on East Side of R132 Swords Road, Co. Dublin	Glen Dimplex Europe Holdings Ltd., Airport Road, Cloghran, Co. Dublin, K67VE08	Glen Dimplex Ireland Unlimited Company, Airport Road, Cloghran, Co. Dublin, K67DT89	Fingal County Council, County Hall, Main Street, Swords, Co. Dublin, K67 X8Y2

## **Lands Being Permanently Acquired**

Number on	Quantity,	Description, and situation of land	Owners or Reputed Owners	<b>Lessees or Reputed Lessees</b>	Occupiers
map deposited at NTA					
1055(1).1i (cont'd)	Area (Ha): Area (m2): Description: County: Address:	0.00107 10.7 Community Dublin Open Space on East Side of R132 Swords Road, Co. Dublin			JCDecaux Ireland Ltd., 6 Sandyford Park, Burton Hall Road, Leopardstown, Dublin 18, D18R2K3
1056(1).1c	Area (Ha): Area (m2): Description: County: Address:	0.00078 7.8 Commercial Dublin Yard at Altrad Generation Hire & Sale, Swords Road, Co. Dublin	Hertz, Head Office, Wexford Town, Co. Wexford  Menapia Car Hire Unlimited Company, Ferrybank, Co. Wexford	None	Altrad Generation Hire & Sales Solutions Ireland Ltd, Killeen Road Depot, Killeen Road, Dublin 12, D12 AC04  Fingal County Council, County Hall, Main Street, Swords, Co. Dublin, K67 X8Y2

## **Lands Being Permanently Acquired**

Number on		Description, and situation of land	Owners or Reputed Owners	Lessees or Reputed Lessees	Occupiers
map deposited at NTA	.,	• /			
1056(2).1c	Area (Ha): Area (m2): Description: County: Address:	0.00028 2.8 Commercial Dublin Yard at Altrad Generation Hire & Sale, Swords Road, Co. Dublin	Hertz, Head Office, Wexford Town, Co. Wexford  Menapia Car Hire Unlimited Company, Ferrybank, Co. Wexford	None	Altrad Generation Hire & Sales Solutions Ireland Ltd, Killeen Road Depot, Killeen Road, Dublin 12, D12 AC04  Fingal County Council, County Hall, Main Street, Swords, Co. Dublin, K67 X8Y2
1057(1).1c	Area (Ha): Area (m2): Description: County: Address:	0.01577 157.7 Commercial Dublin North Ring Business Park, Swords Road, Dublin 9	Onyx Ireland 2022 Propco 1 Ltd., 1-2 Victoria Buildings, Haddington Road, Dublin 4	DSV Solutions Ltd., Rowan Tree Road, Naas Enterprise Park, Naas, Co. Kildare	Owner(s)

# **Lands Being Permanently Acquired**

Number on map deposited at NTA	Quantity,	Description, and situation of land	Owners or Reputed Owners	Lessees or Reputed Lessees	Occupiers
1057(1).1c (cont'd)	Area (Ha): Area (m2): Description: County: Address:	0.01577 157.7 Commercial Dublin North Ring Business Park, Swords Road, Dublin 9			Lessee(s)
1058(1).1i	Area (Ha): Area (m2): Description: County: Address:	0.01722 172.2 Community Dublin East side of R132 Swords Road, Co. Dublin	Fingal County Council, County Hall, Main Street, Swords, Co. Dublin, K67 X8Y2  Glen Dimplex Europe Holdings Ltd., Airport Road, Cloghran, Co. Dublin, K67VE08	Glen Dimplex Ireland Unlimited Company, Airport Road, Cloghran, Co. Dublin, K67DT89	Owner(s)  Lessee(s)

## **Lands Being Permanently Acquired**

Number on		Description, and situation of land	Owners or Reputed Owners	Lessees or Reputed Lessees	Occupiers
	Quantity,	Description, and situation of fand	Owners of Reputed Owners	Lessees of Reputeu Lessees	Occupiers
map deposited at					
NTA					
1058(1).1i (cont'd)	Area (Ha): Area (m2): Description: County: Address:	0.01722 172.2 Community Dublin East side of R132 Swords Road, Co. Dublin			Electricity Supply Board, ESB Head Office, 27 Fitzwilliam Street Lower, Dublin 2, D02KT92
1059(1).1c	Area (Ha): Area (m2): Description: County: Address:	0.00579 57.9 Commercial Dublin East side of R132 Swords Road, outside Altrad (Santry Hire & Sales), Co. Dublin	Glen Dimplex Europe Holdings Ltd., Airport Road, Cloghran, Co. Dublin, K67VE08  Menapia Car Hire Unlimited Company, Ferrybank, Co. Wexford	Glen Dimplex Ireland Unlimited Company, Airport Road, Cloghran, Co. Dublin, K67DT89	Fingal County Council, County Hall, Main Street, Swords, Co. Dublin, K67 X8Y2

## **Lands Being Permanently Acquired**

Number on	Quantity,	Description, and situation of land	Owners or Reputed Owners	Lessees or Reputed Lessees	Occupiers
map deposited at NTA					
1060(1).1c	Area (Ha): Area (m2): Description: County: Address:	0.00058 5.8 Commercial Dublin Lands at entrance to Harris Park, Swords Road, Dublin 9	A.A.I.P. Management Company Ltd, c/o Mercury Consulting, 3rd Floor Riverfront, Howleys Quay, Limerick  Fingal County Council, County Hall, Main Street, Swords, Co. Dublin, K67 X8Y2  Isuzu Ireland Unlimited Company, C/O Harris Real Estate Holdings Group, Naas Road, Dublin 12, D12 V065	None	Owner(s)  Grennan Property Ltd., 252A Seapark, Malahide, Co. Dublin, K36EE78  Irish Car Rentals Limited, 32 Northwood Court, Northwood Business Park, Santry, Dublin 9

## **Lands Being Permanently Acquired**

Number on	Quantity,	Description, and situation of land	Owners or Reputed Owners	<b>Lessees or Reputed Lessees</b>	Occupiers
map					
deposited at					
NTA					
1060(1).1c	Area (Ha):	0.00058			Mr. Gary Curtin,
(cont'd)	Area (m2):	5.8			c/o Grennan Property Ltd.,
	Description:	Commercial			252A Seapark,
	County:	Dublin			Malahide,
	Address:	Lands at entrance to Harris Park,			Co. Dublin,
		Swords Road, Dublin 9			K36EE78
					Mr. Owen Ryan,
					2 Kyleglass,
					North Circular Road,
					Limerick
					Mr. Pat O'Brien,
					Vera O'Brien,
					10 Oakdale Court,
					Ennis Road,
					Limerick

# **Lands Being Permanently Acquired**

Number on	Quantity,	Description, and situation of land	Owners or Reputed Owners	<b>Lessees or Reputed Lessees</b>	Occupiers
map deposited at NTA					
1061(1).1c	Area (Ha): Area (m2): Description: County: Address:	0.00077 7.7 Commercial Dublin Entrance to Kart City, Swords Road, Dublin 9	Fingal County Council, County Hall, Main Street, Swords, Co. Dublin, K67 X8Y2  Sainfoin Property Company Limited, Leixlip Centre, Leixlip, Co. Kildare	None	CE Industrial Estates Limited (Dissolved Company), c/o Minister for Public Expenditure and Reform, c/o Nelius Lynch/Philip Byrne, Office of Public Works, Jonathan Swift Street, Trim, Co. Meath C15 NX36  Fingal County Council, County Hall, Main Street, Swords, Co. Dublin, K67 X8Y2

## **Lands Being Permanently Acquired**

Number on	Quantity,	Description, and situation of land	Owners or Reputed Owners	Lessees or Reputed Lessees	Occupiers
map					
deposited at					
NTA					
1061(1).1c	Area (Ha):	0.00077			Mr. Dermot Murphy,
(cont'd)	Area (m2):	7.7			4 Fox Court,
	Description:	Commercial			Balbriggan,
	County:	Dublin			Skerries,
	Address:	Entrance to Kart City, Swords Road,			Co. Dublin
		Dublin 9			
					Mr. Hugo Ignatius Byrne,
					Swords Road,
					Santry,
					Dublin 9
					Mr. Michael P O'Flaherty,
					Swords Road,
					Santry,
					Dublin 9

## **Lands Being Permanently Acquired**

Number on		Description, and situation of land	Owners or Reputed Owners	Lessees or Reputed Lessees	Occupiers
map deposited at NTA				_	
1061(1).1c (cont'd)	Area (Ha): Area (m2): Description: County: Address:	0.00077 7.7 Commercial Dublin Entrance to Kart City, Swords Road, Dublin 9			Mr. Patrick Murphy, The Bungalow, Baskin, Cloghran, Co. Dublin  Ms. Margaret Murphy, The Bungalow, Baskin, Cloghran, Co. Dublin
1062(1).1c	Area (Ha): Area (m2): Description: County: Address:	0.00202 20.2 Commercial Dublin Entrance to Advance Business Park, Swords Road, Dublin 9	Fingal County Council, County Hall, Main Street, Swords, Co. Dublin, K67 X8Y2	None	Owner(s)

## **Lands Being Permanently Acquired**

Number on	Quantity,	Description, and situation of land	Owners or Reputed Owners	Lessees or Reputed Lessees	Occupiers
map deposited at NTA					
1062(1).1c (cont'd)	Area (Ha): Area (m2): Description: County: Address:	0.00202 20.2 Commercial Dublin Entrance to Advance Business Park, Swords Road, Dublin 9			Advanced Roofing & Cladding Limited, The Old Airport Road, Cloghran, Swords, Co. Dublin
1063(1).1a	Area (Ha): Area (m2): Description: County: Address:	0.00537 53.7 Access Road Dublin Entrance to North Ring Business Park, Swords Road, Santry, Dublin	Fingal County Council, County Hall, Main Street, Swords, Co. Dublin, K67 X8Y2	None	Owner(s)
			Onyx Ireland 2022 Propco 1 Ltd., 1-2 Victoria Buildings, Haddington Road, Dublin 4		Eircom Limited, Eir Network Management Centre, 2022 Bianconi Avenue, Citywest Business Campus, Dublin 24, D24HX03

# **Lands Being Permanently Acquired**

Number on	Quantity,	Description, and situation of land	Owners or Reputed Owners	Lessees or Reputed Lessees	Occupiers
map deposited at NTA					
1063(1).1a (cont'd)	Area (Ha): Area (m2): Description: County: Address:	0.00537 53.7 Access Road Dublin Entrance to North Ring Business Park, Swords Road, Santry, Dublin			Electricity Supply Board, ESB Head Office, 27 Fitzwilliam Street Lower, Dublin 2, D02KT92
1063(2).1c	Area (Ha): Area (m2): Description: County: Address:	0.00207 20.7 Commercial Dublin Entrance to North Ring Business Park, Swords Road, Santry, Dublin	Fingal County Council, County Hall, Main Street, Swords, Co. Dublin, K67 X8Y2	None	Owner(s)
			Onyx Ireland 2022 Propco 1 Ltd., 1-2 Victoria Buildings, Haddington Road, Dublin 4		Eircom Limited, Eir Network Management Centre, 2022 Bianconi Avenue, Citywest Business Campus, Dublin 24, D24HX03

## **Lands Being Permanently Acquired**

Number on	Quantity,	Description, and situation of land	Owners or Reputed Owners	Lessees or Reputed Lessees	Occupiers
map					
deposited at NTA					
1063(2).1c (cont'd)	Area (Ha): Area (m2): Description: County: Address:	0.00207 20.7 Commercial Dublin Entrance to North Ring Business Park, Swords Road, Santry, Dublin			Electricity Supply Board, ESB Head Office, 27 Fitzwilliam Street Lower, Dublin 2, D02KT92
1063(3).1i	Area (Ha): Area (m2): Description: County: Address:	0.00087 8.7 Community Dublin Entrance to North Ring Business Park, Swords Road, Santry, Dublin	Fingal County Council, County Hall, Main Street, Swords, Co. Dublin, K67 X8Y2	None	Owner(s)
			Onyx Ireland 2022 Propco 1 Ltd., 1-2 Victoria Buildings, Haddington Road, Dublin 4		Eircom Limited, Eir Network Management Centre, 2022 Bianconi Avenue, Citywest Business Campus, Dublin 24, D24HX03

# **Lands Being Permanently Acquired**

Number on	Quantity,	Description, and situation of land	Owners or Reputed Owners	<b>Lessees or Reputed Lessees</b>	Occupiers
map deposited at NTA					
1063(3).1i (cont'd)	Area (Ha): Area (m2): Description: County: Address:	0.00087 8.7 Community Dublin Entrance to North Ring Business Park, Swords Road, Santry, Dublin			Electricity Supply Board, ESB Head Office, 27 Fitzwilliam Street Lower, Dublin 2, D02KT92
1064(1).1c	Area (Ha): Area (m2): Description: County: Address:	0.00064 6.4 Commercial Dublin Outside Nesta, Swords Road, Santry, Dublin	Fingal County Council, County Hall, Main Street, Swords, Co. Dublin, K67 X8Y2  Nesta Limited, c/o Laura Crowe, 53 Park West Road, Dublin 12, D12F8RK	None	Owner(s)

### **Lands Being Permanently Acquired**

Number on map	Quantity,	Description, and situation of land	Owners or Reputed Owners	Lessees or Reputed Lessees	Occupiers
deposited at NTA					
1065(1).1c	Area (Ha): Area (m2): Description: County: Address:	0.00028 2.8 Commercial Dublin Unused ground at North Ring Business Park, Swords Road, Santry, Dublin 9	Flynn Brothers Rent a Car Ballygar Limited, Athlone Road, Roscommon Town, Co. Roscommon  Onyx Ireland 2022 Propco 1 Ltd., 1-2 Victoria Buildings, Haddington Road,	None	Owner(s)
1066(1).1c	Area (Ha): Area (m2): Description: County: Address:	0.05610 561.0 Commercial Dublin Industrial yard on west side of R132 Swords Road, Riverview Business Park, Co. Dublin	Fingal County Council, County Hall, Main Street, Swords, Co. Dublin, K67 X8Y2	None	Owner(s)

## **Lands Being Permanently Acquired**

Number on	Quantity,	Description, and situation of land	Owners or Reputed Owners	Lessees or Reputed Lessees	Occupiers
map deposited at NTA					
1066(1).1c (cont'd)	Area (Ha): Area (m2): Description: County: Address:	0.05610 561.0 Commercial Dublin Industrial yard on west side of R132 Swords Road, Riverview Business Park, Co. Dublin	Flynn Brothers Rent a Car Ballygar Limited, Athlone Road, Roscommon Town, Co. Roscommon		
1067(1).1c	Area (Ha): Area (m2): Description: County: Address:	0.01663 166.3 Commercial Dublin Land on east side of R132 Swords Road, Airways Industrial Estate, Santry, Dublin 9	Jasmine Hotel Unlimited Company, Ballyguiltenane, Glin, Limerick	Minister for Justice and Equality, Department of Justice and Equality, 51 St. Stephens Green, Dublin 2, D02 HK52	Owner(s)
			Rohan Holdings Limited, c/o Jack Morrison, 5th Floor, Beaux Lane House, Mercer Street Lower, Dublin 2		Irish Prison Service, c/o Mark McGoldrick Head of Estates, Irish Prisons Service Building Services Division, Unit 2, Constellation Road, Dublin D17HW53

### **Lands Being Permanently Acquired**

Number on	Quantity,	Description, and situation of land	Owners or Reputed Owners	Lessees or Reputed Lessees	Occupiers
map deposited at NTA					
1068(1).1c	Area (Ha): Area (m2): Description: County: Address:	0.00350 35.0 Commercial Dublin Woodford Business Park, Turnapin Lane, Santry, Co. Dublin	Salesa Trading Ltd (Dissolved Company), c/o The Minister for Public Expenditure and Reform/Nelius Lynch/Philip Byrne, Office of Public Works, Jonathan Swift Street, Trim Co. Meath C15NX36  Salesa Trading Ltd., 17 Wexford Street, Dublin 2  Woodford Ventures Ltd, 8 Grosvenor Terrace, Monkstown, Blackrock, Dublin, A94 CW16	None	Owner(s)

# **Lands Being Permanently Acquired**

Number on	Quantity,	Description, and situation of land	Owners or Reputed Owners	Lessees or Reputed Lessees	Occupiers
map deposited at NTA					
1069(1).1c	Area (Ha): Area (m2): Description: County: Address:	0.02497 249.7 Commercial Dublin Grass verge adjacent to Woodford Business Park, Swords Road, Dublin 9	Salesa Trading Ltd (Dissolved Company), c/o The Minister for Public Expenditure and Reform/Nelius Lynch/Philip Byrne, Office of Public Works, Jonathan Swift Street, Trim Co. Meath C15NX36	None	Fingal County Council, County Hall, Main Street, Swords, Co. Dublin, K67 X8Y2
1070(1).1a	Area (Ha): Area (m2): Description: County: Address:	0.01095 109.5 Access Road Dublin Entrance at Fury Road, Santry, Dublin 9	Cajap Properties Ltd., Brighton House, 115-119 Lower Rathmines Road, Dublin 6, D06 C5X5  Flynn Brothers Rent a Car Ballygar Limited, Athlone Road, Roscommon Town, Co. Roscommon	None	Owner(s)  Fingal County Council, County Hall, Main Street, Swords, Co. Dublin, K67 X8Y2

### **Lands Being Permanently Acquired**

Number on map deposited at NTA	Quantity,	Description, and situation of land	Owners or Reputed Owners	Lessees or Reputed Lessees	Occupiers
1070(1).1a (cont'd)	Area (Ha): Area (m2): Description: County: Address:	0.01095 109.5 Access Road Dublin Entrance at Fury Road, Santry, Dublin 9	Public Service Telecom Sports Club Ltd., Furry Park, Old Airport Road, Cloghran, Co. Dublin		Public Service Telecom Sports Club Ltd., Furry Park, Old Airport Road, Cloghran, Co. Dublin  Texaco Ireland Limited (Dissolved Company), c/o The Minister for Public Expenditure and Reform, c/o Nelius Lynch/Philip Byrne, Office of Public Works, Jonathan Swift Street, Trim, Co. Meath C15 NX36  Valleymount Properties Limited, 2 Bath Place, Blackrock, Co. Dublin, A94NW88

### **Lands Being Permanently Acquired**

Number on	Quantity,	Description, and situation of land	Owners or Reputed Owners	Lessees or Reputed Lessees	Occupiers
map deposited at NTA					
1070(2).1c	Area (Ha): Area (m2): Description: County: Address:	0.00338 33.8 Commercial Dublin Entrance at Fury Road, Santry, Dublin 9	Cajap Properties Ltd., Brighton House, 115-119 Lower Rathmines Road, Dublin 6, D06 C5X5  Flynn Brothers Rent a Car	None	Owner(s)  Fingal County Council,
			Ballygar Limited, Athlone Road, Roscommon Town, Co. Roscommon		County Hall, Main Street, Swords, Co. Dublin, K67 X8Y2
			Public Service Telecom Sports Club Ltd., Furry Park, Old Airport Road, Cloghran, Co. Dublin		Public Service Telecom Sports Club Ltd., Furry Park, Old Airport Road, Cloghran, Co. Dublin

## **Lands Being Permanently Acquired**

Number on	Quantity,	Description, and situation of land	Owners or Reputed Owners	Lessees or Reputed Lessees	Occupiers
map deposited at					
NTA					
1070(2).1c (cont'd)	Area (Ha): Area (m2): Description: County: Address:	0.00338 33.8 Commercial Dublin Entrance at Fury Road, Santry, Dublin 9			Texaco Ireland Limited (Dissolved Company), c/o The Minister for Public Expenditure and Reform, c/o Nelius Lynch/Philip Byrne, Office of Public Works, Jonathan Swift Street, Trim, Co. Meath C15 NX36  Valleymount Properties Limited, 2 Bath Place, Blackrock, Co. Dublin,
1071(1).1c	Area (Ha): Area (m2): Description: County: Address:	0.00065 6.5 Commercial Dublin Grass verge, Airport Business Park, Santry, Dublin 9	Cajap Properties Ltd., Brighton House, 115-119 Lower Rathmines Road, Dublin 6, D06 C5X5	None	Public Service Telecom Sports Club Ltd., Furry Park, Old Airport Road, Cloghran, Co. Dublin

## **Lands Being Permanently Acquired**

Number on	Quantity,	Description, and situation of land	Owners or Reputed Owners	Lessees or Reputed Lessees	Occupiers
map deposited at NTA					
1071(1).1c (cont'd)	Area (Ha): Area (m2): Description: County: Address:	0.00065 6.5 Commercial Dublin Grass verge, Airport Business Park, Santry, Dublin 9			Texaco Ireland Limited (Dissolved Company), c/o The Minister for Public Expenditure and Reform, c/o Nelius Lynch/Philip Byrne, Office of Public Works, Jonathan Swift Street, Trim, Co. Meath C15 NX36  Valleymount Properties Limited, 2 Bath Place, Blackrock, Co. Dublin, A94NW88
1072(1).1c	Area (Ha): Area (m2): Description: County: Address:	0.00430 43.0 Commercial Dublin Land adjoining Unit 3A on East Side of R132 Swords Road, Airways Industrial Estate, Santry, Dublin 9.	Jasmine Hotel Unlimited Company, Ballyguiltenane, Glin, Limerick	Fedex Express Ireland Limited, Unit 3, Constellation Road, Airways Industrial Estate, Dublin, D17Y886	Lessee(s)

## **Lands Being Permanently Acquired**

Number on	Quantity,	Description, and situation of land	Owners or Reputed Owners	Lessees or Reputed Lessees	Occupiers
map deposited at NTA					
1072(1).1c (cont'd)	Area (Ha): Area (m2): Description: County: Address:	0.00430 43.0 Commercial Dublin Land adjoining Unit 3A on East Side of R132 Swords Road, Airways Industrial Estate, Santry, Dublin 9.	Rohan Holdings Limited, c/o Jack Morrison, 5th Floor, Beaux Lane House, Mercer Street Lower, Dublin 2		
1073(1).1c	Area (Ha): Area (m2): Description: County: Address:	0.00018 1.8 Commercial Dublin Land adjoining unit 3B on East Side of R132 Swords Road, Airways Industrial Estate, Santry, Dublin 9	Jasmine Hotel Unlimited Company, Ballyguiltenane, Glin, Limerick	None	Owner(s)
			Rohan Holdings Limited, c/o Jack Morrison, 5th Floor, Beaux Lane House, Mercer Street Lower, Dublin 2		Fedex Express Ireland Limited, Unit 3, Constellation Road, Airways Industrial Estate, Dublin, D17Y886

### **Lands Being Permanently Acquired**

Number on	Quantity,	Description, and situation of land	Owners or Reputed Owners	Lessees or Reputed Lessees	Occupiers
map deposited at NTA					
1074(1).1c	Area (Ha): Area (m2): Description: County: Address:	0.00078 7.8 Commercial Dublin Entrance to Furry Park Industrial Estate, Swords Road, Dublin 9	CE Industrial Estates Limited (Dissolved Company), c/o Minister for Public Expenditure and Reform, c/o Nelius Lynch/Philip Byrne, Office of Public Works, Jonathan Swift Street, Trim, Co. Meath C15 NX36	None	Airspace Investments Ltd., 5th Floor, Beaux Lane House, Mercer Street Lower, Dublin 2  Arthur Cox & Co. Solicitors, 10 Earlsfort Terrace, Dublin 2  Mr. Michael Kelly, 23 Glenshauroon, Eglington Road, Donnybrook, Dublin 4

### **Lands Being Permanently Acquired**

Number on	Quantity,	Description, and situation of land	Owners or Reputed Owners	Lessees or Reputed Lessees	Occupiers
map deposited at NTA					
1074(1).1c (cont'd)	Area (Ha): Area (m2): Description: County: Address:	0.00078 7.8 Commercial Dublin Entrance to Furry Park Industrial Estate, Swords Road, Dublin 9			Rohan Holdings Limited, c/o Jack Morrison, 5th Floor, Beaux Lane House, Mercer Street Lower, Dublin 2
1075(1).1c	Area (Ha): Area (m2): Description: County: Address:	0.00006 0.6 Commercial Dublin Airport Business Campus, Swords Road, Dublin 9	Mr. Michael Kelly, 23 Glenshauroon, Eglington Road, Donnybrook, Dublin 4	None	Electricity Supply Board, ESB Head Office, 27 Fitzwilliam Street Lower, Dublin 2, D02KT92  The Rehab Group, Unit 10D, Beckett Way, Parkwest Business Park, Dublin 12, D12 K276

### **Lands Being Permanently Acquired**

Number on		Description, and situation of land	Owners or Reputed Owners	Lessees or Reputed Lessees	Occupiers
map deposited at NTA					
1075(2).1c	Area (Ha): Area (m2): Description: County: Address:	0.02795 279.5 Commercial Dublin Airport Business Campus, Swords Road, Dublin 9	Mr. Michael Kelly, 23 Glenshauroon, Eglington Road, Donnybrook, Dublin 4	None	Electricity Supply Board, ESB Head Office, 27 Fitzwilliam Street Lower, Dublin 2, D02KT92  The Rehab Group, Unit 10D, Beckett Way, Parkwest Business Park, Dublin 12, D12 K276
1076(1).1c	Area (Ha): Area (m2): Description: County: Address:	0.00059 5.9 Commercial Dublin Portion of yard area outside Little Venice, Swords Road. Dublin 9	Mr. Michael Kelly, 23 Glenshauroon, Eglinton Road, Donnybrook, Dublin 4	None	Owner(s)

### **Lands Being Permanently Acquired**

Number on	Quantity,	Description, and situation of land	Owners or Reputed Owners	<b>Lessees or Reputed Lessees</b>	Occupiers
map deposited at NTA					
1076(1).1c	Area (Ha):	0.00059			Derondo Limited,
(cont'd)	Area (m2):	5.9			The Old Forge,
	Description:	Commercial			Airport Road,
	County:	Dublin			Santry,
	Address:	Portion of yard area outside Little			Dublin 9,
		Venice, Swords Road. Dublin 9			Dublin
					Mr. Medu Nawara,
					55 Beaverbrook,
					Donabate,
					Co. Dublin,
					K36C621
					Ms. Tracy Irwin,
					55 Beaverbrook,
					Donabate,
					Co. Dublin,
					K36C621

### **Lands Being Permanently Acquired**

Number on	Quantity,	Description, and situation of land	Owners or Reputed Owners	Lessees or Reputed Lessees	Occupiers
map deposited at NTA					
1076(1).1c (cont'd)	Area (Ha): Area (m2): Description: County: Address:	0.00059 5.9 Commercial Dublin Portion of yard area outside Little Venice, Swords Road. Dublin 9			Omneya Limited, Little Venice, Swords Road, Dublin 9, D09PP63
1077(1).1a	Area (Ha): Area (m2): Description: County: Address:	0.00896 89.6 Access Road Dublin Entrance to Furry Park Industrial Estate, Santry, Dublin 9	Airspace Investments Ltd., 5th Floor, Beaux Lane House, Mercer Street Lower, Dublin 2	None	Furry Park Management Company CLG, C/O Wyse Estate Agents, Unit 1, Aspen Court, Bray Road, Dublin 18, D18X6P9
			CE Industrial Estates Limited (Dissolved Company), c/o Minister for Public Expenditure and Reform, c/o Nelius Lynch/Philip Byrne, Office of Public Works, Jonathan Swift Street, Trim, Co. Meath C15 NX36		

### **Lands Being Permanently Acquired**

_		sisting of a house or houses until for hun	<u>,                                      </u>		
Number on	Quantity,	Description, and situation of land	Owners or Reputed Owners	<b>Lessees or Reputed Lessees</b>	Occupiers
map					
deposited at					
NTA			Ti. 10	37	
1078(1).1i	Area (Ha):	0.00430	Fingal County Council,	None	Owner(s)
	Area (m2):	43.0	County Hall,		
	Description:	Community	Main Street,		
	County:	Dublin	Swords,		
	Address:	Fingal County Council land East of	Co. Dublin,		
		Swords Road, Santry, Dublin 9	K67 X8Y2		
		-			
			Irish Water,		
			Colvill House,		
			24-26 Talbot Street,		
			Dublin 1,		
			D01 NP86		
1079(1).1c	Area (Ha):	0.00062	Fingal County Council,	None	Owner(s)
	Area (m2):	6.2	County Hall,		
	Description:	Commercial	Main Street,		
	County:	Dublin	Swords,		
	Address:	Ground adjoining Little Venice	Co. Dublin,		
		Restaurant, Dublin 9	K67 X8Y2		
		Restaurant, Duomin /	1307 23012		

### **Lands Being Permanently Acquired**

Number on	Quantity,	Description, and situation of land	Owners or Reputed Owners	<b>Lessees or Reputed Lessees</b>	Occupiers
map deposited at NTA					
1079(1).1c	Area (Ha):	0.00062			Derondo Limited,
(cont'd)	Area (m2):	6.2			The Old Forge,
	Description:	Commercial			Airport Road,
	County:	Dublin			Santry,
	Address:	Ground adjoining Little Venice			Dublin 9,
		Restaurant, Dublin 9			Dublin
					Mr. Medu Nawara,
					55 Beaverbrook,
					Donabate,
					Co. Dublin,
					K36C621
					Mr. Michael Kelly,
					23 Glenshauroon,
					Eglington Road,
					Donnybrook,
					Dublin 4

### **Lands Being Permanently Acquired**

Number on	Quantity,	Description, and situation of land	Owners or Reputed Owners	Lessees or Reputed Lessees	Occupiers
map deposited at NTA					
1079(1).1c (cont'd)	Area (Ha): Area (m2): Description: County: Address:	0.00062 6.2 Commercial Dublin Ground adjoining Little Venice			Ms. Tracy Irwin, 55 Beaverbrook, Donabate, Co. Dublin, K36C621
		Restaurant, Dublin 9			Omneya Limited, Little Venice, Swords Road, Dublin 9, D09PP63
1080(1).1a	Area (Ha): Area (m2): Description: County: Address:	0.01744 174.4 Access Road Dublin Entrance to Northwood, Swords Road, Santry, Dublin 9	Fingal County Council, County Hall, Main Street, Swords, Co. Dublin, K67 X8Y2	None	Owner(s)

## **Lands Being Permanently Acquired**

Number on	Quantity, De	escription, and situation of land	Owners or Reputed Owners	Lessees or Reputed	Occupiers
map				Lessees	
deposited at NTA					
1080(1).1a	Area (Ha):	0.01744	Northwood Management		Cleopatra Limited (Dissolved
(cont'd)	Area (m2):	174.4	Company Clg.,		Company),
	Description:	Access Road	Unit 5,		c/o Minister for Public Expenditure and
	County:	Dublin	Woodford Court,		Reform/Nelius Lynch/Philip Byrne,
	Address:	Entrance to Northwood, Swords	Woodford Business Park,		Office of Public Works,
		Road, Santry, Dublin 9	Dublin 17,		Jonathan Swift Street,
			D17 W682		Trim Co. Meath C15NX36
					Marcellus Investment Limited (Dissolved Company), c/o Minister for Public Expenditure and Reform/Nelius Lynch/Philip Byrne, Office of Public Works, Jonathan Swift Street, Trim Co. Meath C15NX36  Morella Limited (Dissolved Company), c/o Minister for Public Expenditure and Reform/Nelius Lynch/Philip Byrne, Office of Public Works, Jonathan Swift Street, Trim Co. Meath C15NX36

### **Lands Being Permanently Acquired**

Number on	Quantity,	Description, and situation of land	Owners or Reputed Owners	Lessees or Reputed Lessees	Occupiers
map deposited at NTA	<b>.</b>	• /		•	•
1080(1).1a (cont'd)	Area (Ha): Area (m2): Description: County: Address:	0.01744 174.4 Access Road Dublin Entrance to Northwood, Swords Road, Santry, Dublin 9			Mr. Michael Cosgrave, c/o Cosgrave Property Group, 15 Hogan Place, Dublin 2, D02DK23  Mr. Peter Cosgrave, c/o Cosgrave Property Group, 15 Hogan Place, Dublin 2,
					D02DK23  Mr. William B. Kilmurray, 33 Leeson Street Upper, Dublin 4, D04X2F6

### **Lands Being Permanently Acquired**

Number on	Quantity,	Description, and situation of land	Owners or Reputed Owners	<b>Lessees or Reputed Lessees</b>	Occupiers
map deposited at NTA					
1080(1).1a (cont'd)	Area (Ha): Area (m2): Description: County: Address:	0.01744 174.4 Access Road Dublin Entrance to Northwood, Swords Road, Santry, Dublin 9			The Estate of Joseph Cosgrave, c/o Cosgrave Property Group, 15 Hogan Place, Dublin 2, D02DK23  TIFCO Limited, 31 Northwood Court, Northwood Park, Santry, Dublin 9, D09X489
1080(2).1c	Area (Ha): Area (m2): Description: County: Address:	0.01601 160.1 Commercial Dublin Entrance to Northwood, Swords Road, Santry, Dublin 9	Fingal County Council, County Hall, Main Street, Swords, Co. Dublin, K67 X8Y2	None	Owner(s)

## **Lands Being Permanently Acquired**

Number on	Quantity, De	escription, and situation of land	Owners or Reputed Owners	Lessees or Reputed	Occupiers
map				Lessees	
deposited at NTA					
1080(2).1c	Area (Ha):	0.01601	Northwood Management		Cleopatra Limited (Dissolved
(cont'd)	Area (m2):	160.1	Company Clg.,		Company),
	Description:	Commercial	Unit 5,		c/o Minister for Public Expenditure and
	County:	Dublin	Woodford Court,		Reform/Nelius Lynch/Philip Byrne,
	Address:	Entrance to Northwood, Swords	Woodford Business Park,		Office of Public Works,
		Road, Santry, Dublin 9	Dublin 17,		Jonathan Swift Street,
			D17 W682		Trim Co. Meath C15NX36
					Marcellus Investment Limited
					(Dissolved Company),
					c/o Minister for Public Expenditure and
					Reform/Nelius Lynch/Philip Byrne,
					Office of Public Works,
					Jonathan Swift Street,
					Trim Co. Meath C15NX36
					Morella Limited (Dissolved Company),
					c/o Minister for Public Expenditure and
					Reform/Nelius Lynch/Philip Byrne,
					Office of Public Works,
					Jonathan Swift Street,
					Trim Co. Meath C15NX36
					2 1

### **Lands Being Permanently Acquired**

Number on	Quantity,	Description, and situation of land	Owners or Reputed Owners	Lessees or Reputed Lessees	Occupiers
map					
deposited at					
NTA					
1080(2).1c	Area (Ha):	0.01601			Mr. Michael Cosgrave,
(cont'd)	Area (m2):	160.1			c/o Cosgrave Property Group,
	Description:	Commercial			15 Hogan Place,
	County:	Dublin			Dublin 2,
	Address:	Entrance to Northwood, Swords			D02DK23
		Road, Santry, Dublin 9			
					Mr. Peter Cosgrave, c/o Cosgrave Property Group, 15 Hogan Place, Dublin 2, D02DK23 Mr. William B. Kilmurray, 33 Leeson Street Upper, Dublin 4, D04X2F6

### **Lands Being Permanently Acquired**

Number on	Quantity,	Description, and situation of land	Owners or Reputed Owners	<b>Lessees or Reputed Lessees</b>	Occupiers
map deposited at NTA					
1080(2).1c (cont'd)	Area (Ha): Area (m2): Description: County: Address:	0.01601 160.1 Commercial Dublin Entrance to Northwood, Swords Road, Santry, Dublin 9			The Estate of Joseph Cosgrave, c/o Cosgrave Property Group, 15 Hogan Place, Dublin 2, D02DK23  TIFCO Limited, 31 Northwood Court, Northwood Park, Santry, Dublin 9, D09X489
1080(3).1f	Area (Ha): Area (m2): Description: County: Address:	0.01722 172.2 Recreational Dublin Entrance to Northwood, Swords Road, Santry, Dublin 9	Fingal County Council, County Hall, Main Street, Swords, Co. Dublin, K67 X8Y2	None	Owner(s)

## **Lands Being Permanently Acquired**

Number on	Quantity, D	escription, and situation of land	Owners or Reputed Owners	Lessees or Reputed	Occupiers
map				Lessees	
deposited at					
NTA		T 0 0 1 = 0			
1080(3).1f	Area (Ha):	0.01722	Northwood Management		Cleopatra Limited (Dissolved
(cont'd)	Area (m2):	172.2	Company Clg.,		Company),
	Description:	Recreational	Unit 5,		c/o Minister for Public Expenditure and
	County:	Dublin	Woodford Court,		Reform/Nelius Lynch/Philip Byrne,
	Address:	Entrance to Northwood, Swords	Woodford Business Park,		Office of Public Works,
		Road, Santry, Dublin 9	Dublin 17,		Jonathan Swift Street,
			D17 W682		Trim Co. Meath C15NX36
					Marcellus Investment Limited
					(Dissolved Company),
					c/o Minister for Public Expenditure and
					Reform/Nelius Lynch/Philip Byrne,
					Office of Public Works,
					Jonathan Swift Street,
					Trim Co. Meath C15NX36
					Morella Limited (Dissolved Company),
					c/o Minister for Public Expenditure and
					Reform/Nelius Lynch/Philip Byrne,
					1
					Office of Public Works,
					Jonathan Swift Street,
					Trim Co. Meath C15NX36

### **Lands Being Permanently Acquired**

Number on	Quantity,	Description, and situation of land	Owners or Reputed Owners	Lessees or Reputed Lessees	Occupiers
map					
deposited at					
NTA					
1080(3).1f	Area (Ha):	0.01722			Mr. Michael Cosgrave,
(cont'd)	Area (m2):	172.2			c/o Cosgrave Property Group,
	Description:	Recreational			15 Hogan Place,
	County:	Dublin			Dublin 2,
	Address:	Entrance to Northwood, Swords			D02DK23
		Road, Santry, Dublin 9			
					Mr. Peter Cosgrave, c/o Cosgrave Property Group, 15 Hogan Place, Dublin 2, D02DK23 Mr. William B. Kilmurray, 33 Leeson Street Upper, Dublin 4, D04X2F6

### **Lands Being Permanently Acquired**

Number on	Quantity,	Description, and situation of land	Owners or Reputed Owners	<b>Lessees or Reputed Lessees</b>	Occupiers
map deposited at NTA					
1080(3).1f (cont'd)	Area (Ha): Area (m2): Description: County: Address:	0.01722 172.2 Recreational Dublin Entrance to Northwood, Swords Road, Santry, Dublin 9			The Estate of Joseph Cosgrave, c/o Cosgrave Property Group, 15 Hogan Place, Dublin 2, D02DK23  TIFCO Limited, 31 Northwood Court, Northwood Park, Santry, Dublin 9, D09X489
1081(1).1f	Area (Ha): Area (m2): Description: County: Address:	0.04586 458.6 Recreational Dublin Grass verge along Swords Road, Santry, Dublin 9	Fingal County Council, County Hall, Main Street, Swords, Co. Dublin, K67 X8Y2	None	Owner(s)

## **Lands Being Permanently Acquired**

Number on	Quantity,	Description, and situation of land	Owners or Reputed Owners	Lessees or Reputed Lessees	Occupiers
map deposited at NTA					
1081(1).1f (cont'd)	Area (Ha): Area (m2): Description: County: Address:	0.04586 458.6 Recreational Dublin Grass verge along Swords Road, Santry, Dublin 9	Morella Limited (Dissolved Company), c/o Minister for Public Expenditure and Reform/Nelius Lynch/Philip Byrne, Office of Public Works, Jonathan Swift Street, Trim Co. Meath C15NX36		Gas Networks Ireland, Gas Works Road, Cork, Co. Cork, T12RX96
1082(1).1i	Area (Ha): Area (m2): Description: County: Address:	0.03708 370.8 Community Dublin Grass area along Swords Road, Santry, Dublin 9	Fingal County Council, County Hall, Main Street, Swords, Co. Dublin, K67 X8Y2  The Estate of Ann Redhouse (Deceased), c/o Howard Redhouse, Becker Campion Solicitors, Unit 10, 34 Ushers Quay, Dublin 8, D08 XC9D	None	John S. Faughnan, Fleetwood, Swords Road, Santry, Dublin 9, D09H5P6

### **Lands Being Permanently Acquired**

Number on	Quantity,	Description, and situation of land	Owners or Reputed Owners	<b>Lessees or Reputed Lessees</b>	Occupiers
map deposited at NTA					
1082(1).1i (cont'd)	Area (Ha): Area (m2): Description: County:	0.03708 370.8 Community Dublin			Mr. Alan Dempsey, Lisieux, Swords Road, Dublin 9,
	Address:	Grass area along Swords Road, Santry, Dublin 9			D09W9Y3
					Mr. Don Reilly, Dunany, Swords Road,
					Santry, Dublin 9, D09A5N4
					Mr. Eamon Tucker, Anmire, Swords Road, Santry,
					Dublin 9, D09X2W5

### **Lands Being Permanently Acquired**

Number on	Quantity,	Description, and situation of land	Owners or Reputed Owners	Lessees or Reputed Lessees	Occupiers
map deposited at NTA					
1082(1).1i	Area (Ha):	0.03708			Mr. Francis Cassidy,
(cont'd)	Area (m2):	370.8			San Jose,
	Description:	Community			Swords Road,
	County:	Dublin			Dublin 9,
	Address:	Grass area along Swords Road, Santry, Dublin 9			D09 F6W7
					Mr. Francis William Kenny,
					Breffni,
					Swords Road,
					Dublin 9,
					D09A2A0
					Mr. Gerard Collins,
					Saint Albans,
					Swords Road,
					Santry,
					Dublin 9,
					D09Y2F8

### **Lands Being Permanently Acquired**

Number on map	Quantity,	Description, and situation of land	Owners or Reputed Owners	Lessees or Reputed Lessees	Occupiers
deposited at					
(cont'd)	Area (Ha): Area (m2): Description: County: Address:	0.03708 370.8 Community Dublin Grass area along Swords Road, Santry, Dublin 9			Mr. Gerard Peter Tancred, Charleville, Swords Road, Santry, Dublin 9, D09W8H2  Mr. Jason Kernan, Saint Anthonys, Swords Road, Santry, Dublin 9, D09H3F1  Mr. Noel Skinner, Homeligh, Swords Road, Dublin 9,

### **Lands Being Permanently Acquired**

Number on	Quantity,	Description, and situation of land	Owners or Reputed Owners	Lessees or Reputed Lessees	Occupiers
map deposited at NTA					
1082(1).1i (cont'd)	Area (Ha): Area (m2): Description: County: Address:	0.03708 370.8 Community Dublin Grass area along Swords Road, Santry, Dublin 9			Mr. Patrick J. Butler, Rhossili, Swords Road, Santry, Dublin 9, D09P8Y2  Mrs. Elizabeth Tancred, Charleville, Swords Road, Santry, Dublin 9, D09W8H2  Ms. Brenadette Skinner, Homeligh, Swords Road, Dublin 9, D09Y9P9

### **Lands Being Permanently Acquired**

Number on map	Quantity,	Description, and situation of land	Owners or Reputed Owners	Lessees or Reputed Lessees	Occupiers
deposited at NTA					
1082(1).1i	Area (Ha):	0.03708			Ms. Elizabeth Carey,
(cont'd)	Area (m2):	370.8			Dunany,
	Description:	Community			Swords Road,
	County:	Dublin			Santry,
	Address:	Grass area along Swords Road,			Dublin 9,
		Santry, Dublin 9			D09A5N4
					Ms. Helen Monica Kenny,
					Breffni,
					Swords Road,
					Dublin 9,
					D09A2A0
					Ms. Jennifer Tucker,
					Anmire,
					Swords Road,
					Santry,
					Dublin 9,
					D09X2W5

### **Lands Being Permanently Acquired**

Number on	Quantity,	Description, and situation of land	Owners or Reputed Owners	Lessees or Reputed Lessees	Occupiers
map deposited at NTA					
1082(1).1i	Area (Ha):	0.03708			Ms. Laura Kernan,
(cont'd)	Area (m2):	370.8			Saint Anthonys,
	Description:	Community			Swords Road,
	County:	Dublin			Dublin 9,
	Address:	Grass area along Swords Road,			D09H3F1
		Santry, Dublin 9			
					Ms. Mary Nolan,
					San Jose,
					Swords Road,
					Dublin 9,
					D09 F6W7
					Ms. Miriam O'Donohue,
					Ireala,
					Swords Road,
					Santry,
					Dublin 9,
					D09V0V8

### **Lands Being Permanently Acquired**

Number on	Quantity,	Description, and situation of land	Owners or Reputed Owners	Lessees or Reputed Lessees	Occupiers
map					
deposited at					
NTA					
1082(1).1i	Area (Ha):	0.03708			Ms. Philomena Butler,
(cont'd)	Area (m2):	370.8			Rhossili,
	Description:	Community			Swords Road,
	County:	Dublin			Santry,
	Address:	Grass area along Swords Road,			Dublin 9,
		Santry, Dublin 9			D09P8Y2
					N. O' Donoghue,
					Howth View,
					Swords Road,
					Dublin 9,
					D09Y8N6
					The Daughters Of Charity
					Child And Family Service,
					Saint Catherine's Provincial
					House,
					Temple Hill,
					Blackrock,
					Co. Dublin,
					A94P2K3

### **Lands Being Permanently Acquired**

Number on	Quantity,	Description, and situation of land	Owners or Reputed Owners	Lessees or Reputed Lessees	Occupiers
map deposited at NTA					
1082(1).1i	Area (Ha):	0.03708			The Estate of Anne O'Broin
(cont'd)	Area (m2):	370.8			c/o Gregory O'Broin,
	Description:	Community			Kilronan,
	County:	Dublin			Swords Road,
	Address:	Grass area along Swords Road,			Santry,
		Santry, Dublin 9			Dublin 9,
					D09W5C8
					The Estate of Anne O'Broin
					c/o Sean O'Broin,
					Kilronan,
					Swords Road,
					Santry,
					Dublin 9,
					D09W5C8
					The Estate of Francis Iris
					Glynn,
					Lumena,
					Swords Road,
					Santry,
					Dublin 9,
					D09R7W1

# **Lands Being Permanently Acquired**

Number on	Quantity,	Description, and situation of land	Owners or Reputed Owners	Lessees or Reputed Lessees	Occupiers
map deposited at NTA					
1082(1).1i (cont'd)	Area (Ha): Area (m2): Description: County: Address:	0.03708 370.8 Community Dublin Grass area along Swords Road, Santry, Dublin 9			The Personal Representatives in the Estate of Molly Harris, deceased, c/o Sheriffhales, Swords Road, Santry,
1004(1) 15	A (II)				Dublin 9, D09E7D0
1084(1).1f	Area (Ha): Area (m2): Description: County: Address:	0.03356 335.6 Recreational Dublin Land to west side of R132 Swords Road, Santry Demesne, Swords Road, Santry, Dublin 9	Cedaroak Investments Limited, ASM Chartered Accountants, 4th Floor Glendinning House, 6 Murray Street, Belfast, Northern Ireland, BT1 6DN  Fingal County Council, County Hall, Main Street, Swords, Co. Dublin, K67 X8Y2	None	Owner(s)

# **Lands Being Permanently Acquired**

Number on	Quantity,	Description, and situation of land	Owners or Reputed Owners	Lessees or Reputed Lessees	Occupiers
map deposited at NTA					
1084(1).1f (cont'd)	Area (Ha): Area (m2): Description: County: Address:	0.03356 335.6 Recreational Dublin Land to west side of R132 Swords Road, Santry Demesne, Swords Road, Santry, Dublin 9	Mr. Frederick David Tughan, Portavo House, 176 Warren Road, Donaghadee, Co. Down, BT21 0PJ  Mr. William B. Kilmurray, 33 Leeson Street Upper, Dublin 4, D04X2F6		
1085(1).1c	Area (Ha): Area (m2): Description: County: Address:	0.00178 17.8 Commercial Dublin Commercial Units at corner of Swords Road and Coolock Lane, Santry, Dublin 9	Mr. Michael Hatton, 46 Iona Crescent, Glasnevin, Dublin 9	Clearwater Properties Ltd, c/o Dario Macari, Unit 8 Rosemount Park Drive, Rosemount Business Park, Ballycoolin, Dublin 11	Owner(s)

# **Lands Being Permanently Acquired**

Number on	,	Description, and situation of land	Owners or Reputed Owners	Lessees or Reputed Lessees	Occupiers
map deposited at NTA					
1085(1).1c	Area (Ha):	0.00178	Tanis Turley,	Sorallon Limited,	Fingal County Council,
(cont'd)	Area (m2):	17.8	1 Brighton Avenue,	Unit 8,	County Hall,
	Description:	Commercial	Clontarf,	Rosemount Park Drive,	Main Street,
	County:	Dublin	Dublin 9	Rosemount Business Park,	Swords,
	Address:	Commercial Units at corner of		Ballycoolin,	Co. Dublin,
		Swords Road and Coolock Lane,		Dublin 11,	K67 X8Y2
		Santry, Dublin 9		D11Y77P	
			The Estate of Ann Redhouse		First Stop Europe NV,
			(Deceased),		Kleine Kloosterstraat 10,
			c/o Howard Redhouse,		1932 Zaventem,
			Becker Campion Solicitors,		Belgium
			Unit 10,		
			34 Ushers Quay,		
			Dublin 8,		
			D08 XC9D		
					First Stop,
					Swords Road,
					Santry,
					Dublin 9,
					D09A9TT

# **Lands Being Permanently Acquired**

Number on		Description, and situation of land	Owners or Reputed Owners	Lessees or Reputed Lessees	Occupiers
map deposited at NTA					
1085(1).1c	Area (Ha):	0.00178			Independent Vet Care Ireland
(cont'd)	Area (m2):	17.8			Limited,
	Description:	Commercial			2 Shelbourne Buildings,
	County:	Dublin			Crampton Avenue,
	Address:	Commercial Units at corner of			Shelbourne Road,
		Swords Road and Coolock Lane,			Ballsbridge,
		Santry, Dublin 9			Dublin 4,
					D04 W3V6
					Romayos,
					Swords Road,
					Santry,
					Dublin 9,
					D09A9TT
1086(1).1c	Area (Ha):	0.01481	Carlton Hotel Dublin Airport	None	Owner(s)
	Area (m2):	148.1	Ltd.,		
	Description:	Commercial	12 Northbrook Road,		
	County:	Dublin	Ranelagh,		
	Address:	Carlton Hotel site to West of R132	Dublin 6		
		Swords Road, Dardistown, Co.			
		Dublin			

## **Lands Being Permanently Acquired**

Number on	Quantity,	Description, and situation of land	Owners or Reputed Owners	Lessees or Reputed Lessees	Occupiers
map deposited at NTA					
1086(1).1c (cont'd)	Area (Ha): Area (m2): Description: County: Address:	0.01481 148.1 Commercial Dublin Carlton Hotel site to West of R132 Swords Road, Dardistown, Co. Dublin	Dan Dooley Group Limited, c/o Pat Dooley & Gerry McDermott, Knocklong, Co. Limerick  Leycett Ltd., 12 Northbrook Road, Ranelagh, Dublin 6		Fingal County Council, County Hall, Main Street, Swords, Co. Dublin, K67 X8Y2
1087(1).1d	Area (Ha): Area (m2): Description: County: Address:	0.00135 13.5 House Garden Dublin Lands to front of Marymount, Swords Road, Swords Road, Co. Dublin, K67 T867	Di Lu, Marymount, Dardistown, Cloghran, Co. Dublin, K67 T867	None	Fingal County Council, County Hall, Main Street, Swords, Co. Dublin, K67 X8Y2

## **Lands Being Permanently Acquired**

Number on map	Quantity,	Description, and situation of land	Owners or Reputed Owners	Lessees or Reputed Lessees	Occupiers
deposited at					
NTA		T			
1087(1).1d	Area (Ha):	0.00135	Mr. John Hughes,		
(cont'd)	Area (m2):	13.5	Marymount,		
	Description:	House Garden	Swords Road,		
	County:	Dublin	Swords,		
	Address:	Lands to front of Marymount,	Co. Dublin,		
		Swords Road, Swords Road, Co.	K67T867		
		Dublin, K67 T867			
1088(1).1c	Area (Ha):	0.00478	Dan Dooley Group Limited,	None	Owner(s)
	Area (m2):	47.8	c/o Pat Dooley & Gerry		
	Description:	Commercial	McDermott,		
	County:	Dublin	Knocklong,		
	Address:	Lands at Value Van Rental, Swords	Co. Limerick		
		Road, Dardistown, Swords, Co.			
		Dublin			
			Value Van Rentals Limited,		
			Old Airport Road,		
			Cloghran,		
			Co. Dublin,		
			K67P2H4		
			K0/1 2114		

# **Lands Being Permanently Acquired**

Number on	Quantity,	Description, and situation of land	Owners or Reputed Owners	Lessees or Reputed Lessees	Occupiers
map deposited at NTA					
1089(1).1h	Area (Ha): Area (m2): Description: County: Address:	0.00309 30.9 Zoned Dublin Land on East Side of R132 Swords Road, Dardistown, Swords, Co. Dublin	Swords Road Investment Limited, c/o James Deane, The Company Secretary, Riverside One, Sir John Rogersons Quay, Dublin 2	None	Owner(s)
1090(1).1d	Area (Ha): Area (m2): Description: County: Address:	0.00252 25.2 House Garden Dublin Land and Vacant Buildings, East Side of R132, Swords Road, Dardistown, Swords, Co. Dublin	Collinstown Caravans Ltd., Airport Road, Dardistown, Cloghran, Co. Dublin	None	Owner(s)  Fingal County Council, County Hall, Main Street, Swords, Co. Dublin, K67 X8Y2

## **Lands Being Permanently Acquired**

Number on map	Quantity, Description, and situation of land  Owners or Reputed Owners	Owners or Reputed Owners	Lessees or Reputed Lessees	Occupiers	
deposited at NTA					
1091(1).1c	Area (Ha): Area (m2): Description: County: Address:	0.00038 3.8 Commercial Dublin Royal College of Surgeons Sports Ground, Swords Road, Swords, Co. Dublin	Royal College of Surgeons in Ireland, c/o Collette Power, 123 Saint Stephen's Green, Dublin 2, D02 YN77	None	Electricity Supply Board, ESB Head Office, 27 Fitzwilliam Street Lower, Dublin 2, D02KT92  Fingal County Council, County Hall, Main Street, Swords, Co. Dublin, K67 X8Y2
1091(2).1c	Area (Ha): Area (m2): Description: County: Address:	0.01647 164.7 Commercial Dublin Royal College of Surgeons Sports Ground, Swords Road, Swords, Co. Dublin	Royal College of Surgeons in Ireland, c/o Collette Power, 123 Saint Stephen's Green, Dublin 2, D02 YN77	None	Electricity Supply Board, ESB Head Office, 27 Fitzwilliam Street Lower, Dublin 2, D02KT92

## **Lands Being Permanently Acquired**

Number on map deposited at	Quantity,	Description, and situation of land	Owners or Reputed Owners	Lessees or Reputed Lessees	Occupiers
NTA					
1091(2).1c (cont'd)	Area (Ha): Area (m2): Description: County: Address:	0.01647 164.7 Commercial Dublin Royal College of Surgeons Sports Ground, Swords Road, Swords, Co. Dublin			Fingal County Council, County Hall, Main Street, Swords, Co. Dublin, K67 X8Y2
1091(4).1f	Area (Ha): Area (m2): Description: County: Address:	0.00395 39.5 Recreational Dublin Grass verge at RCSI Sports Ground, Swords Road, Dublin 9	Royal College of Surgeons in Ireland, c/o Collette Power, 123 Saint Stephen's Green, Dublin 2, D02 YN77	None	Electricity Supply Board, ESB Head Office, 27 Fitzwilliam Street Lower, Dublin 2, D02KT92  Fingal County Council, County Hall, Main Street, Swords, Co. Dublin, K67 X8Y2

# **Lands Being Permanently Acquired**

Number on		Description, and situation of land	Owners or Reputed Owners	Lessees or Reputed Lessees	
map deposited at NTA					
1092(1).1d	Area (Ha): Area (m2): Description: County: Address:	0.00305 30.5 House Garden Dublin Land and Vacant Dwelling on West Side of R132 Swords Road, Swords, Co. Dublin	Royal College of Surgeons in Ireland, c/o Collette Power, 123 Saint Stephen's Green, Dublin 2, D02 YN77	None	Owner(s)
1092(3).1d	Area (Ha): Area (m2): Description: County: Address:	0.00433 43.3 House Garden Dublin Collinstown Lodge, Swords Road, Swords, Co. Dublin, K67 H9W0	Royal College of Surgeons in Ireland, c/o Collette Power, 123 Saint Stephen's Green, Dublin 2, D02 YN77	None	Owner(s)
1093(1).1c	Area (Ha): Area (m2): Description: County: Address:	0.01196 119.6 Commercial Dublin Land to Front of Whitehall Colmcille GAA Club Cloghran Grounds, Swords Road, Turnapin Great, Co. Dublin	Michael Delaney, Thomas Loftus, Padraig Kelly, Laurence Clare, Dermot O' Sullivan, John Costelloe and James Roche, Whitehall Colmcille Gaa Club, Thorndale, Collins Avenue, Dublin 9, D09 W688	None	Fingal County Council, County Hall, Main Street, Swords, Co. Dublin, K67 X8Y2

# **Lands Being Permanently Acquired**

Number on	Quantity,	Description, and situation of land	Owners or Reputed Owners	<b>Lessees or Reputed Lessees</b>	Occupiers
map					
deposited at NTA					
1093(1).1c	Area (Ha):	0.01196	Mr. Michael Reynolds,		JCDecaux Ireland Ltd.,
(cont'd)	Area (m2):	119.6	Whitehall Colmcille GAA Club,		6 Sandyford Park,
	Description:	Commercial	Thorndale,		Burton Hall Road,
	County:	Dublin	Collins Avenue,		Leopardstown,
	Address:	Land to Front of Whitehall Colmcille	Whitehall,		Dublin 18,
		GAA Club Cloghran Grounds,	Dublin 9,		D18R2K3
		Swords Road, Turnapin Great, Co.	D09W688		
		Dublin			
			Whitehall Colmcille GAA Club, c/o The Company Secretary, Thorndale, Collins Avenue, Dublin 9, D09W688		Pzazz Media Ltd., Unit 11, Scurlockstown Business Park, Trim, Co. Meath, C15E793
1094(1).1c	Area (Ha):	0.00329	Fingal County Council,	None	Owner(s)
	Area (m2):	32.9	County Hall,		
	Description:	Commercial	Main Street,		
	County:	Dublin	Swords,		
	Address:	Skoda Car Garage, Annesley	Co. Dublin,		
		Williams, Swords Road, Swords, Co. Dublin	K67 X8Y2		

## **Lands Being Permanently Acquired**

Number on	Quantity,	Description, and situation of land	Owners or Reputed Owners	Lessees or Reputed Lessees	Occupiers
map deposited at NTA					
1094(1).1c	Area (Ha):	0.00329	Huntwave Company Unlimited		
(cont'd)	Area (m2):	32.9	Company,		
	Description:	Commercial	c/o James Williams,		
	County:	Dublin	Annesley,		
	Address:	Skoda Car Garage, Annesley	Swords Road,		
		Williams, Swords Road, Swords, Co.	Dublin 9,		
		Dublin	K67 XC58		
1095(1).1a	Area (Ha):	0.00287	Fingal County Council,	None	Electricity Supply Board,
	Area (m2):	28.7	County Hall,		ESB Head Office,
	Description:	Access Road	Main Street,		27 Fitzwilliam Street Lower,
	County:	Dublin	Swords,		Dublin 2,
	Address:	Glen Dimplex, Swords Road,	Co. Dublin,		D02KT92
		Swords, Co. Dublin	K67 X8Y2		
			Glen Dimplex Europe Holdings		Glen Dimplex Europe
			Ltd.,		Holdings Ltd.,
			Airport Road,		Airport Road,
			Cloghran,		Cloghran,
			Co. Dublin,		Co. Dublin,
			K67VE08		K67VE08

## **Lands Being Permanently Acquired**

Number on		Description, and situation of land	Owners or Reputed Owners	Lessees or Reputed Lessees	Occupiers
map deposited at NTA					
1095(1).1a (cont'd)	Area (Ha): Area (m2): Description: County: Address:	0.00287 28.7 Access Road Dublin Glen Dimplex, Swords Road, Swords, Co. Dublin			Glen Dimplex Ireland Unlimited Company, Airport Road, Cloghran, Co. Dublin, K67DT89  JCDecaux Ireland Ltd., 6 Sandyford Park, Burton Hall Road, Leopardstown, Dublin 18, D18R2K3
1095(2).1c	Area (Ha): Area (m2): Description: County: Address:	0.00140 14.0 Commercial Dublin Glen Dimplex, Swords Road, Swords, Co. Dublin	Fingal County Council, County Hall, Main Street, Swords, Co. Dublin, K67 X8Y2	None	Electricity Supply Board, ESB Head Office, 27 Fitzwilliam Street Lower, Dublin 2, D02KT92

## **Lands Being Permanently Acquired**

Quantity.	Description, and situation of land	Owners or Reputed Owners	Lessees or Reputed Lessees	Occupiers
Quantity,	Description, and Situation of land	owners of Reputed Owners	Lessees of Reputed Lessees	occupiers
Area (Ha):	0.00140	Glen Dimplex Europe Holdings		Glen Dimplex Europe
Area (m2):	14.0	Ltd.,		Holdings Ltd.,
Description:	Commercial	Airport Road,		Airport Road,
County:	Dublin	Cloghran,		Cloghran,
Address:	Glen Dimplex, Swords Road,	Co. Dublin,		Co. Dublin,
	Swords, Co. Dublin	K67VE08		K67VE08
				Glen Dimplex Ireland
				Unlimited Company,
				Airport Road,
				Cloghran,
				Co. Dublin,
				K67DT89
				JCDecaux Ireland Ltd.,
				6 Sandyford Park,
				Burton Hall Road,
				Leopardstown,
				Dublin 18,
				D18R2K3
	Area (Ha): Area (m2): Description: County:	Area (m2): 14.0 Description: Commercial County: Dublin Address: Glen Dimplex, Swords Road,	Area (Ha): O.00140 Area (m2): Description: Commercial County: Dublin Cloghran, Address: Glen Dimplex Europe Holdings Ltd., Airport Road, Cloghran, Cloghran, Co. Dublin,	Area (Ha): 0.00140 Glen Dimplex Europe Holdings Area (m2): 14.0 Ltd., Description: Commercial Airport Road, County: Dublin Cloghran, Address: Glen Dimplex, Swords Road, Co. Dublin,

# **Lands Being Permanently Acquired**

Number on map	Quantity,	Description, and situation of land	Owners or Reputed Owners	Lessees or Reputed Lessees	Occupiers
deposited at NTA					
1097(1).1d	Area (Ha): Area (m2): Description: County: Address:	0.00451 45.1 House Garden Dublin East side of R132 Swords Road, Dardistown, Swords, Co. Dublin	Di Lu, Marymount, Dardistown, Cloghran, Co. Dublin, K67 T867  Mr. John Hughes, Marymount, Swords Road, Swords, Co. Dublin, K67T867  Swords Road Investment Limited, c/o James Deane, The Company Secretary, Riverside One, Sir John Rogersons Quay, Dublin 2	None	Fingal County Council, County Hall, Main Street, Swords, Co. Dublin, K67 X8Y2

## **Lands Being Permanently Acquired**

Number on	Quantity,	Description, and situation of land	Owners or Reputed Owners	Lessees or Reputed Lessees	Occupiers
map					
deposited at					
NTA					
1098(1).1d	Area (Ha):	0.00182	Fingal County Council,	None	Owner(s)
	Area (m2):	18.2	County Hall,		
	Description:	House Garden	Main Street,		
	County:	Dublin	Swords,		
	Address:	East side of R132 Swords Road,	Co. Dublin,		
		Dardistown, Swords, Co. Dublin	K67 X8Y2		
			Swords Road Investment		
			Limited,		
			c/o James Deane,		
			The Company Secretary,		
			Riverside One,		
			Sir John Rogersons Quay,		
			Dublin 2		
1098(2).1h	Area (Ha):	0.00146	Fingal County Council,	None	Owner(s)
	Area (m2):	14.6	County Hall,		
	Description:	Zoned	Main Street,		
	County:	Dublin	Swords,		
	Address:	East side of R132 Swords Road,	Co. Dublin,		
		Dardistown, Swords, Co. Dublin	K67 X8Y2		

# **Lands Being Permanently Acquired**

Quantity,	Description, and situation of land	Owners or Reputed Owners	Lessees or Reputed Lessees	Occupiers
Area (Ha):	0.00146	Swords Road Investment		
Area (m2):	14.6	Limited,		
Description:	Zoned	c/o James Deane,		
County:	Dublin	The Company Secretary,		
Address:	East side of R132 Swords Road,	Riverside One,		
	Dardistown, Swords, Co. Dublin	Sir John Rogersons Quay,		
		Dublin 2		
Area (Ha):	0.00936	Fingal County Council,	None	Owner(s)
Area (m2):	93.6	County Hall,		
	Zoned	Main Street,		
County:	Dublin	Swords,		
Address:	East side of R132 Swords Road,	Co. Dublin,		
	Dardistown, Swords, Co. Dublin	K67 X8Y2		
		Swords Road Investment		
		Limited,		
		c/o James Deane,		
		The Company Secretary,		
		Riverside One,		
		Sir John Rogersons Quay,		
		Dublin 2		
	Area (Ha): Area (m2): Description: County: Address:  Area (Ha): Area (m2): Description: County:	Area (m2): Description: County: Address: Dublin East side of R132 Swords Road, Dardistown, Swords, Co. Dublin  Area (Ha): Area (m2): Description: County: Dublin East side of R132 Swords Road, Dardistown, Swords, Co. Dublin	Area (Ha): Area (m2): Description: County: Address:  Area (Ha): Dardistown, Swords, Co. Dublin  Area (m2): Dublin East side of R132 Swords Road, Dardistown, Swords, Co. Dublin  Area (Ha): Area (Ha): Area (m2): Description: County: Dublin  Area (m2): Description: County: Dublin East side of R132 Swords Road, Dardistown, Swords, Co. Dublin  Area (m3): Description: County: Dublin East side of R132 Swords Road, Dardistown, Swords, Co. Dublin  East side of R132 Swords Road, Dardistown, Swords, Co. Dublin  K67 X8Y2  Swords Road Investment Limited, c/o James Deane, The Company Secretary, Riverside One, Sir John Rogersons Quay,	Area (Ha): Area (m2): Description: County: Address: Dardistown, Swords, Co. Dublin Description: Zoned Dardistown, Swords, Co. Dublin Description: County: Area (Ha): Area (Ha): Dardistown, Swords, Co. Dublin Description: County: Description: County: Dublin Description: County: Dublin Description: County: Address: Dublin Dardistown, Swords, Co. Dublin Dublin Dublin Dublin Swords, Co. Dublin, K67 X8Y2 Swords Road Investment Limited, Co. Dublin, K67 X8Y2 Swords Road Investment Limited, Co. James Deane, The Company Secretary, Riverside One, Sir John Rogersons Quay, Dublin Swords, Co. Dublin, K67 X8Y2

# **Lands Being Permanently Acquired**

Number on map deposited at NTA	Quantity,	Description, and situation of land	Owners or Reputed Owners	Lessees or Reputed Lessees	Occupiers
1099(1).1c	Area (Ha): Area (m2): Description: County: Address:	0.01443 144.3 Commercial Dublin AIB, Swords Road, Dublin 9, D09 DH56	Allied Irish Banks PLC, c/o Gareth Flinter/Roy Bardsley, Block H, Central Park, Dublin 18, Dublin, D18CK74	None	Owner(s)
1100(1).1d	Area (Ha): Area (m2): Description: County: Address:	0.00859 85.9 House Garden Dublin 1 Magenta Crescent, Dublin 9, D09 CH28	Dublin City Council, Civic Offices, Wood Quay, Dublin 8, D08 RF3F  Mr. Daniel Butler, 1 Magenta Crescent, Dublin 9, D09CH28	None	Owner(s)

# **Lands Being Permanently Acquired**

Number on map deposited at		Description, and situation of land	Owners or Reputed Owners	Lessees or Reputed Lessees	Occupiers
NTA					
1100(1).1d	Area (Ha):	0.00859	Mrs. Lucie Butler,		
(cont'd)	Area (m2):	85.9	1 Magenta Crescent,		
	Description:	House Garden	Dublin 9,		
	County:	Dublin	D09CH28		
	Address:	1 Magenta Crescent, Dublin 9, D09			
		CH28			
1101(01).1i	Area (Ha):	0.00492	Dublin City Council,	None	Owner(s)
	Area (m2):	49.2	Civic Offices,		
	Description:	Community	Wood Quay,		
	County:	Dublin	Dublin 8,		
	Address:	Entrance to Magenta Crescent,	D08 RF3F		
		Santry, Dublin 9			
1101(03).1i	Area (Ha):	0.00101	Dublin City Council,	None	Owner(s)
	Area (m2):	10.1	Civic Offices,		
	Description:	Community	Wood Quay,		
	County:	Dublin	Dublin 8,		
	Address:	Pavement at Pedestrian entrance to	D08 RF3F		
		Holy Child Church car park,			
		Whitehall, Dublin 9			

## **Lands Being Permanently Acquired**

Number on	Quantity,	Description, and situation of land	Owners or Reputed Owners	Lessees or Reputed Lessees	Occupiers
map deposited at NTA					
1101(05).1i	Area (Ha): Area (m2): Description: County: Address:	0.03978 397.8 Community Dublin Green area and Swords Road, Co. Dublin	Dublin City Council, Civic Offices, Wood Quay, Dublin 8, D08 RF3F	None	Owner(s)
1101(06).1i	Area (Ha): Area (m2): Description: County: Address:	0.05350 535.0 Community Dublin Grass verge at Whitehall Junction, Whitehall, Dublin 9	Dublin City Council, Civic Offices, Wood Quay, Dublin 8, D08 RF3F	None	Owner(s)
1101(07).1i	Area (Ha): Area (m2): Description: County: Address:	0.00162 16.2 Community Dublin Green area at Collins Avenue, Whitehall, Dublin 9	Dublin City Council, Civic Offices, Wood Quay, Dublin 8, D08 RF3F	None	Owner(s)

# **Lands Being Permanently Acquired**

Number on		tity, Description, and situation of land	Owners or Reputed Owners	Lessees or Reputed Lessees	Occupiers
map deposited at NTA					_
1101(08).1i	Area (Ha): Area (m2): Description: County: Address:	0.04734 473.4 Community Dublin Green verge & embankment of N1 at slip road to Swords Road, Dublin 9	Dublin City Council, Civic Offices, Wood Quay, Dublin 8, D08 RF3F	None	Owner(s)
1101(10).1f	Area (Ha): Area (m2): Description: County: Address:	0.05239 523.9 Recreational Dublin Park to West Side of Drumcondra Road Lower at Junction with Botanic Avenue, Drumcondra, Dublin 9	Dublin City Council, Civic Offices, Wood Quay, Dublin 8, D08 RF3F	None	Owner(s)
1101(11).1z	Area (Ha): Area (m2): Description: County: Address:	0.01046 104.6 Airspace Dublin Park to West Side of Drumcondra Road Lower at Junction with Botanic Avenue, Drumcondra, Dublin 9 Freehold acquisition of airspace from a level of 7.568m above Ordnance Datum Malin Head. Shown as hatched area on deposit map.	Dublin City Council, Civic Offices, Wood Quay, Dublin 8, D08 RF3F	None	Owner(s)

## **Lands Being Permanently Acquired**

Number on map	Quantity, Description, and situation of land		Quantity, Description, and situation of land  Owners or Reputed Owners	Lessees or Reputed Lessees	Occupiers
deposited at NTA					
1101(14).1i	Area (Ha): Area (m2): Description: County: Address:	0.01404 140.4 Community Dublin Green area along Drumcondra Road Lower, Dublin 9	Dublin City Council, Civic Offices, Wood Quay, Dublin 8, D08 RF3F	None	Owner(s)
1101(17).1i	Area (Ha): Area (m2): Description: County: Address:	0.01566 156.6 Community Dublin Green area along Drumcondra Road Lower, Dublin 9	Dublin City Council, Civic Offices, Wood Quay, Dublin 8, D08 RF3F	None	Owner(s)
1101(19).1i	Area (Ha): Area (m2): Description: County: Address:	0.00031 3.1 Community Dublin Green area along Drumcondra Road Lower, Dublin 9	Dublin City Council, Civic Offices, Wood Quay, Dublin 8, D08 RF3F	None	Owner(s)

## **Lands Being Permanently Acquired**

Number on	Quantity,	Description, and situation of land	Owners or Reputed Owners	Lessees or Reputed Lessees	Occupiers
map					
deposited at					
NTA					
1101(20).1i	Area (Ha):	0.00102	Dublin City Council,	None	Owner(s)
	Area (m2):	10.2	Civic Offices,		
	Description:	Community	Wood Quay,		
	County:	Dublin	Dublin 8,		
	Address:	Green area along Drumcondra Road	D08 RF3F		
		Lower, Dublin 9			
1101(21).1i	Area (Ha):	0.00058	Dublin City Council,	None	Owner(s)
	Area (m2):	5.8	Civic Offices,		
	Description:	Community	Wood Quay,		
	County:	Dublin	Dublin 8,		
	Address:	Green area along Drumcondra Road	D08 RF3F		
		Lower, Dublin 9			
1102(1).1a	Area (Ha):	0.00330	Mr. John Lawrence,	None	Owner(s)
	Area (m2):	33.0	Springhill,		
	Description:	Access Road	Killiney,		
	County:	Dublin	Co. Dublin		
	Address:	Magenta Hall, Santry, Dublin 9			

## **Lands Being Permanently Acquired**

or Reputed Lessees Occupiers
Electricity Supply Board,
ESB Head Office,
27 Fitzwilliam Street Lower,
Dublin 2,
D02KT92

# **Lands Being Permanently Acquired**

Number on		Description, and situation of land	Owners or Reputed Owners	Lessees or Reputed Lessees	Occupiers
map					
deposited at NTA					
1102(1).1a	Area (Ha):	0.00330	The Green Dale Building		
(cont'd)	Area (m2):	33.0	Company (Dissolved		
	Description:	Access Road	Company),		
	County:	Dublin	c/o Minister for Public		
	Address:	Magenta Hall, Santry, Dublin 9	Expenditure and Reform,		
			c/o Nelius Lynch/Philip Byrne,		
			Office of Public Works,		
			Jonathan Swift Street,		
			Trim,		
			Co. Meath C15 NX36		
1102(2).1a	Area (Ha):	0.00151	Mr. John Lawrence,	None	Owner(s)
	Area (m2):	15.1	Springhill,		
	Description:	Access Road	Killiney,		
	County:	Dublin	Co. Dublin		
	Address:	Magenta Hall, Santry, Dublin 9			
			Ms. Rosemarie Costello,		Electricity Supply Board,
			c/o Doyle And Company,		ESB Head Office,
			123 Cabra Road,		27 Fitzwilliam Street Lower,
			Dublin 7,		Dublin 2,
			D07CY91		D02KT92

# **Lands Being Permanently Acquired**

Number on	Quantity,	Description, and situation of land	Owners or Reputed Owners	<b>Lessees or Reputed Lessees</b>	Occupiers
map					
deposited at					
NTA		T			
1102(2).1a	Area (Ha):	0.00151	Ms. Siofra Hearne,		
(cont'd)	Area (m2):	15.1	c/o Doyle And Company,		
	Description:	Access Road	123 Cabra Road,		
	County:	Dublin	Dublin 7,		
	Address:	Magenta Hall, Santry, Dublin 9	D07CY91		
			Regalink Trust,		
			36 Fitzwilliam Square West,		
			Dublin 2,		
			D02 HX82		
			The Green Dale Building		
			Company (Dissolved		
			Company),		
			c/o Minister for Public		
			Expenditure and Reform,		
			c/o Nelius Lynch/Philip Byrne,		
			Office of Public Works,		
			Jonathan Swift Street,		
			Trim,		
			Co. Meath C15 NX36		

## **Lands Being Permanently Acquired**

Number on		Description, and situation of land	Owners or Reputed Owners	Lessees or Reputed Lessees	Occupiers
map	Quantity,	Description, and situation of faire	Owners of Reputeu Owners	Lessees of Reputed Lessees	occupiers
deposited at					
NTA					
1102(3).1i	Area (Ha): Area (m2):	0.23104 2310.4	Mr. John Lawrence, Springhill,	None	Owner(s)
	Description:	Community	Killiney,		
	County:	Dublin	Co. Dublin		
	Address:	Magenta Hall, Santry, Dublin 9			
			Ms. Rosemarie Costello, c/o Doyle And Company, 123 Cabra Road, Dublin 7, D07CY91  Ms. Siofra Hearne, c/o Doyle And Company, 123 Cabra Road, Dublin 7, D07CY91		Electricity Supply Board, ESB Head Office, 27 Fitzwilliam Street Lower, Dublin 2, D02KT92

# **Lands Being Permanently Acquired**

Number on		Description, and situation of land	Owners or Reputed Owners	Lessees or Reputed Lessees	Occupiers
map deposited at NTA					
1102(3).1i (cont'd)	Area (Ha): Area (m2): Description: County: Address:	0.23104 2310.4 Community Dublin Magenta Hall, Santry, Dublin 9	Regalink Trust, 36 Fitzwilliam Square West, Dublin 2, D02 HX82  The Green Dale Building Company (Dissolved Company), c/o Minister for Public Expenditure and Reform, c/o Nelius Lynch/Philip Byrne, Office of Public Works, Jonathan Swift Street, Trim, Co. Meath C15 NX36		
1103(1).1c	Area (Ha): Area (m2): Description: County: Address:	0.01153 115.3 Commercial Dublin Site with vacant buildings on West Side of Swords Road, Santry, Co. Dublin, D09 C623	Caltrack Ltd, c/o Brian Kennedy, 5th Floor Embassy House, Herbert Park Lane, Ballsbridge, Dublin 4, D09 H6Y0	None	Owner(s)

# **Lands Being Permanently Acquired**

Number on	Quantity,	Description, and situation of land	Owners or Reputed Owners	Lessees or Reputed Lessees	Occupiers
map deposited at NTA					1
1103(1).1c	Area (Ha):	0.01153	MKN Investments Limited,		
(cont'd)	Area (m2):	115.3	Unit 18/19,		
	Description:	Commercial	The Seapoint Building,		
	County:	Dublin	44/45 Clontarf Road,		
	Address:	Site with vacant buildings on West	Dublin 3,		
		Side of Swords Road, Santry, Co.	D03XD77		
		Dublin, D09 C623			
1104(1).1c	Area (Ha):	0.00221	Caltrack Ltd,	None	Owner(s)
	Area (m2):	22.1	c/o Brian Kennedy,		
	Description:	Commercial	5th Floor Embassy House,		
	County:	Dublin	Herbert Park Lane,		
	Address:	Green space & footpath at Santry	Ballsbridge,		
		Hall Industrial Estate, Santry, Dublin	Dublin 4,		
		9	D09 H6Y0		
			MKN Investments Limited,		Motorola Ireland Ltd.,
			Unit 18/19,		Santry Hall Industrial Estate,
			The Seapoint Building,		Swords Road,
			44/45 Clontarf Road,		Swords,
			Dublin 3,		Dublin 9
			D03XD77		
I					

## **Lands Being Permanently Acquired**

Number on	Quantity,	Description, and situation of land	Owners or Reputed Owners	Lessees or Reputed Lessees	Occupiers
map deposited at NTA	,	• /	•	•	•
1104(1).1c (cont'd)	Area (Ha): Area (m2): Description: County: Address:	0.00221 22.1 Commercial Dublin Green space & footpath at Santry Hall Industrial Estate, Santry, Dublin 9			Rohan Caravans Ltd., Santry Hall Industrial Estate, Swords Road, Santry, Dublin 9  Santry Hall Management Company Limited, 19 Fitzwilliam Place, Dublin 2, D02FP71  Sheronne Ltd., Molloy & Sherry, Bond Road, Alexandra Quay, Dublin 3

## **Lands Being Permanently Acquired**

Number on	Quantity,	Description, and situation of land	Owners or Reputed Owners	Lessees or Reputed Lessees	Occupiers
map deposited at NTA					
1104(3).1a	Area (Ha): Area (m2): Description: County: Address:	0.01146 114.6 Access Road Dublin Green space at Santry Hall Industrial Estate, Santry, Dublin 9	Caltrack Ltd, c/o Brian Kennedy, 5th Floor Embassy House, Herbert Park Lane, Ballsbridge, Dublin 4, D09 H6Y0  MKN Investments Limited, Unit 18/19, The Seapoint Building, 44/45 Clontarf Road, Dublin 3, D03XD77	None	Owner(s)  Motorola Ireland Ltd., Santry Hall Industrial Estate, Swords Road, Swords, Dublin 9  Rohan Caravans Ltd., Santry Hall Industrial Estate, Swords Road, Santry, Dublin 9

## **Lands Being Permanently Acquired**

Number on		Description, and situation of land	Owners or Reputed Owners	Lessees or Reputed Lessees	Occupiers
map deposited at		• /	•	•	
NTA					
1104(3).1a	Area (Ha):	0.01146			Santry Hall Management
(cont'd)	Area (m2):	114.6			Company Limited,
	Description:	Access Road			19 Fitzwilliam Place,
	County:	Dublin			Dublin 2,
	Address:	Green space at Santry Hall Industrial			D02FP71
		Estate, Santry, Dublin 9			
					Sheronne Ltd.,
					Molloy & Sherry,
					Bond Road,
					Alexandra Quay,
					Dublin 3
1104(4).1c	Area (Ha):	0.00008	Caltrack Ltd,	None	Owner(s)
	Area (m2):	0.8	c/o Brian Kennedy,		
	Description:	Commercial	5th Floor Embassy House,		
	County:	Dublin	Herbert Park Lane,		
	Address:	Green space at Santry Hall Industrial	Ballsbridge,		
		Estate, Santry, Dublin 9	Dublin 4,		
		•	D09 H6Y0		

## **Lands Being Permanently Acquired**

Number on		Description, and situation of land	Owners or Reputed Owners	Lessees or Reputed Lessees	Occupiers
map	Quantity,	Description, and situation of land	Owners of Reputeu Owners	Lessees of Reputeu Lessees	Occupiers
deposited at					
NTA					
1104(4).1c	Area (Ha):	0.00008	MKN Investments Limited,		Motorola Ireland Ltd.,
(cont'd)	Area (m2):	0.8	Unit 18/19,		Santry Hall Industrial Estate,
	Description:	Commercial	The Seapoint Building,		Swords Road,
	County:	Dublin	44/45 Clontarf Road,		Swords,
	Address:	Green space at Santry Hall Industrial	Dublin 3,		Dublin 9
		Estate, Santry, Dublin 9	D03XD77		
					Rohan Caravans Ltd.,
					Santry Hall Industrial Estate,
					Swords Road,
					Santry,
					Dublin 9
					Santry Hall Management
					Company Limited,
					19 Fitzwilliam Place,
					Dublin 2,
					D02FP71

## **Lands Being Permanently Acquired**

Number on	Quantity,	Description, and situation of land	Owners or Reputed Owners	Lessees or Reputed Lessees	Occupiers
map deposited at NTA					
1104(4).1c (cont'd)	Area (Ha): Area (m2): Description: County: Address:	0.00008 0.8 Commercial Dublin Green space at Santry Hall Industrial Estate, Santry, Dublin 9			Sheronne Ltd., Molloy & Sherry, Bond Road, Alexandra Quay, Dublin 3
1105(1).1c	Area (Ha): Area (m2): Description: County: Address:	0.00030 3.0 Commercial Dublin Maxol, 309 Swords Road, Dublin 9, D09H7F9	Santry Motor Sales, c/o Gerard Rapple, 313 Swords Road, Dublin 9, D09V6X9  Santry Motor Sales, c/o Michael O'Brien,	Maxol Limited, c/o Mr. Declan Brady, 3 Custom House Plaza, Harbourmaster Place, IFSC, D01 VY76	Choung Tich Lien, The Mekong, 307 Swords Road, Dublin 9, D09H9F5  Glamour Geek Beauty, 313 Swords Road,
			313 Swords Road, Whitehall, Dublin 9, D09V6X9		Dublin 9, D09V6X9

## **Lands Being Permanently Acquired**

Number on	Quantity,	Description, and situation of land	Owners or Reputed Owners	Lessees or Reputed Lessees	Occupiers
map deposited at NTA					
1105(1).1c (cont'd)	Area (Ha): Area (m2): Description: County: Address:	0.00030 3.0 Commercial Dublin Maxol, 309 Swords Road, Dublin 9, D09H7F9			Hayley Murphy, DC Therapy Limited, 309 Swords Road, Dublin 9, D09H7F9  Mr. Dean Curran, DC Therapy, 309 Swords Road, Dublin 9, D09H7F9  Swords Road Express Shop, c/o Declan Brady, 309 Swords Road, Whitehall, Dublin 9, D09H7F9

## **Lands Being Permanently Acquired**

Number on	Quantity,	Description, and situation of land	Owners or Reputed Owners	Lessees or Reputed Lessees	Occupiers
map deposited at NTA					
1105(1).1c (cont'd)	Area (Ha): Area (m2): Description: County: Address:	0.00030 3.0 Commercial Dublin Maxol, 309 Swords Road, Dublin 9, D09H7F9			The Owner, The Berkeley Barbers, 309 Swords Road, Dublin 9, D09H7F9  The Owner, The Waverley Academy, 313 Swords Road, Dublin 9, D09V6X9  We Buy Clothes Limited, Unit 1, No. 22 Duleek Business Park, Duleek, Co. Meath, A92 XN12

## **Lands Being Permanently Acquired**

Number on map	Quantity,	Description, and situation of land	Owners or Reputed Owners	<b>Lessees or Reputed Lessees</b>	Occupiers
deposited at NTA					
1106(1).1d	Area (Ha): Area (m2): Description: County: Address:	0.00027 2.7 House Garden Dublin 305 Swords Road, Santry, Co. Dublin	Mr. Gerard Rapple, 305 Swords Road, Dublin 9, D09 XR83  Mrs. Teresa Rapple, 305 Swords Road, Dublin 9, D09 XR83	None	Owner(s)
1107(1).1d	Area (Ha): Area (m2): Description: County: Address:	0.00100 10.0 House Garden Dublin Cnocán An Rince, 303 Swords Road, Dublin 9, D09 X5W6	Mr. Joseph Foley, Cnocán An Rince, 303 Swords Road, Dublin 9, D09 X5W6	None	Owner(s)

### **Lands Being Permanently Acquired**

Number on	Quantity,	Description, and situation of land	Owners or Reputed Owners	Lessees or Reputed Lessees	Occupiers
map deposited at NTA					
1107(1).1d	Area (Ha):	0.00100	Ms. Anne O'Rourke,		
(cont'd)	Area (m2):	10.0	Cnocán An Rince,		
	Description:	House Garden	303 Swords Road,		
	County:	Dublin	Dublin 9,		
	Address:	Cnocán An Rince, 303 Swords Road,	D09 X5W6		
		Dublin 9, D09 X5W6			
1108(1).1a	Area (Ha):	0.00038	The Estate of Patrick Charles	None	Owner(s)
	Area (m2):	3.8	Dolan,		
	Description:	Access Road	Ruthville,		
	County:	Dublin	Philipsburgh Avenue,		
	Address:	Laneway surrounding numbers 277 to	Dublin 3		
		301 Swords Road, Santry, Co. Dublin			
					Ankan Dutta,
					293 Swords Road,
					Santry,
					Dublin 9,
					D09KW18

### **Lands Being Permanently Acquired**

Number on	Quantity,	Description, and situation of land	Owners or Reputed Owners	<b>Lessees or Reputed Lessees</b>	Occupiers
map deposited at NTA					
1108(1).1a	Area (Ha):	0.00038			Dublin City Council,
(cont'd)	Area (m2):	3.8			Civic Offices,
	Description:	Access Road			Wood Quay,
	County:	Dublin			Dublin 8,
	Address:	Laneway surrounding numbers 277 to			D08 RF3F
		301 Swords Road, Santry, Co. Dublin			
					Fund Star Properties Ltd.,
					1 Terenure Place,
					Terenure,
					Dublin 6W
					L.C. Transport,
					C/o Louis Cottell,
					56 Shanboley Road,
					Beaumont,
					Dublin 9,
					D09VR72

### **Lands Being Permanently Acquired**

Number on	Quantity,	Description, and situation of land	Owners or Reputed Owners	<b>Lessees or Reputed Lessees</b>	Occupiers
map deposited at NTA					
NTA 1108(1).1a (cont'd)	Area (Ha): Area (m2): Description: County: Address:	0.00038 3.8 Access Road Dublin Laneway surrounding numbers 277 to 301 Swords Road, Santry, Co. Dublin			Mr. Brendan Hawkins, 281 Swords Road, Santry, Dublin 9, D09R5C6  Mr. Edward Gallagher, 283 Swords Road, Dublin 9, D09YN81  Mr. Eoin Byrne and Ms. Nicola Moore, c/o Farrell McElwee Solicitors,
					1 Maryborough Street, Graiguecullen, Carlow, R93 P4A9

### **Lands Being Permanently Acquired**

Number on	Quantity,	Description, and situation of land	Owners or Reputed Owners	Lessees or Reputed Lessees	Occupiers
map					
deposited at					
NTA					
1108(1).1a	Area (Ha):	0.00038			Mr. Eoin Byrne,
(cont'd)	Area (m2):	3.8			295 Swords Road,
	Description:	Access Road			Dublin 9,
	County:	Dublin			D09TW14
	Address:	Laneway surrounding numbers 277 to			
		301 Swords Road, Santry, Co. Dublin			
					Mr. Joseph O'Doherty,
					Hillcrest',
					285 Swords Road,
					Santry,
					Dublin 9,
					D09E0A2
					Mr. Louis Cottell,
					•
					277 Swords Road,
					Dublin 9,
					D09FN32

### **Lands Being Permanently Acquired**

Number on	Quantity,	Description, and situation of land	Owners or Reputed Owners	Lessees or Reputed Lessees	Occupiers
map deposited at NTA					
1108(1).1a (cont'd)	Area (Ha): Area (m2): Description: County: Address:	0.00038 3.8 Access Road Dublin Laneway surrounding numbers 277 to			Mr. Robert J. Walsh, 291 Swords Road, Santry, Dublin 9, D09K589
		301 Swords Road, Santry, Co. Dublin			Mr. Vincent O'Doherty, Hillcrest', 285 Swords Road, Santry, Dublin 9, D09E0A2
					Ms. Adrienne Ralph, Saint Frances, 289 Swords Road, Dublin 9, D09YP59

### **Lands Being Permanently Acquired**

Number on	Quantity,	Description, and situation of land	Owners or Reputed Owners	Lessees or Reputed Lessees	Occupiers
map					
deposited at					
NTA					
1108(1).1a	Area (Ha):	0.00038			Ms. Brigid White,
(cont'd)	Area (m2):	3.8			Glenvale,
	Description:	Access Road			287 Swords Road,
	County:	Dublin			Dublin 9,
	Address:	Laneway surrounding numbers 277 to			D09 T207
		301 Swords Road, Santry, Co. Dublin			
					Ms. Carmel Gallagher, 283 Swords Road, Dublin 9, D09 YN81
					Ms. Daniela Cintra Fonseca, 279 Swords Road, Dublin 9, D09 W102

### **Lands Being Permanently Acquired**

Number on	Quantity,	Description, and situation of land	Owners or Reputed Owners	Lessees or Reputed Lessees	Occupiers
map					
deposited at					
NTA					
1108(1).1a	Area (Ha):	0.00038			Ms. Jennifer Cottell,
(cont'd)	Area (m2):	3.8			277 Swords Road,
	Description:	Access Road			Dublin 9,
	County:	Dublin			D09FN32
	Address:	Laneway surrounding numbers 277 to			
		301 Swords Road, Santry, Co. Dublin			
					Ms. Lynda Lawlor,
					301 Swords Road,
					Dublin 9,
					D09EP84
					Ms. Nicola Moore,
					295 Swords Road,
					Dublin 9,
					D09TW14

### **Lands Being Permanently Acquired**

Number on	Quantity,	Description, and situation of land	Owners or Reputed Owners	Lessees or Reputed Lessees	Occupiers
map					
deposited at					
NTA					
1108(1).1a	Area (Ha):	0.00038			Ms. Pamela Gallagher,
(cont'd)	Area (m2):	3.8			283 Swords Road,
	Description:	Access Road			Dublin 9,
	County:	Dublin			D09YN81
	Address:	Laneway surrounding numbers 277 to			
		301 Swords Road, Santry, Co. Dublin			
					Ms. Roberta Tuck,
					297 Swords Road,
					Dublin 9,
					D09 HD63
					Ms. Sharon Lynn,
					295 Swords Road,
					Dublin 9,
					D09 TW14

### **Lands Being Permanently Acquired**

Number on	Quantity,	Description, and situation of land	Owners or Reputed Owners	Lessees or Reputed Lessees	Occupiers
map deposited at NTA					
1108(1).1a	Area (Ha):	0.00038			Ms. Sheila White,
(cont'd)	Area (m2): Description: County:	3.8 Access Road Dublin			Glenvale, 287 Swords Road, Dublin 9,
	Address:	Laneway surrounding numbers 277 to 301 Swords Road, Santry, Co. Dublin			D09T207
					Samarpita Dutta, 293 Swords Road, Santry, Dublin 9, D09KW18
					The Estate of Vera Brophy, c/o John Casey, South Winds, Dublin Road, Naas, Co. Kildare

### **Lands Being Permanently Acquired**

Number on		Description, and situation of land	Owners or Reputed Owners	Lessees or Reputed Lessees	Occupiers
map deposited at NTA		• /	-		·
1109(1).1d	Area (Ha): Area (m2): Description: County: Address:	0.00088 8.8 House Garden Dublin 301 Swords Road, Dublin 9, D09EP84	Ms. Lynda Lawlor, 301 Swords Road, Dublin 9, D09EP84  The Estate of Vera Brophy, c/o John Casey, South Winds, Dublin Road, Naas, Co. Kildare	None	Owner(s)
1110(1).1d	Area (Ha): Area (m2): Description: County: Address:	0.00074 7.4 House Garden Dublin 299 Swords Road, Dublin 9, D09 C586	Fund Star Properties Ltd., 1 Terenure Place, Terenure, Dublin 6W	None	The Occupier, 299 Swords Road, Santry, Dublin 9, D09C586

### **Lands Being Permanently Acquired**

Number on	Quantity,	Description, and situation of land	Owners or Reputed Owners	<b>Lessees or Reputed Lessees</b>	Occupiers
map					
deposited at					
NTA					
1111(1).1d	Area (Ha):	0.00104	Ms. Roberta Tuck,	None	Owner(s)
	Area (m2):	10.4	297 Swords Road,		
	Description:	House Garden	Dublin 9,		
	County:	Dublin	D09 HD63		
	Address:	297 Swords Road, Dublin 9, D09			
		HD63			
1110/1\ 11	A (II)	0.00104	M.E. B. IM. W. I	NY.	0 ()
1112(1).1d	Area (Ha):	0.00104	Mr. Eoin Byrne and Ms. Nicola	None	Owner(s)
	Area (m2):	10.4	Moore,		
	Description:	House Garden	c/o Farrell McElwee Solicitors,		
	County:	Dublin	1 Maryborough Street,		
	Address:	295 Swords Road, Dublin 9, D09	Graiguecullen,		
		TW14	Carlow,		
			R93 P4A9		
			Mr. Eoin Byrne,		
			295 Swords Road,		
			Dublin 9,		
			D09TW14		

### **Lands Being Permanently Acquired**

Number on	Quantity,	Description, and situation of land	Owners or Reputed Owners	Lessees or Reputed Lessees	Occupiers
map					
deposited at					
NTA		I a aadad			
1112(1).1d	Area (Ha):	0.00104	Ms. Nicola Moore,		
(cont'd)	Area (m2):	10.4	295 Swords Road,		
	Description:	House Garden	Dublin 9,		
	County:	Dublin	D09TW14		
	Address:	295 Swords Road, Dublin 9, D09			
		TW14			
			Ms. Sharon Lynn,		
			295 Swords Road,		
			Dublin 9,		
			D09 TW14		
1113(1).1d	Area (Ha):	0.00117	Ankan Dutta,	None	Owner(s)
	Area (m2):	11.7	293 Swords Road,		
	Description:	House Garden	Santry,		
	County:	Dublin	Dublin 9,		
	Address:	293 Swords Road, Dublin 9, D09	D09KW18		
		KW18	_ 3,		

### **Lands Being Permanently Acquired**

Number on	Quantity,	Description, and situation of land	Owners or Reputed Owners	Lessees or Reputed Lessees	Occupiers
map deposited at NTA					
1113(1).1d (cont'd)	Area (Ha): Area (m2): Description: County: Address:	0.00117 11.7 House Garden Dublin 293 Swords Road, Dublin 9, D09 KW18	Samarpita Dutta, 293 Swords Road, Santry, Dublin 9, D09KW18		
1114(1).1d	Area (Ha): Area (m2): Description: County: Address:	0.00112 11.2 House Garden Dublin 291 Swords Road, Dublin 9, D09K589	Mr. Robert J. Walsh, 291 Swords Road, Santry, Dublin 9, D09K589  The Estate of Vera Brophy,	None	Owner(s)
			c/o John Casey, South Winds, Dublin Road, Naas, Co. Kildare		

### **Lands Being Permanently Acquired**

Number on		Description, and situation of land	Owners or Reputed Owners	Lessees or Reputed Lessees	Occupiers
map deposited at NTA					
1115(1).1d	Area (Ha): Area (m2): Description: County: Address:	0.00093 9.3 House Garden Dublin Saint Frances, 289 Swords Road, Dublin 9, D09YP59	Ms. Adrienne Ralph, Saint Frances, 289 Swords Road, Dublin 9, D09YP59  The Estate of Vera Brophy, c/o John Casey, South Winds, Dublin Road, Naas, Co. Kildare	None	Owner(s)
1116(1).1d	Area (Ha): Area (m2): Description: County: Address:	0.00090 9.0 House Garden Dublin Glenvale, 287 Swords Road, Dublin 9, D09T207	Ms. Brigid White, Glenvale, 287 Swords Road, Dublin 9, D09 T207	None	Owner(s)

### **Lands Being Permanently Acquired**

Number on	Quantity,	Description, and situation of land	Owners or Reputed Owners	<b>Lessees or Reputed Lessees</b>	Occupiers
map deposited at NTA					
1116(1).1d	Area (Ha):	0.00090	Ms. Sheila White,		
(cont'd)	Area (m2):	9.0	Glenvale,		
	Description:	House Garden	287 Swords Road,		
	County:	Dublin	Dublin 9,		
	Address:	Glenvale, 287 Swords Road, Dublin 9, D09T207	D09T207		
			The Estate of Vera Brophy,		
			c/o John Casey, South Winds,		
			Dublin Road,		
			Naas,		
			Co. Kildare		
1117(1).1d	Area (Ha):	0.00086	Mr. Joseph O'Doherty,	None	Owner(s)
	Area (m2):	8.6	Hillcrest',		
	Description:	House Garden	285 Swords Road,		
	County:	Dublin	Santry,		
	Address:	Hillcrest', 285 Swords Road, Dublin	Dublin 9,		
		9, D09 E0A2	D09E0A2		

### **Lands Being Permanently Acquired**

Number on	Quantity,	Description, and situation of land	Owners or Reputed Owners	<b>Lessees or Reputed Lessees</b>	Occupiers
map					
deposited at					
NTA		T a again			
1117(1).1d	Area (Ha):	0.00086	Mr. Vincent O'Doherty,		
(cont'd)	Area (m2):	8.6	Hillcrest',		
	Description:	House Garden	285 Swords Road,		
	County:	Dublin	Santry,		
	Address:	Hillcrest', 285 Swords Road, Dublin	Dublin 9,		
		9, D09 E0A2	D09E0A2		
1110/1) 1.1	A man (IIIn).	0.00051	Mr. Edward Callaghan	Nana	O
1118(1).1d	Area (Ha):		Mr. Edward Gallagher,	None	Owner(s)
	Area (m2):	5.1	100 Chapin Avenue,		
	Description:	House Garden	Warwick,		
	County:	Dublin	RI02889,		
	Address:	283 Swords Road, Dublin 9, D09	USA		
		YN81			
			Ms. Carmel Gallagher,		
			283 Swords Road,		
			Dublin 9,		
			D09 YN81		

### **Lands Being Permanently Acquired**

Number on	Quantity,	Description, and situation of land	Owners or Reputed Owners	<b>Lessees or Reputed Lessees</b>	Occupiers
map deposited at NTA					
1118(1).1d	Area (Ha):	0.00051	Ms. Pamela Gallagher,		
(cont'd)	Area (m2):	5.1	49 Fortfield Park,		
	Description:	House Garden	Dublin 6W		
	County:	Dublin			
	Address:	283 Swords Road, Dublin 9, D09			
		YN81			
1119(1).1d	Area (Ha):	0.00033	The Estate of Vera Brophy,	None	Mr. Brendan Hawkins,
	Area (m2):	3.3	c/o John Casey,		281 Swords Road,
	Description:	House Garden	South Winds,		Santry,
	County:	Dublin	Dublin Road,		Dublin 9,
	Address:	281 Swords Road, Dublin 9,	Naas,		D09R5C6
		D09R5C6	Co. Kildare		
1120(1).1d	Area (Ha):	0.00030	Ms. Daniela Cintra Fonseca,	None	Owner(s)
	Area (m2):	3.0	279 Swords Road,		
	Description:	House Garden	Dublin 9,		
	County:	Dublin	D09 W102		
	Address:	279 Swords Road, Dublin 9, D09			
		W102			

### **Lands Being Permanently Acquired**

Number on	Quantity,	Description, and situation of land	Owners or Reputed Owners	Lessees or Reputed Lessees	Occupiers
map					
deposited at					
NTA					
1121(1).1d	Area (Ha):	0.00005	The Estate of Vera Brophy,	L.C. Transport,	Lessee(s)
	Area (m2):	0.5	c/o John Casey,	C/o Louis Cottell,	
	Description:	House Garden	South Winds,	56 Shanboley Road,	
	County:	Dublin	Dublin Road,	Beaumont,	
	Address:	277 Swords Road, Dublin 9,	Naas,	Dublin 9,	
		D09FN32	Co. Kildare	D09VR72	
				Mr. Louis Cottell,	
				277 Swords Road,	
				Dublin 9,	
				D09FN32	
				Ms. Jennifer Cottell,	
				277 Swords Road,	
				Dublin 9,	
				D09FN32	

### **Lands Being Permanently Acquired**

Number on	Quantity,	Description, and situation of land	Owners or Reputed Owners	Lessees or Reputed Lessees	Occupiers
map deposited at NTA					
1121(2).1d	Area (Ha): Area (m2): Description: County: Address:	0.00003 0.3 House Garden Dublin 277 Swords Road, Dublin 9, D09FN32	The Estate of Vera Brophy, c/o John Casey, South Winds, Dublin Road, Naas, Co. Kildare	L.C. Transport, C/o Louis Cottell, 56 Shanboley Road, Beaumont, Dublin 9, D09VR72  Mr. Louis Cottell, 277 Swords Road, Dublin 9, D09FN32  Ms. Jennifer Cottell, 277 Swords Road, Dublin 9, D09FN32	Lessee(s)

### **Lands Being Permanently Acquired**

Number on	Quantity,	Description, and situation of land	Owners or Reputed Owners	<b>Lessees or Reputed Lessees</b>	Occupiers
map					
deposited at					
NTA		T			
1122(1).1d	Area (Ha):	0.00030	Mr. John Nevin,	None	Owner(s)
	Area (m2):	3.0	269 Swords Road,		
	Description:	House Garden	Dublin 9,		
	County:	Dublin	D09 P466		
	Address:	269 Swords Road, Dublin 9, D09			
		P466			
			Mrs. Ann Nevin,		Forrest Floors,
			269 Swords Road,		269 Swords Road,
			Dublin 9,		Dublin 9,
			D09 P466		D09Y7P2
					Owner/ Occupier,
					269A Swords Road,
					Dublin 9,
					D09ND68
					DOSINDOS

### **Lands Being Permanently Acquired**

Number on	Quantity,	Description, and situation of land	Owners or Reputed Owners	Lessees or Reputed Lessees	Occupiers
map					
deposited at					
NTA					
1123(1).1d	Area (Ha):	0.00051	Mr. Kenneth Gavin,	None	Owner(s)
	Area (m2):	5.1	267 Swords Road,		
	Description:	House Garden	Dublin 9,		
	County:	Dublin	D09 TD74		
	Address:	267 Swords Road, Dublin 9, D09			
		TD74			
			Mrs. Maeve Gavin,		
			267 Swords Road,		
			Dublin 9,		
			D09 TD74		
1124(1).1d	Area (Ha):	0.00057	Mr. Liam McBrierty,	Ms. Brenda Carmichael,	Lessee(s)
	Area (m2):	5.7	c/o Hayes McGrath LLP	265 Swords Road,	
	Description:	House Garden	Solicitors,	Dublin 9,	
	County:	Dublin	91 Baggot Street Lower,	D09HF40	
	Address:	265 Swords Road, Dublin 9, D09	Dublin 2,		
		HF40	D02YR53		

# **Lands Being Permanently Acquired**

Number on	Quantity,	Description, and situation of land	Owners or Reputed Owners	Lessees or Reputed Lessees	Occupiers
map deposited at NTA					
1124(1).1d	Area (Ha):	0.00057	Ms. Irene Wynne,	Ms. Julia Carmichael,	
(cont'd)	Area (m2):	5.7	c/o Maguire McErlean & Co.	265 Swords Road,	
	Description:	House Garden	Solicitors,	Dublin 9,	
	County:	Dublin	78/80 Drumcondra Road Upper,	D09 HF40	
	Address:	265 Swords Road, Dublin 9, D09	Dublin 9,		
		HF40	D09V802		
			Ms. Niamh McBrierty, c/o Hayes McGrath LLP Solicitors, 91 Baggot Street Lower, Dublin 2, D02YR53  Whitehall Estates Ltd. (Dissolved Company), c/o Minister for Public Expenditure & Reform,		
			c/o Nelius Lynch/ Philip Byrne, Office of Public Works, Jonathan Swift Street, Trim, Co. Meath, C15 NX36		

### **Lands Being Permanently Acquired**

Number on	Quantity,	Description, and situation of land	Owners or Reputed Owners	Lessees or Reputed Lessees	Occupiers
map deposited at NTA					
1125(1).1d	Area (Ha): Area (m2): Description: County: Address:	0.00065 6.5 House Garden Dublin 263 Swords Road, Dublin 9, D09 W920	Mr. Liam McBrierty, c/o Hayes McGrath LLP Solicitors, 91 Baggot Street Lower, Dublin 2, D02YR53  Ms. Irene Wynne, c/o Maguire McErlean & Co. Solicitors, 78/80 Drumcondra Road Upper, Dublin 9, D09V802  Ms. Niamh McBrierty, c/o Hayes McGrath LLP Solicitors, 91 Baggot Street Lower, Dublin 2, D02YR53	Mr. Mark Walsh, 263 Swords Road, Dublin 9, D09 W920  Ms. Ciara Doyle, 263 Swords Road, Dublin 9, D09 W920	Lessee(s)

## **Lands Being Permanently Acquired**

Number on		Description, and situation of land	Owners or Reputed Owners	Lessees or Reputed Lessees	-
map deposited at NTA					
1125(1).1d (cont'd)	Area (Ha): Area (m2): Description: County: Address:	0.00065 6.5 House Garden Dublin 263 Swords Road, Dublin 9, D09 W920	Whitehall Estates Ltd. (Dissolved Company), c/o Minister for Public Expenditure & Reform, c/o Nelius Lynch/ Philip Byrne, Office of Public Works, Jonathan Swift Street, Trim, Co. Meath, C15 NX36		
1126(1).1d	Area (Ha): Area (m2): Description: County: Address:	0.00071 7.1 House Garden Dublin 261 Swords Road, Dublin 9, D09 F838	Ms. Margaret Emmett, 261 Swords Road, Dublin 9, D09 F838	None	Owner(s)
1127(1).1d	Area (Ha): Area (m2): Description: County: Address:	0.00072 7.2 House Garden Dublin 259 Swords Road, Dublin 9, D09 F226	Mr. Perry Kalk, 259 Swords Road, Dublin 9, D09F226	None	Owner(s)

### **Lands Being Permanently Acquired**

Number on	Quantity,	Description, and situation of land	Owners or Reputed Owners	Lessees or Reputed Lessees	Occupiers
map deposited at NTA					
1127(1).1d	Area (Ha):	0.00072	Mrs. Ann Purtill Kalk,		
(cont'd)	Area (m2):	7.2	259 Swords Road,		
	Description:	House Garden	Dublin 9,		
	County:	Dublin	D09F226		
	Address:	259 Swords Road, Dublin 9, D09			
		F226			
			The Estate of Ann Marie Purtill, c/o Martin Purtill, 259 Swords Road, Dublin 9, D09 F226		
1128(1).1d	Area (Ha): Area (m2): Description: County: Address:	0.00072 7.2 House Garden Dublin Carrenree, 257 Swords Road, Dublin 9, D09 K854	Arav's Lodge Limited, 26 Claremont Court, Dublin 11, D11 V8C5	None	Owner(s)

### **Lands Being Permanently Acquired**

Number on	Quantity,	Description, and situation of land	Owners or Reputed Owners	Lessees or Reputed Lessees	Occupiers
map deposited at NTA					
1128(1).1d (cont'd)	Area (Ha): Area (m2): Description: County: Address:	0.00072 7.2 House Garden Dublin Carrenree, 257 Swords Road, Dublin 9, D09 K854			Mr. Conor McMahon, Carrenree, 257 Swords Road, Dublin 9, D09 K854
1129(1).1d	Area (Ha): Area (m2): Description: County: Address:	0.00026 2.6 House Garden Dublin 304 Swords Road, Dublin 9, D09 A2C3	Ms. Melissa Rooney, 304 Swords Road, Dublin 9, D09A2C3	None	Owner(s)
1130(1).1a	Area (Ha): Area (m2): Description: County: Address:	0.00019 1.9 Access Road Dublin Laneway between 302 & 304, Swords Road, Santry, Co. Dublin	Mr. John Lawrence, Springhill, Killiney, Co. Dublin	None	Dublin City Council, Civic Offices, Wood Quay, Dublin 8, D08 RF3F

## **Lands Being Permanently Acquired**

Number on	Quantity,	Description, and situation of land	Owners or Reputed Owners	Lessees or Reputed Lessees	Occupiers
map deposited at NTA					
1131(1).1d	Area (Ha): Area (m2): Description: County: Address:	0.00049 4.9 House Garden Dublin 302 Swords Road, Dublin 9, D09Y042	Mr. Barry Lyons, Barry Lyons Solicitors, Crescent Hall, Mount Street Crescent, Dublin 2, D02YF20  Mr. Graham Kenny, Kenny Estates, 57 Fitzwilliam Square, Dublin 2, D02CP02  The Estate of Evelyn James, c/o Karl James & Olwyn James, c/o Sean Costello Solicitors, Haliday House, 32 Arran Quay, Dublin 7	Mr. Mark Kelly, 302 Swords Road, Dublin 9, D09Y042	Lessee(s)

### **Lands Being Permanently Acquired**

Number on	Quantity,	Description, and situation of land	Owners or Reputed Owners	<b>Lessees or Reputed Lessees</b>	Occupiers
map deposited at NTA					
1132(1).1d	Area (Ha): Area (m2): Description: County: Address:	0.00067 6.7 House Garden Dublin 300 Swords Road, Dublin 9, D09 TH61	Ms. Kathleen McKee, 300 Swords Road, Dublin 9, D09 TH61	None	Owner(s)
1133(1).1d	Area (Ha): Area (m2): Description: County: Address:	0.00044 4.4 House Garden Dublin 298 Swords Road, Dublin 9, D09H267	Lesley Henderson, 298 Swords Road, Dublin 9, D09H267	None	Owner(s)
			Mr. Barry Lyons, Barry Lyons Solicitors, Crescent Hall, Mount Street Crescent, Dublin 2, D02YF20		

### **Lands Being Permanently Acquired**

Number on	Quantity,	Description, and situation of land	Owners or Reputed Owners	<b>Lessees or Reputed Lessees</b>	Occupiers
map					
deposited at NTA					
1133(1).1d	Area (Ha):	0.00044	Mr. Graham Kenny,		
(cont'd)	Area (m2):	4.4	Kenny Estates,		
(	Description:	House Garden	57 Fitzwilliam Square,		
	County:	Dublin	Dublin 2,		
	Address:	298 Swords Road, Dublin 9,	D02CP02		
		D09H267			
1134(1).1d	Area (Ha):	0.00021	The Estate of Bernadette	None	Owner(s)
	Area (m2):	2.1	Forman,		
	Description:	House Garden	296 Swords Road,		
	County:	Dublin	Dublin 9,		
	Address:	296 Swords Road, Dublin 9, D09	D09 CK30		
		CK30			
					Owner/ Occupier,
					296 Swords Road,
					Dublin 9,
					D09CK30

### **Lands Being Permanently Acquired**

Number on	Quantity,	Description, and situation of land	Owners or Reputed Owners	Lessees or Reputed Lessees	Occupiers
map deposited at NTA					
1135(1).1d	Area (Ha): Area (m2): Description: County: Address:	0.00058 5.8 House Garden Dublin 282 Swords Road, Dublin 9, D09 DY26	Ms. Philomena Mooney, 282 Swords Road, Dublin 9, D09 DY26	None	Owner(s)  Ms. Marie Ralph, 280 Swords Road, Santry, Dublin 9, D09PX95
1136(1).1d	Area (Ha): Area (m2): Description: County: Address:	0.00405 40.5 House Garden Dublin 280 Swords Road, Dublin 9, D09PX95	Ground Rent Assurances Limited, 26 Fitzwilliam Street Upper, Dublin 2, D02CT89	None	Owner(s)

### **Lands Being Permanently Acquired**

Number on	Quantity,	Description, and situation of land	Owners or Reputed Owners	Lessees or Reputed Lessees	Occupiers
map					
deposited at NTA					
1136(1).1d	Area (Ha):	0.00405	Ms. Marie Ralph,		
(cont'd)	Area (m2):	40.5	280 Swords Road,		
	Description:	House Garden	Santry,		
	County:	Dublin	Dublin 9,		
	Address:	280 Swords Road, Dublin 9, D09PX95	D09PX95		
1137(1).1d	Area (Ha):	0.00176	Ground Rent Assurances	None	Owner(s)
	Area (m2):	17.6	Limited,		
	Description:	House Garden	26 Fitzwilliam Street Upper,		
	County:	Dublin	Dublin 2,		
	Address:	278 Swords Road, Dublin 9,	D02CT89		
		D09H671			
			Mr. David Farnan,		
			278 Swords Road,		
			Santry,		
			Dublin 9,		
			D09H671		

### **Lands Being Permanently Acquired**

Number on	Quantity,	Description, and situation of land	Owners or Reputed Owners	Lessees or Reputed Lessees	Occupiers
map					
deposited at					
NTA					
1138(1).1d	Area (Ha):	0.00055	Mr. Stephen Murtagh,	None	Owner(s)
	Area (m2):	5.5	276 Swords Road,		
	Description:	House Garden	Dublin 9,		
	County:	Dublin	D09RK82		
	Address:	276 Swords Road, Dublin 9,			
		D09RK82			
			Ms. Audrey Dean,		
			276 Swords Road,		
			Dublin 9,		
			D09RK82		
1120(1) 11	A (II.)	0.00144	M. N. 'I Comban	N	0(1)
1139(1).1d	Area (Ha):	0.00144	Mr. Neil Sorahan,	None	Owner(s)
	Area (m2):	14.4	Shelmalier,		
	Description:	House Garden	4 Windgate Road,		
	County:	Dublin	Howth,		
	Address:	270 Swords Road, Dublin 9, D09	Dublin 13,		
		VX28	D13NN83		

### **Lands Being Permanently Acquired**

Number on	Quantity,	Description, and situation of land	Owners or Reputed Owners	Lessees or Reputed Lessees	Occupiers
map deposited at NTA					
1139(1).1d (cont'd)	Area (Ha): Area (m2): Description: County: Address:	0.00144 14.4 House Garden Dublin 270 Swords Road, Dublin 9, D09 VX28			The Occupier, 270 Swords Road, Dublin 9, D09VX28
1140(1).1d	Area (Ha): Area (m2): Description: County: Address:	0.00283 28.3 House Garden Dublin 268 Swords Road, Dublin 9, D09AP98	Daniela Sorahan, 268 Swords Road, Dublin 9, D09AP98	None	Owner(s)
1141(1).1d	Area (Ha): Area (m2): Description: County: Address:	0.00402 40.2 House Garden Dublin 266 Swords Road, Dublin 9, D09 WP99	Mrs. Mary Gerrard, 266 Swords Road, Dublin 9, D09 WP99	None	Owner(s)

### **Lands Being Permanently Acquired**

Number on	Quantity,	Description, and situation of land	Owners or Reputed Owners	<b>Lessees or Reputed Lessees</b>	Occupiers
map					
deposited at					
NTA					
1142(1).1d	Area (Ha):	0.00431	Mr. Nicholas Keegan,	None	Owner(s)
	Area (m2):	43.1	264 Swords Road,		
	Description:	House Garden	Dublin 9,		
	County:	Dublin	D09 AX09		
	Address:	264 Swords Road, Dublin 9, D09			
		AX09			
1143(1).1d	Area (Ha):	0.00372	Mr. Ciarán Goggin,	None	Owner(s)
	Area (m2):	37.2	262 Swords Road,		
	Description:	House Garden	Dublin 9,		
	County:	Dublin	D09 RV04		
	Address:	262 Swords Road, Dublin 9, D09			
		RV04			
			Ms. Grainne O'Connor,		
			262 Swords Road,		
			Dublin 9,		
			D09 RV04		

### **Lands Being Permanently Acquired**

Number on	Quantity,	Description, and situation of land	Owners or Reputed Owners	Lessees or Reputed Lessees	Occupiers
map deposited at NTA					
1144(1).1d	Area (Ha): Area (m2): Description: County: Address:	0.00330 33.0 House Garden Dublin 260 Swords Road, Dublin 9, D09T183	Ground Rent Assurances Limited, 26 Fitzwilliam Street Upper, Dublin 2, D02CT89  Ms. Phil Clarke, 260 Swords Road, Dublin 9, D09T183	None	Owner(s)
1145(1).1d	Area (Ha): Area (m2): Description: County: Address:	0.00361 36.1 House Garden Dublin 258 & 258a Swords Road, Dublin 9	Ground Rent Assurances Limited, 26 Fitzwilliam Street Upper, Dublin 2, D02CT89	None	Owner(s)

### **Lands Being Permanently Acquired**

Number on map	Quantity,	Description, and situation of land	Owners or Reputed Owners	<b>Lessees or Reputed Lessees</b>	Occupiers
deposited at					
NTA					
1145(1).1d	Area (Ha):	0.00361	Ms. Finola Fields,		The Occupier,
(cont'd)	Area (m2):	36.1	258 Swords Road,		258a Swords Road,
	Description:	House Garden	Dublin 9,		Santry,
	County:	Dublin	D09V621		Dublin 9,
	Address:	258 & 258a Swords Road, Dublin 9			D09Y193
1146(1).1a	Area (Ha):	0.00072	Ms. Anne Doyle,	None	Owner(s)
	Area (m2):	7.2			
	Description:	Access Road			
	County:	Dublin			
	Address:	Laneway adjacent to 256, Swords			
		Road, Santry, Co. Dublin			
					Dublin City Council,
					Civic Offices,
					Wood Quay,
					Dublin 8,
					D08 RF3F

# **Lands Being Permanently Acquired**

Number on		Description, and situation of land	Owners or Reputed Owners	Lessees or Reputed Lessees	Occupiers
map deposited at NTA					
1146(1).1a (cont'd)	Area (Ha): Area (m2): Description: County: Address:	0.00072 7.2 Access Road Dublin Laneway adjacent to 256, Swords Road, Santry, Co. Dublin			St. Canice's Public Utility Society Limited, c/o Minister for Public Expenditure and Reform, c/o Nelius Lynch/Philip Byrne, Office of Public Works, Jonathan Swift Street, Trim, Co. Meath, C15 NX36
1147(1).1c	Area (Ha): Area (m2): Description: County: Address:	0.00217 21.7 Commercial Dublin 256 Swords Road, Dublin 9, D09 RX73	Ms. Anne Doyle,	None	No. 256 Sword Road Holistic Therapy Centre, 256 Swords Road, Dublin 9, D09RX73

## **Lands Being Permanently Acquired**

Number on	Quantity,	Description, and situation of land	Owners or Reputed Owners	<b>Lessees or Reputed Lessees</b>	Occupiers
map					
deposited at					
NTA					
1148(1).1c	Area (Ha):	0.00325	Mr. Eamonn Reilly,	L&X Orchid Limited,	Studio 254,
	Area (m2):	32.5	19 River Valley,	254 Swords Road,	Hair & Beauty Salon,
	Description:	Commercial	Swords,	Santry,	254 Swords Road,
	County:	Dublin	Co. Dublin	Dublin 9,	Santry,
	Address:	Hair Nail & Beauty Salon, 254		D09F761	Dublin 9,
		Swords Road, Dublin 9, D09F761			D09F761
			Mr. Paddy Reilly,		
			11 Westlawn,		
			Wilton,		
			Cork		
			Ms. Martina Fallon,		
			73 Lorcan Drive,		
			Santry,		
			Dublin 9		

## **Lands Being Permanently Acquired**

Number on	Quantity,	Description, and situation of land	Owners or Reputed Owners	<b>Lessees or Reputed Lessees</b>	Occupiers
map deposited at NTA					
1149(1).1c	Area (Ha): Area (m2): Description: County: Address:	0.00119 11.9 Commercial Dublin 252 Swords Road, Dublin 9, D09T1F8	Ground Rent Assurances Limited, 26 Fitzwilliam Street Upper, Dublin 2, D02CT89  Mr. John McMonagle, 252 Swords Road, Santry, Dublin 9, D09T1F8	None	Keogh's Dental Laboratory, 252 Swords Road, Santry, Dublin 9, D09T1F8  Roche Blinds & Curtains, 252 Swords Road, Santry, Dublin 9, D09T1F8  The Occupier, Rear Ground Floor Flat, 252 Swords Road, Santry, Dublin 9, D09PXY8

## **Lands Being Permanently Acquired**

Number on		Description, and situation of land	Owners or Reputed Owners	Lessees or Reputed Lessees	Occupiers
map			_		_
deposited at					
NTA					
1150(1).1i	Area (Ha):	0.00094	Ground Rent Assurances	None	Owner(s)
	Area (m2):	9.4	Limited,		
	Description:	Community	26 Fitzwilliam Street Upper,		
	County:	Dublin	Dublin 2,		
	Address:	250 Swords Road, Dublin 9,	D02CT89		
		D09E735			
					Swords Road Medical Practice, c/o Doctor Dermot J. Halpin, 250 Swords Road, Dublin 9, D09E735
1151(1).1i	Area (Ha):	0.00006	Ambasaid Ltd,	None	Owner(s)
	Area (m2):	0.6	Goodbody Stockbrokers,		
	Description:	Community	Ballsbridge Park,		
	County:	Dublin	Ballsbridge,		
	Address:	Planted area at service entrance to	Dublin 4		
		OMNI, Swords Road, Santry, Dublin			
		9			

## **Lands Being Permanently Acquired**

Number on	Quantity,	Description, and situation of land	Owners or Reputed Owners	Lessees or Reputed Lessees	Occupiers
map deposited at NTA					
1151(1).1i	Area (Ha):	0.00006	Mr. Brian McKeon,		Gas Networks Ireland,
(cont'd)	Area (m2):	0.6	The Pavilion,		Gas Works Road,
	Description:	Community	276 Howth Road,		Cork,
	County:	Dublin	Killester,		Co. Cork,
	Address:	Planted area at service entrance to OMNI, Swords Road, Santry, Dublin 9	Dublin 5		T12RX96
			Mr. John McKeon,		
			The Pavilion,		
			276 Howth Road,		
			Killester, Dublin 5		
			Ms. Niamh McKeon,		
			The Pavilion, 276 Howth Road,		
			Killester,		
			Dublin 5		

## **Lands Being Permanently Acquired**

Number on		Description, and situation of land	Owners or Reputed Owners	Lessees or Reputed Lessees	Occupiers
map					
deposited at NTA					
1152(1).1i	Area (Ha): Area (m2): Description: County: Address:	0.00519 51.9 Community Dublin Land to east side of R132 Swords Road, Santry Villas, Swords Road, Santry, Dublin 9	Dublin City Council, Civic Offices, Wood Quay, Dublin 8, D08 RF3F	None	Owner(s)  Electricity Supply Board, ESB Head Office, 27 Fitzwilliam Street Lower, Dublin 2, D02KT92
1152(2).1i	Area (Ha): Area (m2): Description: County: Address:	0.00297 29.7 Community Dublin Land to east side of R132 Swords Road, Santry Villas, Swords Road, Santry, Dublin 9	Dublin City Council, Civic Offices, Wood Quay, Dublin 8, D08 RF3F	None	Owner(s)

## **Lands Being Permanently Acquired**

Number on	Quantity,	Description, and situation of land	Owners or Reputed Owners	Lessees or Reputed Lessees	Occupiers
map deposited at NTA					
1152(2).1i (cont'd)	Area (Ha): Area (m2): Description: County: Address:	0.00297 29.7 Community Dublin Land to east side of R132 Swords Road, Santry Villas, Swords Road, Santry, Dublin 9			Electricity Supply Board, ESB Head Office, 27 Fitzwilliam Street Lower, Dublin 2, D02KT92
1152(5).1i	Area (Ha): Area (m2): Description: County: Address:	0.01098 109.8 Community Dublin Green area along Drumcondra Road Lower, Dublin 9	Dublin City Council, Civic Offices, Wood Quay, Dublin 8, D08 RF3F	None	Owner(s)  Electricity Supply Board, ESB Head Office, 27 Fitzwilliam Street Lower, Dublin 2, D02KT92

## **Lands Being Permanently Acquired**

Number on	Quantity,	Description, and situation of land	Owners or Reputed Owners	Lessees or Reputed Lessees	Occupiers
map deposited at NTA					
1152(7).1i	Area (Ha): Area (m2): Description: County: Address:	0.00185 18.5 Community Dublin Green area along Drumcondra Road Lower, Dublin 9	Dublin City Council, Civic Offices, Wood Quay, Dublin 8, D08 RF3F	None	Owner(s)  Electricity Supply Board, ESB Head Office, 27 Fitzwilliam Street Lower, Dublin 2, D02KT92
1153(1).1c	Area (Ha): Area (m2): Description: County: Address:	0.01369 136.9 Commercial Dublin Airvista Office Park, Santry, Co. Dublin	MKN Investments Limited, Unit 18/19, The Seapoint Building, 44/45 Clontarf Road, Dublin 3, D03XD77	None	Owner(s)

## **Lands Being Permanently Acquired**

Number on map deposited at	Quantity,	Description, and situation of land	Owners or Reputed Owners	Lessees or Reputed Lessees	Occupiers
NTA 1153(1).1c (cont'd)	Area (Ha): Area (m2): Description: County: Address:	0.01369 136.9 Commercial Dublin Airvista Office Park, Santry, Co. Dublin	Poppyhill Limited, 5th Floor, Embassy House, Herbert Park Lane, Ballsbridge, Dublin 4, D04 H6Y0		
1154(1).1c	Area (Ha): Area (m2): Description: County: Address:	0.01113 111.3 Commercial Dublin Trade Electric Group / Barber Shop, Swords Road, Santry, Dublin 9	Davy Property Holdings Unlimited Company, Davy House, 48/49 Dawson Street, Dublin 2, D02 PY05  Piet Properties Limited (Dissolved Company), c/o The Minister for Public Expenditure and Reform, c/o Nelius Lynch/Philip Byrne, Office of Public Works, Jonathan Swift Street, Trim, Co. Meath C15NX36	None	Owner(s)  Daughters Of Charity Child And Family Services CLG, 1st Floor Swords Road, Dublin 9, D09VF9F

# **Lands Being Permanently Acquired**

Number on	Quantity,	Description, and situation of land	Owners or Reputed Owners	Lessees or Reputed Lessees	Occupiers
map deposited at NTA					
1154(1).1c (cont'd)	Area (Ha): Area (m2): Description: County: Address:	0.01113 111.3 Commercial Dublin Trade Electric Group / Barber Shop, Swords Road, Santry, Dublin 9	Trade Electric (Dublin) Limited, c/o Fergal Costelloe, Trade Electric Limerick Limited, Lower Gerald Griffin Street, Limerick, V94 X088		Daughters Of Charity Child And Family Services CLG, c/o Kim Jong/AKM Design, Unit 6, Kingswood Business Centre, 4075 Kingswood Road, Citywest Business Campus, Dublin 24 D24A068  Santry Barbers, c/o Philip Carbery, T O'Reilly Building, Swords Road, Dublin 9, D09VF9F
1155(1).1c	Area (Ha): Area (m2): Description: County: Address:	0.02412 241.2 Commercial Dublin Pavement to front of former Swiss Cottage, Swords Road, Santry, Dublin 9	Cinamol Limited, Herbert House, 4 Herbert Place, Dublin 2, D02WY46	None	Owner(s)

## **Lands Being Permanently Acquired**

Number on	Quantity,	Description, and situation of land	Owners or Reputed Owners	Lessees or Reputed Lessees	Occupiers
map deposited at NTA					
1155(1).1c (cont'd)	Area (Ha): Area (m2): Description: County: Address:	0.02412 241.2 Commercial Dublin Pavement to front of former Swiss	Dublin City Council, Civic Offices, Wood Quay, Dublin 8, D08 RF3F		
1156(1).1c	Area (Ha): Area (m2): Description: County: Address:	Cottage, Swords Road, Santry, Dublin 9  0.00191 19.1 Commercial Dublin 37 & 39 Swords Road, Dublin 9, D09K3H6	Dublin City Council, Civic Offices, Wood Quay, Dublin 8, D08 RF3F	None	Owner(s)
					Ob Gyn Clinic Limited, 39 Swords Road, Dublin 9, D09K3H6

## **Lands Being Permanently Acquired**

Number on	Quantity,	Description, and situation of land	Owners or Reputed Owners	Lessees or Reputed Lessees	Occupiers
map deposited at NTA					
1156(1).1c	Area (Ha):	0.00191			Owner/ Occupier,
(cont'd)	Area (m2):	19.1			37 Swords Road,
	Description:	Commercial			Dublin 9,
	County:	Dublin			D09DK44
	Address:	37 & 39 Swords Road, Dublin 9, D09K3H6			
					Santry Dental, 39 Swords Road, Dublin 9, D09K3H6
1157(1).1c	Area (Ha): Area (m2):	0.00051 5.1	Dublin City Council, Civic Offices,	None	Owner(s)
	Description:	Commercial	Wood Quay,		
	County:	Dublin	Dublin 8,		
	Address:	37A Swords Road, Santry, Dublin 9	D08 RF3F		

## **Lands Being Permanently Acquired**

Number on	Quantity,	Description, and situation of land	Owners or Reputed Owners	Lessees or Reputed Lessees	Occupiers
map deposited at NTA					
1157(1).1c (cont'd)	Area (Ha): Area (m2): Description: County: Address:	0.00051 5.1 Commercial Dublin 37A Swords Road, Santry, Dublin 9			Lin Kee Holding PTE Ltd., 23 Saint Brendan's Avenue, Artane, Dublin 5, D05N484  Lin Kee Restaurant, c/o Xiao Lan Chen, Lin Kee Restaurant, 37a Swords Road, Dublin 9, D09T9K7  The Occupier, Apartment 1, 2A Swords Road, Santry, Dublin 9, D09 ADT8

## **Lands Being Permanently Acquired**

Number on	Quantity,	Description, and situation of land	Owners or Reputed Owners	Lessees or Reputed Lessees	Occupiers
map deposited at NTA					
1157(1).1c (cont'd)	Area (Ha): Area (m2):	0.00051 5.1			The Occupier, Apartment 2,
(cont u)	Description:	Commercial			2A Swords Road,
	County: Address:	Dublin 37A Swords Road, Santry, Dublin 9			Santry, Dublin 9, D09 PF6A
1158(1).1c	Area (Ha): Area (m2): Description: County: Address:	0.00216 21.6 Commercial Dublin Ashley House, 2A Swords Road, Santry, Dublin 9	Dublin City Council, Civic Offices, Wood Quay, Dublin 8, D08 RF3F	None	Owner(s)
					EM Fitness, Ashley House, Swords Road, Dublin 9, D09Y0X4

## **Lands Being Permanently Acquired**

Number on	Quantity,	Description, and situation of land	Owners or Reputed Owners	Lessees or Reputed Lessees	Occupiers
map deposited at NTA					
1158(1).1c	Area (Ha):	0.00216			Lin Kee Holding PTE Ltd.,
(cont'd)	Area (m2):	21.6			23 Saint Brendan's Avenue,
	Description:	Commercial			Artane,
	County:	Dublin			Dublin 5,
	Address:	Ashley House, 2A Swords Road, Santry, Dublin 9			D05N484
					Mr. Perri Takeaway, Ashley House, Swords Road, Santry, Dublin 9, D09Y0X4 Saron K Hair and Beauty,
					Ashley House, Swords Road, Santry, Dublin 9, D09Y0X4

## **Lands Being Permanently Acquired**

Number on	Quantity,	Description, and situation of land	Owners or Reputed Owners	Lessees or Reputed Lessees	Occupiers
map deposited at NTA					
1158(1).1c (cont'd)	Area (Ha): Area (m2): Description: County: Address:	0.00216 21.6 Commercial Dublin Ashley House, 2A Swords Road, Santry, Dublin 9			The Occupier, Apartment 1, 2A Swords Road, Santry, Dublin 9, D09 ADT8  The Occupier, Apartment 2, 2A Swords Road, Santry, Dublin 9, D09 PF6A
1159(1).1c	Area (Ha): Area (m2): Description: County: Address:	0.00869 86.9 Commercial Dublin Tanning Salon.ie, Swords Road, Dublin 9, D09HN66	Dublin City Council, Civic Offices, Wood Quay, Dublin 8, D08 RF3F	None	Owner(s)

# **Lands Being Permanently Acquired**

Number on	,	Description, and situation of land	Owners or Reputed Owners	Lessees or Reputed Lessees	Occupiers
map					
deposited at NTA					
1159(1).1c	Area (Ha):	0.00869	Magner's Pharmacy Santry		Eircom Limited,
(cont'd)	Area (m2):	86.9	Limited,		Eir Network Management
	Description:	Commercial	c/o JJ Breen,		Centre,
	County:	Dublin	Old Swiss Cottage Building,		2022 Bianconi Avenue,
	Address:	Tanning Salon.ie, Swords Road,	Swords Road,		Citywest Business Campus,
		Dublin 9, D09HN66	Santry,		Dublin 24,
			Dublin 9,		D24HX03
			D09W1R8		
					Mr. John Furlong,
					Tanning Salon.ie,
					Swords Road,
					Dublin 9,
					D09HN66
1160(1).1c	Area (Ha):	0.01043	Dublin City Council,	None	Owner(s)
	Area (m2):	104.3	Civic Offices,		
	Description:	Commercial	Wood Quay,		
	County:	Dublin	Dublin 8,		
	Address:	Magner's Pharmacy, Old Swiss	D08 RF3F		
		Cottage, Swords Road, Dublin 9,			
		D09P6C8			

## **Lands Being Permanently Acquired**

Number on map deposited at NTA	Quantity,	Description, and situation of land	Owners or Reputed Owners	Lessees or Reputed Lessees	Occupiers
1160(1).1c (cont'd)	Area (Ha): Area (m2): Description: County: Address:	0.01043 104.3 Commercial Dublin Magner's Pharmacy, Old Swiss Cottage, Swords Road, Dublin 9, D09P6C8	Magner's Pharmacy Santry Limited, c/o JJ Breen, Old Swiss Cottage Building, Swords Road, Santry, Dublin 9, D09W1R8		
1161(1).1c	Area (Ha): Area (m2): Description: County: Address:	0.00350 35.0 Commercial Dublin Old Swiss Cottage, School House Lane, Santry, Dublin 9	Dublin City Council, Civic Offices, Wood Quay, Dublin 8, D08 RF3F  Magner's Pharmacy Santry Limited, c/o JJ Breen, Old Swiss Cottage Building, Swords Road, Santry, Dublin 9, D09W1R8	None	Owner(s)  The Industry Salon Limited, Swiss Cottage, Swords Road, Dublin 9, D09P6C8

## **Lands Being Permanently Acquired**

		Description and situation of land			
Number on	Quantity,	Description, and situation of land	Owners or Reputed Owners	Lessees or Reputed Lessees	Occupiers
map					
deposited at					
NTA					
1162(1).1i	Area (Ha):	0.00167	Fingal County Council,	None	Owner(s)
	Area (m2):	16.7	County Hall,		
	Description:	Community	Main Street,		
	County:	Dublin	Swords,		
	Address:	Green Verge at South Eastern	Co. Dublin,		
		Junction of Swords Road and	K67 X8Y2		
		Coolock Lane, Dublin 9			
		,			
					Dublin City Council,
					Civic Offices,
					Wood Quay,
					Dublin 8,
					D08 RF3F
					Electricity Supply Board,
					ESB Head Office,
					27 Fitzwilliam Street Lower,
					Dublin 2,
					D02KT92
					D02K192

## **Lands Being Permanently Acquired**

Number on		Description, and situation of land	Owners or Reputed Owners	Lessees or Reputed Lessees	Occupiers
map	Quantity,	Description, and situation of failu	Owners of Reputeu Owners	Lessees of Reputed Lessees	occupiers
deposited at					
NTA					
1163(1).1c	Area (Ha): Area (m2): Description: County: Address:	0.01613 161.3 Commercial Dublin Green Verge at South Western Junction of Swords Road and Santry Avenue, Dublin 9	Dwyer Nolan Developments Ltd., Stonebridge House, Stonebridge Close, Dublin 18, D18T6H0	None	Dublin City Council, Civic Offices, Wood Quay, Dublin 8, D08 RF3F  Eircom Limited, Eir Network Management Centre, 2022 Bianconi Avenue, Citywest Business Campus, Dublin 24, D24HX03  Electricity Supply Board, ESB Head Office, 27 Fitzwilliam Street Lower, Dublin 2, D02KT92

## **Lands Being Permanently Acquired**

Number on map deposited at NTA	Quantity,	Description, and situation of land	Owners or Reputed Owners	Lessees or Reputed Lessees	Occupiers
1165(1).1i	Area (Ha): Area (m2): Description: County: Address:	0.01649 164.9 Community Dublin Grass verge adjacent to Santry Place, Swords Road, Santry, Dublin 9	Roeday (Dublin) Limited (Dissolved Company), c/o Minister for Public Expenditure & Reform, c/o Nelius Lynch/Philip Byrne, Office of Public Works, Jonathan Swift Street, Trim, Co. Meath C15NX36	None	Owner(s)  Dublin City Council, Civic Offices, Wood Quay, Dublin 8, D08 RF3F  Eircom Limited, Eir Network Management Centre, 2022 Bianconi Avenue, Citywest Business Campus, Dublin 24, D24HX03

## **Lands Being Permanently Acquired**

Number on	Quantity,	Description, and situation of land	Owners or Reputed Owners	Lessees or Reputed Lessees	Occupiers
map deposited at NTA					
1165(1).1i (cont'd)	Area (Ha): Area (m2): Description: County: Address:	0.01649 164.9 Community Dublin Grass verge adjacent to Santry Place, Swords Road, Santry, Dublin 9			Electricity Supply Board, ESB Head Office, 27 Fitzwilliam Street Lower, Dublin 2, D02KT92  Santry Place Management CLG, Stonebridge House, Stonebridge Close, Dublin 18, D18T6H0
1167(1).1h	Area (Ha): Area (m2): Description: County: Address:	0.13738 1373.8 Zoned Dublin Whitehall Church Car Park, Collins Avenue, Whitehall, Dublin 9	Dublin City Council, Civic Offices, Wood Quay, Dublin 8, D08 RF3F	None	Owner(s)

## **Lands Being Permanently Acquired**

Number on	Quantity,	Description, and situation of land	Owners or Reputed Owners	<b>Lessees or Reputed Lessees</b>	Occupiers
map deposited at NTA					
1167(1).1h (cont'd)	Area (Ha):	0.13738 1373.8	St. Laurence O'Toole Diocesan		
(cont d)	Area (m2): Description: County: Address:	Zoned Dublin Whitehall Church Car Park, Collins Avenue, Whitehall, Dublin 9	Trust, Archbishop's House, Drumcondra Road Lower, Dublin 9, D09 H4C2		
1168(1).1h	Area (Ha): Area (m2): Description: County: Address:	0.01453 145.3 Zoned Dublin Site at junction of Collins Avenue and R132 Swords Road, Whitehall, Dublin 9	Dublin City Council, Civic Offices, Wood Quay, Dublin 8, D08 RF3F	None	Owner(s)  EW Property Ltd., Station Mews, Lindsay Grove, Dublin 9, D09 W8W8

## **Lands Being Permanently Acquired**

Number on		Description, and situation of land	Owners or Reputed Owners	Lessees or Reputed Lessees	Occupiers
map deposited at NTA					
1168(2).1h	Area (Ha): Area (m2): Description: County: Address:	0.00882 88.2 Zoned Dublin Site at junction of Collins Avenue and R132 Swords Road, Whitehall, Dublin 9	Dublin City Council, Civic Offices, Wood Quay, Dublin 8, D08 RF3F	None	Owner(s)  EW Property Ltd., Station Mews, Lindsay Grove, Dublin 9, D09 W8W8
1169(1).1h	Area (Ha): Area (m2): Description: County: Address:	0.06503 650.3 Zoned Dublin Development site at junction of Collins Avenue and R132 Swords Road, Whitehall, Dublin 9	EW Property Ltd., Station Mews, Lindsay Grove, Dublin 9, D09 W8W8	None	Owner(s)

## **Lands Being Permanently Acquired**

Number on map deposited at NTA	Quantity,	Description, and situation of land	Owners or Reputed Owners	Lessees or Reputed Lessees	Occupiers
1171(1).1i	Area (Ha): Area (m2): Description: County: Address:	0.02241 224.1 Community Dublin Highfield Health Care, Swords Road, Dublin 9, D09H343	Sparantus Limited, c/o Stephen Eustace CEO, Highfield Healthcare, Swords Road, Dublin 9, D09H343	None	Owner(s)
1172(1).1i	Area (Ha): Area (m2): Description: County: Address:	0.00696 69.6 Community Dublin Pavement adjacent to Whitehall Football Club, Whitehall, Dublin 9	Dublin City Council, Civic Offices, Wood Quay, Dublin 8, D08 RF3F	None	Owner(s)  City of Dublin Education and Training Board, CDETB Administrative Offices,
					Town Hall, 1-3 Merrion Road, Dublin 4

## **Lands Being Permanently Acquired**

Number on	Quantity,	Description, and situation of land	Owners or Reputed Owners	Lessees or Reputed Lessees	Occupiers
map	• • •	•	_	_	-
deposited at					
NTA					
1173(1).1c	Area (Ha):	0.00375	Liffeyfield Limited,	None	Owner(s)
	Area (m2):	37.5	Paul W. Keogh And Co.,		
	Description:	Commercial	103 Baggot Street Lower,		
	County:	Dublin	Dublin 2,		
	Address:	Green area at Bonnington Hotel,	D02F650		
		Whitehall, Dublin 9			
					Bonnington Hotel,
					c/o James McGettigan,
					Swords Road,
					Dublin 9
					Whitehall Terrace Restaurant,
					Bonnington Dublin,
					Swords Road,
					Dublin 9,
					D09C7F8
					B070/10

## **Lands Being Permanently Acquired**

Number on	Quantity,	Description, and situation of land	Owners or Reputed Owners	Lessees or Reputed Lessees	Occupiers
map deposited at NTA					
1174(1).1i	Area (Ha): Area (m2): Description: County: Address:	0.02098 209.8 Community Dublin Green area at Seven Oaks, Whitehall, Dublin 9	Dublin City Council, Civic Offices, Wood Quay, Dublin 8, D08 RF3F	None	Eircom Limited, Eir Network Management Centre, 2022 Bianconi Avenue, Citywest Business Campus, Dublin 24, D24HX03  Electricity Supply Board, ESB Head Office, 27 Fitzwilliam Street Lower, Dublin 2, D02KT92

## **Lands Being Permanently Acquired**

Number on	Quantity,	Description, and situation of land	Owners or Reputed Owners	Lessees or Reputed Lessees	Occupiers
map deposited at NTA					
1174(2).1i	Area (Ha): Area (m2): Description: County: Address:	0.01659 165.9 Community Dublin Green area at Seven Oaks, Whitehall, Dublin 9	Dublin City Council, Civic Offices, Wood Quay, Dublin 8, D08 RF3F	None	Eircom Limited, Eir Network Management Centre, 2022 Bianconi Avenue, Citywest Business Campus, Dublin 24, D24HX03  Electricity Supply Board, ESB Head Office, 27 Fitzwilliam Street Lower, Dublin 2, D02KT92

## **Lands Being Permanently Acquired**

Number on	Quantity,	Description, and situation of land	Owners or Reputed Owners	Lessees or Reputed Lessees	Occupiers
map					
deposited at					
NTA					
1175(1).1d	Area (Ha):	0.00068	Mr. Liam McBrierty,	None	Owner(s)
	Area (m2):	6.8	c/o Hayes McGrath LLP		
	Description:	House Garden	Solicitors,		
	County:	Dublin	91 Baggot Street Lower,		
	Address:	255 Swords Road, Dublin 9,	Dublin 2,		
		D09RK31	D02YR53		
			Ms. Deirdre Scully, 255 Swords Road, Dublin 9, D09RK31  Ms. Irene Wynne, c/o Maguire McErlean & Co. Solicitors, 78/80 Drumcondra Road Upper, Dublin 9, D09V802		Owner/ Occupier, 255 Swords Road, Dublin 9, D09RK31

# **Lands Being Permanently Acquired**

Number on		Description, and situation of land	Owners or Reputed Owners	Lessees or Reputed Lessees	
map deposited at NTA					
1175(1).1d	Area (Ha):	0.00068	Ms. Niamh McBrierty,		
(cont'd)	Area (m2):	6.8	c/o Hayes McGrath LLP		
	Description:	House Garden	Solicitors,		
	County:	Dublin	91 Baggot Street Lower,		
	Address:	255 Swords Road, Dublin 9,	Dublin 2,		
		D09RK31	D02YR53		
			Ms. Pamela Scully,		
			255 Swords Road,		
			Dublin 9,		
			D09RK31		
			Whitehall Estates Ltd.		
			(Dissolved Company),		
			c/o Minister for Public		
			Expenditure & Reform,		
			c/o Nelius Lynch/ Philip Byrne,		
			Office of Public Works,		
			Jonathan Swift Street,		
			Trim,		
			Co. Meath,		
			C15 NX36		

## **Lands Being Permanently Acquired**

map deposited at NTA	Quantity, Do	escription, and situation of land	Owners or Reputed Owners	<b>Lessees or Reputed Lessees</b>	Occupiers
deposited at NTA					
NTA					
1176(1).1d Area	a (Ha):	0.00054	Shao Hua Xu,	None	Owner(s)
Area	a (m2): 5	5.4	Aras Mhuire,		
Desc	cription:   I	House Garden	253 Swords Road,		
Coun	nty: I	Dublin	Dublin 9,		
Addr	lress:	Aras Mhuire, 253 Swords Road,	D09 CD83		
	I	Dublin 9, D09 CD83			
		,			
					Huan Zhang,
					Áras Mhuire,
					253 Swords Road,
					Dublin 9,
					D09CD83
					_ 0, 0_ 00
1177(1).1d Area	a (Ha):	0.00053	Mr. Eoghan Cody,	None	Owner(s)
Area	a (m2):	5.3	251 Swords Road,		
	· ·	House Garden	Dublin 9,		
Coun		Dublin	D09 YX68		
Addr	-	251 Swords Road, Dublin 9, D09			
		YX68			
	'	11100			

## **Lands Being Permanently Acquired**

Number on	Quantity,	Description, and situation of land	Owners or Reputed Owners	Lessees or Reputed Lessees	Occupiers
map		_			_
deposited at					
NTA					
1177(1).1d	Area (Ha):	0.00053	Ms. Nicola Cody,		
(cont'd)	Area (m2):	5.3	251 Swords Road,		
	Description:	House Garden	Dublin 9,		
	County:	Dublin	D09 YX68		
	Address:	251 Swords Road, Dublin 9, D09			
		YX68			
1178(1).1d	Area (Ha):	0.00018	Nancy Wang,	None	Owner(s)
	Area (m2):	1.8	182 Sutton Park,		
	Description:	House Garden	Sutton,		
	County:	Dublin	Co. Dublin,		
	Address:	249 Swords Road, Dublin 9, D09	D13T6P6		
		YV78			
			Qi Gao,		The Occupier,
			182 Sutton Park,		249 Swords Road,
			Sutton,		Dublin 9,
			Co. Dublin,		D09YV78
			D13T6P6		

## **Lands Being Permanently Acquired**

Number on	Quantity,	Description, and situation of land	Owners or Reputed Owners	Lessees or Reputed Lessees	Occupiers
map deposited at NTA					
1178(1).1d	Area (Ha):	0.00018	Xiao Jun Wang,		
(cont'd)	Area (m2):	1.8	182 Sutton Park,		
	Description:	House Garden	Sutton,		
	County:	Dublin	Co. Dublin,		
	Address:	249 Swords Road, Dublin 9, D09 YV78	D13T6P6		
1179(1).1c	Area (Ha): Area (m2): Description: County: Address:	0.00260 26.0 Commercial Dublin Plot to front of Comet Pub, Swords Road, Santry, Dublin 9	Inishelm Limited, 74 Northumberland Road, Ballsbridge, Dublin 4	None	Owner(s)
					Carry Out, 245 Swords Road, Dublin 9, D09XF72

## **Lands Being Permanently Acquired**

Number on	Quantity,	Description, and situation of land	Owners or Reputed Owners	Lessees or Reputed Lessees	Occupiers
map deposited at NTA					
1179(1).1c	Area (Ha):	0.00260			Haleabbey Limited,
(cont'd)	Area (m2):	26.0			c/o Patrick O'Sullivan,
	Description:	Commercial			Life Pharmacy,
	County:	Dublin			241 Swords Road,
	Address:	Plot to front of Comet Pub, Swords			Dublin 9,
		Road, Santry, Dublin 9			D09ED90
					Mr. Patrick Norton,
					Gortmore House,
					Ballyhack,
					Kilsallaghan,
					Co. Dublin,
					K67NC84
					Ms. Maura Norton,
					Gortmore House,
					Ballyhack,
					Kilsallaghan,
					Co. Dublin,
					K67NC84

## **Lands Being Permanently Acquired**

Number on	Quantity,	Description, and situation of land	Owners or Reputed Owners	<b>Lessees or Reputed Lessees</b>	Occupiers
map deposited at NTA					
1179(1).1c	Area (Ha):	0.00260			Paddy Power Betfair Ltd.,
(cont'd)	Area (m2):	26.0			Betfair,
	Description:	Commercial			Power Tower Unit 1-4,
	County:	Dublin			Belfield Office Park,
	Address:	Plot to front of Comet Pub, Swords			Beech Hill Road,
		Road, Santry, Dublin 9			Clonskeagh,
					Dublin 4,
					D04V972
					The Comet,
					c/o Darragh O'Mara,
					243 Swords Road,
					Dublin 9,
					D09YW35
					The Occupier,
					247A Swords Road,
					Dublin 9,
					D09HW42

## **Lands Being Permanently Acquired**

Number on	Quantity,	Description, and situation of land	Owners or Reputed Owners	<b>Lessees or Reputed Lessees</b>	Occupiers
map deposited at NTA					
1179(1).1c (cont'd)	Area (Ha): Area (m2): Description: County: Address:	0.00260 26.0 Commercial Dublin Plot to front of Comet Pub, Swords Road, Santry, Dublin 9			Wood Stone Pizza & Pies, 243 Swords Road, Dublin 9, D09YW35
1180(1).1a	Area (Ha): Area (m2): Description: County: Address:	0.00005 0.5 Access Road Dublin Laneway to side of 241 Swords Road, Dublin 9	Inishelm Limited, 74 Northumberland Road, Ballsbridge, Dublin 4	None	Owner(s)
			Ms. Deirdre Flood, c/o Centra, 239 Swords Road, Santry, Dublin 9		Carry Out, 245 Swords Road, Dublin 9, D09XF72

### **Lands Being Permanently Acquired**

Number on	Quantity,	Description, and situation of land	Owners or Reputed Owners	<b>Lessees or Reputed Lessees</b>	Occupiers
map deposited at NTA					
1180(1).1a (cont'd)	Area (Ha): Area (m2): Description:	0.00005 0.5 Access Road	Ms. Jane Myerscough, c/o Centra, 239 Swords Road,		Haleabbey Limited, c/o Patrick O'Sullivan, Life Pharmacy,
	County: Address:	Dublin Laneway to side of 241 Swords Road, Dublin 9	Santry, Dublin 9		241 Swords Road, Dublin 9, D09ED90
			Ms. Sophie Shillington, c/o Centra, 239 Swords Road, Santry, Dublin 9		Mr. Patrick Norton, Gortmore House, Ballyhack, Kilsallaghan, Co. Dublin, K67NC84
					Ms. Maura Norton, Gortmore House, Ballyhack, Kilsallaghan, Co. Dublin, K67NC84

### **Lands Being Permanently Acquired**

Number on	Quantity,	Description, and situation of land	Owners or Reputed Owners	Lessees or Reputed Lessees	Occupiers
map deposited at NTA					
1180(1).1a	Area (Ha):	0.00005			Musgrave Limited,
(cont'd)	Area (m2):	0.5			Musgrave House,
	Description:	Access Road			Ballycurreen,
	County:	Dublin			Airport Road,
	Address:	Laneway to side of 241 Swords			Cork,
		Road, Dublin 9			T12 TN99
					Paddy Power Betfair Ltd.,
					Betfair,
					Power Tower Unit 1-4,
					Belfield Office Park,
					Beech Hill Road,
					Clonskeagh,
					Dublin 4,
					D04V972
					Raps Limited,
					239 Swords Road,
					Santry,
					Dublin 9

### **Lands Being Permanently Acquired**

Number on	Quantity,	Description, and situation of land	Owners or Reputed Owners	<b>Lessees or Reputed Lessees</b>	Occupiers
map deposited at					
NTA					
1180(1).1a (cont'd)	Area (Ha): Area (m2): Description: County: Address:	0.00005 0.5 Access Road Dublin Laneway to side of 241 Swords Road, Dublin 9			The Comet, c/o Darragh O'Mara, 243 Swords Road, Dublin 9, D09YW35
					The Occupier, 247A Swords Road, Dublin 9, D09HW42  Wood Stone Pizza & Pies, 243 Swords Road, Dublin 9, D09YW35

### **Lands Being Permanently Acquired**

Number on	Quantity,	Description, and situation of land	Owners or Reputed Owners	Lessees or Reputed Lessees	Occupiers
map					
deposited at					
NTA					
1181(1).1d	Area (Ha):	0.00097	Mr. Patrick Fitzpatrick,	None	Owner(s)
	Area (m2):	9.7	248 Swords Road,		
	Description:	House Garden	Dublin 9,		
	County:	Dublin	D09K8W7		
	Address:	248 Swords Road, Dublin 9, D09			
		K8W7			
			Mrs. Deirdre Fitzpatrick,		
			248 Swords Road,		
			Dublin 9,		
			D09K8W7		
			The Estate of Patrick Ralph,		
			224 Swords Road,		
			Dublin 9,		
			D09 R523		

### **Lands Being Permanently Acquired**

Number on	Quantity,	Description, and situation of land	Owners or Reputed Owners	<b>Lessees or Reputed Lessees</b>	Occupiers
map deposited at NTA					
1181(1).1d (cont'd)	Area (Ha): Area (m2): Description: County: Address:	0.00097 9.7 House Garden Dublin 248 Swords Road, Dublin 9, D09 K8W7	The Estate to Brigid Ralph, 224 Swords Road, Dublin 9, D09 R523		
1182(1).1d	Area (Ha): Area (m2): Description: County: Address:	0.00080 8.0 House Garden Dublin 246 Swords Road, Dublin 9, D09 Y2X3	Mr. Donal McCann, 246 Swords Road, Dublin 9, D09 Y2X3	None	Owner(s)
1183(1).1d	Area (Ha): Area (m2): Description: County: Address:	0.00051 5.1 House Garden Dublin 244 Swords Road, Dublin 9, D09 FW99	Patrick C Richards, Brookville, Malahide Road, Co. Dublin	Mr. Alan Gerrard, 23 Shanowen Crescent, Santry, Dublin 9, D09X221	Lessee(s)

### **Lands Being Permanently Acquired**

Number on	Quantity,	Description, and situation of land	Owners or Reputed Owners	<b>Lessees or Reputed Lessees</b>	Occupiers
map					
deposited at					
NTA					
1183(1).1d	Area (Ha):	0.00051		Ms. Edel Gerrard,	AMG Architectural Services,
(cont'd)	Area (m2):	5.1		23 Shanowen Crescent,	244 Swords Road,
	Description:	House Garden		Dublin 9,	Dublin 9,
	County:	Dublin		D09X221	D09FW99
	Address:	244 Swords Road, Dublin 9, D09			
		FW99			
					The Occupier,
					244 Swords Road,
					Dublin 9,
					D09FW99
					The Occupier,
					244A Swords Road,
					Dublin 9,
					D09HX56

### **Lands Being Permanently Acquired**

Number on	Quantity,	Description, and situation of land	Owners or Reputed Owners	<b>Lessees or Reputed Lessees</b>	Occupiers
map		-	_	_	_
deposited at					
NTA					
1184(1).1i	Area (Ha):	0.04897	Dublin City Council,	None	Owner(s)
	Area (m2):	489.7	Civic Offices,		
	Description:	Community	Wood Quay,		
	County:	Dublin	Dublin 8,		
	Address:	Green area adjacent to Shanrath	D08 RF3F		
		Road, Whitehall, Dublin 9			
					An Post,
					General Post Office,
					Dublin 1
					Eircom Limited,
					· ·
					Eir Network Management
					Centre,
					2022 Bianconi Avenue,
					Citywest Business Campus,
					Dublin 24,
					D24HX03

# **Lands Being Permanently Acquired**

Number on	Quantity,	Description, and situation of land	Owners or Reputed Owners	<b>Lessees or Reputed Lessees</b>	Occupiers
map deposited at NTA					
1184(1).1i (cont'd)	Area (Ha): Area (m2): Description: County: Address:	0.04897 489.7 Community Dublin Green area adjacent to Shanrath Road, Whitehall, Dublin 9			Electricity Supply Board, ESB Head Office, 27 Fitzwilliam Street Lower, Dublin 2, D02KT92
1185(1).1i	Area (Ha): Area (m2): Description: County: Address:	0.02033 203.3 Community Dublin Road embankment at Drumcondra Bridge/Frank Flood Bridge, Drumcondra, Dublin 9	Carmen Builders Ltd (In Liquidation), c/o Robert F Kelly, RFK Spicer, 3 Burgundy Court, Forster Way, Swords, Co. Dublin, K67CA34  Dublin City Council, Civic Offices, Wood Quay, Dublin 8, D08 RF3F	None	Owner(s)  Electricity Supply Board, ESB Head Office, 27 Fitzwilliam Street Lower, Dublin 2, D02KT92

### **Lands Being Permanently Acquired**

Number on	Quantity,	Description, and situation of land	Owners or Reputed Owners	Lessees or Reputed Lessees	Occupiers
map					
deposited at					
NTA					
1185(1).1i	Area (Ha):	0.02033	Mr. Bryan F Lynch,		
(cont'd)	Area (m2):	203.3	6 Nashville Road,		
	Description:	Community	Howth,		
	County:	Dublin	Co. Dublin		
	Address:	Road embankment at Drumcondra			
		Bridge/Frank Flood Bridge,			
		Drumcondra, Dublin 9			
			Ms. Louise Lynch,		
			6 Nashville Road,		
			Howth,		
			Co. Dublin		
			Office of Public Works,		
			Head Office,		
			· ·		
			Jonathan Swift Street,		
			Trim,		
			Co. Meath C15 NX36		

# **Lands Being Permanently Acquired**

Number on		Description, and situation of land	Owners or Reputed Owners	Lessees or Reputed Lessees	Occupiers
map					
deposited at NTA					
_	Area (Ha): Area (m2): Description: County: Address:	0.00528 52.8 Airspace Dublin Road embankment at Drumcondra Bridge/Frank Flood Bridge, Drumcondra, Dublin 9 Freehold acquisition of airspace from a level of 7.568m above Ordnance Datum Malin Head. Shown as hatched area on deposit map.	Carmen Builders Ltd (In Liquidation), c/o Robert F Kelly, RFK Spicer, 3 Burgundy Court, Forster Way, Swords, Co. Dublin, K67CA34  Dublin City Council, Civic Offices, Wood Quay, Dublin 8, D08 RF3F  Mr. Bryan F Lynch, 6 Nashville Road,	None	Owner(s)  Electricity Supply Board, ESB Head Office, 27 Fitzwilliam Street Lower, Dublin 2, D02KT92
			Howth, Co. Dublin		

## **Lands Being Permanently Acquired**

Number on		tity, Description, and situation of land	Owners or Reputed Owners	Lessees or Reputed	Occupiers
map deposited at NTA				Lessees	
1185(2).1z (cont'd)	Area (Ha): Area (m2): Description: County: Address:	0.00528 52.8 Airspace Dublin Road embankment at Drumcondra Bridge/Frank Flood Bridge, Drumcondra, Dublin 9 Freehold acquisition of airspace from a level of 7.568m above Ordnance Datum Malin Head. Shown as hatched area on deposit map.	Ms. Louise Lynch, 6 Nashville Road, Howth, Co. Dublin		
			Office of Public Works, Head Office, Jonathan Swift Street, Trim Co. Meath C15 NX36		
1186(1).1g	Area (Ha): Area (m2): Description: County: Address:	0.00559 55.9 Riverbed Dublin River Tolka, Drumcondra, Dublin 9	Carmen Builders Ltd (In Liquidation), c/o Robert F Kelly, RFK Spicer, 3 Burgundy Court, Forster Way, Swords, Co. Dublin, K67CA34	None	Owner(s)

### **Lands Being Permanently Acquired**

Number on	Quantity,	Description, and situation of land	Owners or Reputed Owners	Lessees or Reputed Lessees	Occupiers
map					
deposited at					
NTA					
1186(1).1g	Area (Ha):	0.00559	Dublin City Council,		
(cont'd)	Area (m2):	55.9	Civic Offices,		
	Description:	Riverbed	Wood Quay,		
	County:	Dublin	Dublin 8,		
	Address:	River Tolka, Drumcondra, Dublin 9	D08 RF3F		
			Mr. Bryan F Lynch,		
			6 Nashville Road,		
			Howth,		
			Co. Dublin		
			Ms. Louise Lynch,		
			6 Nashville Road,		
			Howth,		
			Co. Dublin		

# **Lands Being Permanently Acquired**

Number on	Quantity,	Description, and situation of land	Owners or Reputed Owners	<b>Lessees or Reputed Lessees</b>	Occupiers
map deposited at NTA					
1186(1).1g	Area (Ha):	0.00559	Office of Public Works,		
(cont'd)	Area (m2):	55.9	Head Office,		
	Description:	Riverbed	Jonathan Swift Street,		
	County:	Dublin	Trim,		
	Address:	River Tolka, Drumcondra, Dublin 9	Co. Meath C15 NX36		
1186(2).1g	Area (Ha):	0.00069	Carmen Builders Ltd (In	None	Owner(s)
	Area (m2):	6.9	Liquidation),		
	Description:	Riverbed	c/o Robert F Kelly,		
	County:	Dublin	RFK Spicer,		
	Address:	River Tolka, Drumcondra, Dublin 9	3 Burgundy Court,		
			Forster Way,		
			Swords,		
			Co. Dublin,		
			K67CA34		
			Dublin City Council,		
			Civic Offices,		
			Wood Quay,		
			Dublin 8,		
			D08 RF3F		

### **Lands Being Permanently Acquired**

Number on	Quantity,	Description, and situation of land	Owners or Reputed Owners	<b>Lessees or Reputed Lessees</b>	Occupiers
map					
deposited at					
NTA		L 0 000 c0			
1186(2).1g	Area (Ha):	0.00069	Mr. Bryan F Lynch,		
(cont'd)	Area (m2):	6.9	6 Nashville Road,		
	Description:	Riverbed	Howth,		
	County:	Dublin	Co. Dublin		
	Address:	River Tolka, Drumcondra, Dublin 9			
			Ms. Louise Lynch,		
			6 Nashville Road,		
			Howth,		
			Co. Dublin		
			Office of Public Works,		
			Head Office,		
			Jonathan Swift Street,		
			Trim,		
			Co. Meath C15 NX36		

### **Lands Being Permanently Acquired**

Number on	Quantity,	Description, and situation of land	Owners or Reputed Owners	Lessees or Reputed Lessees	Occupiers
map deposited at NTA					
1186(3).1i	Area (Ha): Area (m2): Description: County: Address:	0.00195 19.5 Community Dublin River Tolka, Drumcondra, Dublin 9	Carmen Builders Ltd (In Liquidation), c/o Robert F Kelly, RFK Spicer, 3 Burgundy Court, Forster Way, Swords, Co. Dublin, K67CA34  Dublin City Council, Civic Offices, Wood Quay, Dublin 8, D08 RF3F  Mr. Bryan F Lynch, 6 Nashville Road, Howth, Co. Dublin	None	Owner(s)

### **Lands Being Permanently Acquired**

Number on	Quantity,	Description, and situation of land	Owners or Reputed Owners	Lessees or Reputed Lessees	Occupiers
map					
deposited at NTA					
1186(3).1i	Area (Ha):	0.00195 19.5	Ms. Louise Lynch, 6 Nashville Road,		
(cont'd)	Area (m2): Description:	Community	Howth,		
	County: Address:	Dublin River Tolka, Drumcondra, Dublin 9	Co. Dublin		
			Office of Public Works, Head Office, Jonathan Swift Street, Trim, Co. Meath C15 NX36		
1186(4).1i	Area (Ha): Area (m2): Description: County: Address:	0.00010 1.0 Community Dublin River Tolka, Drumcondra, Dublin 9	Carmen Builders Ltd (In Liquidation), c/o Robert F Kelly, RFK Spicer, 3 Burgundy Court, Forster Way, Swords, Co. Dublin, K67CA34	None	Owner(s)

### **Lands Being Permanently Acquired**

Number on	Quantity,	Description, and situation of land	Owners or Reputed Owners	<b>Lessees or Reputed Lessees</b>	Occupiers
map					
deposited at					
NTA					
1186(4).1i	Area (Ha):	0.00010	Dublin City Council,		
(cont'd)	Area (m2):	1.0	Civic Offices,		
	Description:	Community	Wood Quay,		
	County:	Dublin	Dublin 8,		
	Address:	River Tolka, Drumcondra, Dublin 9	D08 RF3F		
			Mr. Bryan F Lynch,		
			6 Nashville Road,		
			Howth,		
			Co. Dublin		
			Ms. Louise Lynch,		
			6 Nashville Road,		
			Howth,		
			Co. Dublin		

### **Lands Being Permanently Acquired**

Number on map	Quantity,	Description, and situation of land	Owners or Reputed Owners	Lessees or Reputed Lessees	Occupiers
deposited at					
1186(4).1i (cont'd)	Area (Ha): Area (m2):	0.00010 1.0	Office of Public Works, Head Office,		
	Description: County: Address:	Community Dublin River Tolka, Drumcondra, Dublin 9	Jonathan Swift Street, Trim, Co. Meath C15 NX36		
1186(5).1z	Area (Ha): Area (m2): Description: County: Address:	0.01418 141.8 Airspace Dublin River Tolka, Drumcondra, Dublin 9 Freehold acquisition of airspace from a level of 7.568m above Ordnance Datum Malin Head. Shown as hatched area on deposit map.	Carmen Builders Ltd (In Liquidation), c/o Robert F Kelly, RFK Spicer, 3 Burgundy Court, Forster Way, Swords, Co. Dublin, K67CA34  Dublin City Council, Civic Offices, Wood Quay, Dublin 8, D08 RF3F	None	Owner(s)

### **Lands Being Permanently Acquired**

Number on	Quantity,	Description, and situation of land	Owners or Reputed Owners	Lessees or Reputed Lessees	Occupiers
map deposited at NTA					
1186(5).1z (cont'd)	Area (Ha): Area (m2):	0.01418 141.8	Mr. Bryan F Lynch, 6 Nashville Road,		
	Description: County: Address:	Airspace Dublin River Tolka, Drumcondra, Dublin 9 Freehold acquisition of airspace from a level of 7.568m above Ordnance Datum Malin Head. Shown as hatched area on deposit map.	Howth, Co. Dublin  Ms. Louise Lynch,		
			6 Nashville Road, Howth, Co. Dublin  Office of Public Works, Head Office, Jonathan Swift Street, Trim, Co. Meath C15 NX36		

### **Lands Being Permanently Acquired**

	•	sisting of a house or houses unfit for hum	<u> </u>	<u>, c</u>	
Number on	Quantity,	Description, and situation of land	Owners or Reputed Owners	Lessees or Reputed Lessees	Occupiers
map					
deposited at					
NTA		L 0 004.00	D 111 G1 G 11		
1187(1).1e	Area (Ha):	0.00132	Dublin City Council,	None	Owner(s)
	Area (m2):	13.2	Civic Offices,		
	Description:	Private Landings	Wood Quay,		
	County:	Dublin	Dublin 8,		
	Address:	20 Drumcondra Road Upper, Dublin	D08 RF3F		
		9, D09E443			
					Consort Motor Parts Limited,
					c/o Edward Dwyer,
					20 Upper Drumcondra Road,
					Dublin 9,
					D09E443
					Mr. Joseph P Davies,
					c/o CS Kelly And Co.,
					•
					Market House,
					Market Square,
					Buncrana,
					Donegal,
					F93R277

### **Lands Being Permanently Acquired**

Number on	Quantity,	Description, and situation of land	Owners or Reputed Owners	Lessees or Reputed Lessees	Occupiers
map	• • • • • • • • • • • • • • • • • • • •	•	•	•	•
deposited at					
NTA					
1188(1).1e	Area (Ha):	0.00127	Dublin City Council,	None	Owner(s)
	Area (m2):	12.7	Civic Offices,		
	Description:	Private Landings	Wood Quay,		
	County:	Dublin	Dublin 8,		
	Address:	18 Drumcondra Road Upper, Dublin	D08 RF3F		
		9, D09XF86			
					The Owner/ Occupier,
					18 Drumcondra Road Upper,
					Dublin 9,
					D09XF86
1189(1).1e	Area (Ha):	0.00126	Dublin City Council,	None	Owner(s)
1105(1).10	Area (m2):	12.6	Civic Offices,	Tione	owner(s)
	Description:	Private Landings	Wood Quay,		
	County:	Dublin	Dublin 8,		
	Address:	Thunders, 16 Drumcondra Road	D08 RF3F		
	11301000.	Upper, Dublin 9, D09XY32			
		oppor, 200m 7, 2071132			

### **Lands Being Permanently Acquired**

Number on	Quantity,	Description, and situation of land	Owners or Reputed Owners	Lessees or Reputed Lessees	Occupiers
map deposited at NTA					
1189(1).1e	Area (Ha):	0.00126			Thunders Bakery Limited,
(cont'd)	Area (m2):	12.6			Unit 19,
	Description:	Private Landings			Block 503 Grants Drive,
	County:	Dublin			Greenogue Business Park,
	Address:	Thunders, 16 Drumcondra Road			Dublin 24,
		Upper, Dublin 9, D09XY32			D24TC53
					Thunders,
					16 Drumcondra Road Upper,
					Dublin 9,
					D09XY32
1190(1).1e	Area (Ha): Area (m2):	0.00117 11.7	Dublin City Council, Civic Offices,	None	Owner(s)
	Description:	Private Landings	Wood Quay,		
	County:	Dublin Dublin	Dublin 8,		
	Address:	14 Drumcondra Road Upper, Dublin 9, D09K6C1	Dublin 8, D08 RF3F		

### **Lands Being Permanently Acquired**

		sisting of a nouse or nouses until for num	1	<u>, C</u>	<u> </u>
Number on	Quantity,	Description, and situation of land	Owners or Reputed Owners	<b>Lessees or Reputed Lessees</b>	Occupiers
map					
deposited at					
NTA					
1190(1).1e	Area (Ha):	0.00117			Drumcondra Dental &
(cont'd)	Area (m2):	11.7			Orthodontics,
	Description:	Private Landings			c/o Nino Bazadze,
	County:	Dublin			14 Drumcondra Road Upper,
	Address:	14 Drumcondra Road Upper, Dublin			Dublin9
		9, D09K6C1			
		,			
					Mr. Eddie McQuinn,
					McQuinn Consulting,
					3 Oakview,
					Brewery Road,
					Tralee,
					Kerry,
					V92K4WH
					Yummy Oriental,
					14 Drumcondra Road Upper,
					Dublin 9,
					D09K6C1

### **Lands Being Permanently Acquired**

Number on	Quantity,	Description, and situation of land	Owners or Reputed Owners	Lessees or Reputed Lessees	Occupiers
map deposited at NTA					
1191(1).1e	Area (Ha): Area (m2): Description: County: Address:	0.00119 11.9 Private Landings Dublin Sherry Fitzgerald, 12 Drumcondra Road Upper, Dublin 9, D09KR04	Dublin City Council, Civic Offices, Wood Quay, Dublin 8, D08 RF3F	None	Owner(s)  Sherry Fitzgerald, c/o Ingrid OSullivan, 12 Drumcondra Road Upper, Dublin 9, D09KR04
1192(1).1e	Area (Ha): Area (m2): Description: County: Address:	0.00147 14.7 Private Landings Dublin 10 Drumcondra Road Upper, Dublin 9, D09H3C5	Dublin City Council, Civic Offices, Wood Quay, Dublin 8, D08 RF3F	None	Owner(s)

### **Lands Being Permanently Acquired**

Number on	Quantity,	Description, and situation of land	Owners or Reputed Owners	Lessees or Reputed Lessees	Occupiers
map					
deposited at					
NTA					
1192(1).1e	Area (Ha):	0.00147			Dr. Teresa Coll,
(cont'd)	Area (m2):	14.7			10 Drumcondra Road Upper,
	Description:	Private Landings			Dublin 9,
	County:	Dublin			D09H3C5
	Address:	10 Drumcondra Road Upper, Dublin			
		9, D09H3C5			
					Drumcondra Village Medical Centre, 10 Drumcondra Road Upper, Dublin 9, D09H3C5 Lloyds Pharmacy, 10 Drumcondra Road Upper, Dublin 9, D09H3C5

### **Lands Being Permanently Acquired**

Number on	Quantity,	Description, and situation of land	Owners or Reputed Owners	<b>Lessees or Reputed Lessees</b>	Occupiers
map deposited at					
NTA					
1192(1).1e (cont'd)	Area (Ha): Area (m2):	0.00147 14.7			Mr. Michael Donnelly, 10 Drumcondra Road Upper,
(contu)	Description: County: Address:	Private Landings Dublin 10 Drumcondra Road Upper, Dublin 9, D09H3C5			Dublin 9, D09H3C5
1193(1).1e	Area (Ha): Area (m2): Description: County: Address:	0.00133 13.3 Private Landings Dublin 8 Drumcondra Road Upper, Dublin 9, D09HY29	Dublin City Council, Civic Offices, Wood Quay, Dublin 8, D08 RF3F	None	Owner(s)
					EBS Drumcondra, 8 Drumcondra Road Upper, Dublin 9, D09HY29

### **Lands Being Permanently Acquired**

Number on	Quantity,	Description, and situation of land	Owners or Reputed Owners	<b>Lessees or Reputed Lessees</b>	Occupiers
map deposited at					
NTA					
1193(1).1e	Area (Ha):	0.00133			Educational Building Society,
(cont'd)	Area (m2):	13.3			2 Burlington Road,
	Description:	Private Landings			Dublin 4
	County:	Dublin			
	Address:	8 Drumcondra Road Upper, Dublin 9,			
		D09HY29			
1194(1).1e	Area (Ha):	0.00127	Dublin City Council,	None	Owner(s)
	Area (m2):	12.7	Civic Offices,		
	Description:	Private Landings	Wood Quay,		
	County:	Dublin	Dublin 8,		
	Address:	6 Drumcondra Road Upper, Dublin 9,	D08 RF3F		
		D09H6K8			
					Base Pizza,
					6 Drumcondra Road Upper,
					Dublin 9,
					D09H6K8

## **Lands Being Permanently Acquired**

Number on	Quantity,	Description, and situation of land	Owners or Reputed Owners	Lessees or Reputed Lessees	Occupiers
map deposited at NTA					
1194(1).1e (cont'd)	Area (Ha): Area (m2): Description: County: Address:	0.00127 12.7 Private Landings Dublin 6 Drumcondra Road Upper, Dublin 9, D09H6K8			Daly & Manning Opticians, 6 Drumcondra Road Upper, Dublin 9, D09H6K8  Mc Elhinney Associates (NI) Ltd., 2 Tobermore Park, Enniskillen, Co. Fermanagh, Northern Ireland, BT74 6AS
1195(1).1e	Area (Ha): Area (m2): Description: County: Address:	0.00163 16.3 Private Landings Dublin Landing outside 4 Drumcondra Road Upper, Dublin 9	Dublin City Council, Civic Offices, Wood Quay, Dublin 8, D08 RF3F	None	Owner(s)

### **Lands Being Permanently Acquired**

Number on	Quantity,	Description, and situation of land	Owners or Reputed Owners	Lessees or Reputed Lessees	Occupiers
map deposited at NTA					
1195(1).1e (cont'd)	Area (Ha): Area (m2): Description: County: Address:	0.00163 16.3 Private Landings Dublin Landing outside 4 Drumcondra Road Upper, Dublin 9			Abrakebabra, 4 Drumcondra Road Upper, Dublin 9, D09FV10
					Mc Elhinney Associates (NI) Ltd., 2 Tobermore Park, Enniskillen, Co. Fermanagh, Northern Ireland, BT74 6AS The Owner/ Occupier, Apartment 1, 4 Drumcondra Road Upper, Dublin 9, D09Y670

### **Lands Being Permanently Acquired**

Number on map deposited at	Quantity,	Description, and situation of land	Owners or Reputed Owners	Lessees or Reputed Lessees	Occupiers
NTA 1195(1).1e (cont'd)	Area (Ha): Area (m2): Description: County: Address:	0.00163 16.3 Private Landings Dublin Landing outside 4 Drumcondra Road Upper, Dublin 9			The Owner/ Occupier, Apartment 2, 4 Drumcondra Road Upper, Dublin 9, D09FX61
1196(1).1e	Area (Ha): Area (m2): Description: County: Address:	0.00242 24.2 Private Landings Dublin Landing outside 2 Drumcondra Road Upper, Dublin 9	Dublin City Council, Civic Offices, Wood Quay, Dublin 8, D08 RF3F	None	Owner(s)  Abrakebabra, 4 Drumcondra Road Upper, Dublin 9, D09FV10

### **Lands Being Permanently Acquired**

Number on		Description and situation of land			*
	Quantity,	Description, and situation of land	Owners or Reputed Owners	<b>Lessees or Reputed Lessees</b>	Occupiers
map					
deposited at NTA					
	A (TT.)	0.00242			A11
1196(1).1e	Area (Ha):	0.00242			Allpoints Building &
(cont'd)	Area (m2):	24.2			Maintenance Ltd.,
	Description:	Private Landings			Moore Lane Car Park,
	County:	Dublin			Moore Lane,
	Address:	Landing outside 2 Drumcondra Road			Dublin 1
		Upper, Dublin 9			
					Electricity Supply Board,
					ESB Head Office,
					27 Fitzwilliam Street Lower,
					Dublin 2,
					D02KT92
					Insomnia Limited,
					1st Floor Cunningham House,
					130 Francis Street,
					Dublin 8,
					D08H48R
					Doorton

### **Lands Being Permanently Acquired**

Number on	Quantity,	Description, and situation of land	Owners or Reputed Owners	Lessees or Reputed Lessees	Occupiers
map deposited at NTA					
1196(1).1e	Area (Ha):	0.00242			Insomnia,
(cont'd)	Area (m2):	24.2			2 Drumcondra Road Upper,
	Description:	Private Landings			Dublin 9,
	County:	Dublin			D09K5C6
	Address:	Landing outside 2 Drumcondra Road Upper, Dublin 9			
					Mc Elhinney Associates (NI)
					Ltd.,
					2 Tobermore Park,
					Enniskillen,
					Co. Fermanagh,
					Northern Ireland,
					BT74 6AS
					The Owner/ Occupier,
					Apartment 1,
					2 Drumcondra Road Upper,
					Dublin 9,
					D09DH39

### **Lands Being Permanently Acquired**

Number on	Quantity,	Description, and situation of land	Owners or Reputed Owners	Lessees or Reputed Lessees	Occupiers
map deposited at NTA					
1196(1).1e (cont'd)	Area (Ha): Area (m2): Description: County: Address:	0.00242 24.2 Private Landings Dublin Landing outside 2 Drumcondra Road Upper, Dublin 9			The Owner/ Occupier, Apartment 2, 2 Drumcondra Road Upper, Dublin 9, D09H766
1197(1).1e	Area (Ha): Area (m2): Description: County: Address:	0.00285 28.5 Private Landings Dublin Tesco Metro, 22 Drumcondra Road Upper , Dublin 9, D09R286	Dublin City Council, Civic Offices, Wood Quay, Dublin 8, D08 RF3F	None	Owner(s)
					Mr. Joseph P Davies, c/o CS Kelly And Co., Market House, Market Square, Buncrana, Donegal, F93R277

### **Lands Being Permanently Acquired**

Number on	Quantity,	Description, and situation of land	Owners or Reputed Owners	Lessees or Reputed Lessees	Occupiers
map deposited at NTA					
1197(1).1e	Area (Ha):	0.00285			Tesco Ireland Limited,
(cont'd)	Area (m2):	28.5			Gresham House,
	Description:	Private Landings			Marine Road,
	County:	Dublin			Dun Laoghaire,
	Address:	Tesco Metro, 22 Drumcondra Road			Co. Dublin
		Upper, Dublin 9, D09R286			
					Tesco Metro,
					22 Drumcondra Road Upper,
					Dublin 9,
					D09R286
					Yoga Centre,
					22A Drumcondra Road
					Upper,
					Dublin 9,
					D09X4X0

### **Lands Being Permanently Acquired**

		Description and situation of land	<u> </u>	<u>,                                     </u>	
Number on	Quantity,	Description, and situation of land	Owners or Reputed Owners	Lessees or Reputed Lessees	Occupiers
map					
deposited at					
NTA		L o oogga	D 111 G1 G 11	77	
1198(1).1e	Area (Ha):	0.00322	Dublin City Council,	None	Owner(s)
	Area (m2):	32.2	Civic Offices,		
	Description:	Private Landings	Wood Quay,		
	County:	Dublin	Dublin 8,		
	Address:	24 Drumcondra Road Upper, Dublin	D08 RF3F		
		9 D09RY10			
					Jialong Chen,
					49 Southern Gardens,
					Kilkenny Road,
					Carlow
					Mr. Joseph P Davies,
					c/o CS Kelly And Co.,
					Market House,
					Market Square,
					Buncrana,
					Donegal,
					F93R277
					F93K2//
i					

### **Lands Being Permanently Acquired**

Number on	Quantity,	Description, and situation of land	Owners or Reputed Owners	Lessees or Reputed Lessees	Occupiers
map					
deposited at NTA					
1198(1).1e (cont'd)	Area (Ha): Area (m2): Description: County: Address:	0.00322 32.2 Private Landings Dublin 24 Drumcondra Road Upper, Dublin 9 D09RY10			Scribbles, 24 Drumcondra Road Upper, Dublin 9, D09RY10
					Venus Hair Salon, 24 Drumcondra Road Upper, Dublin 9, D09RY10
					Xiulan You, 49 Southern Gardens, Kilkenny Road, Carlow

#### **Lands Being Permanently Acquired**

Number on	Quantity,	Description, and situation of land	Owners or Reputed Owners	Lessees or Reputed Lessees	Occupiers
map	•	-	-	_	_
deposited at					
NTA					
1199(1).1d	Area (Ha):	0.00314	Ms. Margaret Mary Crehan,	None	The Occupier,
	Area (m2):	31.4	Cran Leigh,		186 Drumcondra Road Upper,
	Description:	House Garden	1 Hainault Lawn,		Dublin 9,
	County:	Dublin	Dublin 18,		D09W6T4
	Address:	186 Drumcondra Road Upper, Dublin	D18 W2F1		
		9, D09 W6T4			
1200(1).1d	Area (Ha):	0.00235	Ms. Mary McMorrow,	None	Owner(s)
	Area (m2):	23.5	c/o Padraig McMorrow,		
	Description:	House Garden	188 Drumcondra Road Upper,		
	County:	Dublin	Dublin 9,		
	Address:	188 Drumcondra Road Upper, Dublin	D09 N271		
		9, D09 N271			
			Ms. The Estate of Dympna		The Occupier,
			Lacey,		188 Drumcondra Road Upper,
			188 Drumcondra Road Upper,		Dublin 9,
			Dublin 9,		D09N271
			D09 N271		

#### **Lands Being Permanently Acquired**

Number on	Quantity,	Description, and situation of land	Owners or Reputed Owners	Lessees or Reputed Lessees	Occupiers
map deposited at NTA					
1201(1).1d	Area (Ha): Area (m2): Description: County: Address:	0.00027 2.7 House Garden Dublin 237 Griffith Avenue, Dublin 9, D09 X3T6	Mr. Sean Connolly, 237 Griffith Avenue, Dublin 9, D09 X3T6  Ms. Jennifer Connolly, 237 Griffith Avenue, Dublin 9, D09 X3T6	None	Owner(s)
1202(1).1e	Area (Ha): Area (m2): Description: County: Address:	0.00128 12.8 Private Landings Dublin 67 Dorset Street Upper, Dublin 1, D01XE10	Dublin City Council, Civic Offices, Wood Quay, Dublin 8, D08 RF3F	None	Owner(s)

#### **Lands Being Permanently Acquired**

Number on	Quantity,	Description, and situation of land	Owners or Reputed Owners	<b>Lessees or Reputed Lessees</b>	Occupiers
map					
deposited at					
NTA					
1202(1).1e	Area (Ha):	0.00128			The Owner, 67 Dorset Street
(cont'd)	Area (m2):	12.8			Upper,
	Description:	Private Landings			c/o Remax Properties,
	County:	Dublin			81 Aughrim Street,
	Address:	67 Dorset Street Upper, Dublin 1,			Dublin 7
		D01XE10			
					The Owner/ Occupier,
					67 Dorset Street Upper,
					Dublin 1,
					D01XE10
1203(1).1e	Area (Ha):	0.00138	Dublin City Council,	None	Owner(s)
	Area (m2):	13.8	Civic Offices,		
	Description:	Private Landings	Wood Quay,		
	County:	Dublin	Dublin 8,		
	Address:	66 Dorset Street Upper, Dublin 1,	D08 RF3F		
		D01R2R7			

#### **Lands Being Permanently Acquired**

Number on	Quantity,	Description, and situation of land	Owners or Reputed Owners	<b>Lessees or Reputed Lessees</b>	Occupiers
map					
deposited at					
NTA		T			
1203(1).1e	Area (Ha):	0.00138			Mr. Piaras Kane,
(cont'd)	Area (m2):	13.8			15 Edenvale Road,
	Description:	Private Landings			Ranelagh,
	County:	Dublin			Dublin 6,
	Address:	66 Dorset Street Upper, Dublin 1,			D06T2X9
		D01R2R7			
					The Occupier,
					Flat 1,
					66 Dorset Street Upper,
					Dublin 1,
					D01TC04
					The Occupier,
					Flat 2,
					66 Dorset Street Upper,
					Dublin 1,
					D01CC97

#### **Lands Being Permanently Acquired**

Number on	Quantity,	Description, and situation of land	Owners or Reputed Owners	<b>Lessees or Reputed Lessees</b>	Occupiers
map deposited at NTA					
1203(1).1e (cont'd)	Area (Ha): Area (m2): Description: County: Address:	0.00138 13.8 Private Landings Dublin 66 Dorset Street Upper, Dublin 1, D01R2R7			Welcome City, c/o Luu Linn, 66 Dorset Street Upper, Dublin 1, D01R2R7
1203(2).1s	Area (Ha): Area (m2): Description: County: Address:	0.00108 10.8 Cellar Dublin 66 Dorset Street Upper, Dublin 1, D01R2R7	Dublin City Council, Civic Offices, Wood Quay, Dublin 8, D08 RF3F	None	Owner(s)  Mr. Piaras Kane, 15 Edenvale Road, Ranelagh, Dublin 6, D06T2X9

#### **Lands Being Permanently Acquired**

Number on	Quantity,	Description, and situation of land	Owners or Reputed Owners	Lessees or Reputed Lessees	Occupiers
map deposited at NTA					
1203(2).1s (cont'd)	Area (Ha): Area (m2): Description: County: Address:	0.00108 10.8 Cellar Dublin 66 Dorset Street Upper, Dublin 1,			The Occupier, Flat 1, 66 Dorset Street Upper, Dublin 1, D01TC04
		D01R2R7			The Occupier, Flat 2, 66 Dorset Street Upper, Dublin 1, D01CC97
					Welcome City, c/o Luu Linn, 66 Dorset Street Upper, Dublin 1, D01R2R7

#### **Lands Being Permanently Acquired**

Number on	Quantity,	Description, and situation of land	Owners or Reputed Owners	<b>Lessees or Reputed Lessees</b>	Occupiers
map					
deposited at					
NTA 1204(1).1e	Area (Ha):	0.00227	Dublin City Council,	None	Owner(s)
	Area (m2):	22.7	Civic Offices,		
	Description:	Private Landings	Wood Quay,		
	County:	Dublin	Dublin 8,		
	Address:	65 Dorset Street Upper, Dublin 1, D01X7R6	D08 RF3F		
					Pasha,
					65 Dorset Street Upper,
					Dublin 1,
					D01X7R6
					The Occupier,
					Flat 1,
					65 Dorset Street Upper,
					Dublin 1,
					D01CY95

#### **Lands Being Permanently Acquired**

Number on	Quantity,	Description, and situation of land	Owners or Reputed Owners	<b>Lessees or Reputed Lessees</b>	Occupiers
map deposited at					
NTA					
1204(1).1e	Area (Ha):	0.00227			The Occupier,
(cont'd)	Area (m2):	22.7			Flat 2,
	Description:	Private Landings			65 Dorset Street Upper,
	County:	Dublin			Dublin 1,
	Address:	65 Dorset Street Upper, Dublin 1,			D01RW20
		D01X7R6			
1204(2).1s	Area (Ha):	0.00201	Dublin City Council,	None	Owner(s)
	Area (m2):	20.1	Civic Offices,		
	Description:	Cellar	Wood Quay,		
	County:	Dublin	Dublin 8,		
	Address:	65 Dorset Street Upper, Dublin 1,	D08 RF3F		
		D01X7R6			
					Pasha,
					65 Dorset Street Upper,
					Dublin 1,
					D01X7R6

#### **Lands Being Permanently Acquired**

		sisting of a house or houses unfit for hum		<u>, C</u>	<u> </u>
Number on	Quantity,	Description, and situation of land	Owners or Reputed Owners	<b>Lessees or Reputed Lessees</b>	Occupiers
map					
deposited at					
NTA					
1204(2).1s	Area (Ha):	0.00201			The Occupier,
(cont'd)	Area (m2):	20.1			Flat 1,
	Description:	Cellar			65 Dorset Street Upper,
	County:	Dublin			Dublin 1,
	Address:	65 Dorset Street Upper, Dublin 1,			D01CY95
		D01X7R6			
					The Occupier,
					Flat 2,
					65 Dorset Street Upper,
					Dublin 1,
					D01RW20
1205(1).1e	Area (Ha):	0.00117	Dublin City Council,	None	Owner(s)
	Area (m2):	11.7	Civic Offices,		
	Description:	Private Landings	Wood Quay,		
	County:	Dublin	Dublin 8,		
	Address:	63 Dorset Street Upper, Dublin 1,	D08 RF3F		
		D01K5Y4			

#### **Lands Being Permanently Acquired**

Number on	Quantity,	Description, and situation of land	Owners or Reputed Owners	Lessees or Reputed Lessees	Occupiers
map					
deposited at					
NTA					
1205(1).1e	Area (Ha):	0.00117			Mr. Thomas Farrell,
(cont'd)	Area (m2):	11.7			1 Oak Drive,
	Description:	Private Landings			Castleknock,
	County:	Dublin			Dublin 15
	Address:	63 Dorset Street Upper, Dublin 1, D01K5Y4			
					Owner/ Occupier,
					63 Dorset Street Upper,
					Dublin 1,
					D01K5Y4
					The Occupier,
					Apartment 1,
					63 Dorset Street Upper,
					Dublin 1,
					D01WY91

#### **Lands Being Permanently Acquired**

Number on	Quantity,	Description, and situation of land	Owners or Reputed Owners	<b>Lessees or Reputed Lessees</b>	Occupiers
map					
deposited at					
NTA		I			
1205(1).1e	Area (Ha):	0.00117			The Occupier,
(cont'd)	Area (m2):	11.7			Apartment 2,
	Description:	Private Landings			63 Dorset Street Upper,
	County:	Dublin			Dublin 1,
	Address:	63 Dorset Street Upper, Dublin 1,			D01KX75
		D01K5Y4			
					The Occupier,
					Apartment 3,
					63 Dorset Street Upper,
					Dublin 1,
					D01H6K7
					The Occupier,
					Apartment 4,
					63 Dorset Street Upper,
					Dublin 1,
					D01RX38

#### **Lands Being Permanently Acquired**

Number on map	Quantity,	Description, and situation of land	Owners or Reputed Owners	Lessees or Reputed Lessees	Occupiers
deposited at					
NTA					
1205(1).1e	Area (Ha):	0.00117			The Occupier,
(cont'd)	Area (m2):	11.7			Apartment 5,
	Description:	Private Landings			63 Dorset Street Upper,
	County:	Dublin			Dublin 1,
	Address:	63 Dorset Street Upper, Dublin 1,			D01Y337
		D01K5Y4			
1205(2).1s	Area (Ha):	0.00079	Dublin City Council,	None	Owner(s)
	Area (m2):	7.9	Civic Offices,		
	Description:	Cellar	Wood Quay,		
	County:	Dublin	Dublin 8,		
	Address:	63 Dorset Street Upper, Dublin 1,	D08 RF3F		
		D01K5Y4			
					Mr. Thomas Farrell, 1 Oak Drive, Castleknock, Dublin 15

#### **Lands Being Permanently Acquired**

Number on	Quantity,	Description, and situation of land	Owners or Reputed Owners	Lessees or Reputed Lessees	Occupiers
map					
deposited at					
NTA		T a agg=a			
1205(2).1s	Area (Ha):	0.00079			Owner/ Occupier,
(cont'd)	Area (m2):	7.9			63 Dorset Street Upper,
	Description:	Cellar			Dublin 1,
	County:	Dublin			D01K5Y4
	Address:	63 Dorset Street Upper, Dublin 1,			
		D01K5Y4			
					The Occupier,
					Apartment 1,
					63 Dorset Street Upper,
					Dublin 1,
					D01WY91
					The Occupier,
					Apartment 2,
					63 Dorset Street Upper,
					Dublin 1,
					· ·
					D01KX75

#### **Lands Being Permanently Acquired**

Number on map	Quantity,	Description, and situation of land	Owners or Reputed Owners	<b>Lessees or Reputed Lessees</b>	Occupiers
deposited at					
NTA					
1205(2).1s	Area (Ha):	0.00079			The Occupier,
(cont'd)	Area (m2):	7.9			Apartment 3,
	Description:	Cellar			63 Dorset Street Upper,
	County:	Dublin			Dublin 1,
	Address:	63 Dorset Street Upper, Dublin 1, D01K5Y4			D01H6K7
					The Occupier,
					Apartment 4,
					63 Dorset Street Upper,
					Dublin 1,
					D01RX38
					The Occupier,
					Apartment 5,
					63 Dorset Street Upper,
					Dublin 1,
					D01Y337

#### **Lands Being Permanently Acquired**

Number on	Quantity,	Description, and situation of land	Owners or Reputed Owners	<b>Lessees or Reputed Lessees</b>	Occupiers
map					
deposited at					
NTA					
1206(1).1e	Area (Ha):	0.00137	Dublin City Council,	None	Owner(s)
	Area (m2):	13.7	Civic Offices,		
	Description:	Private Landings	Wood Quay,		
	County:	Dublin	Dublin 8,		
	Address:	62 Dorset Street Upper, Dublin 1,	D08 RF3F		
		D01K4P1			
					Dara Hayes,
					4 Alma Court,
					Dublin 6,
					D06F544
					Peaky Blades,
					62 Dorset Street Upper,
					Dublin 1,
					D01K4P1
					DUILTI

#### **Lands Being Permanently Acquired**

Number on	Quantity,	Description, and situation of land	Owners or Reputed Owners	Lessees or Reputed Lessees	Occupiers
map					
deposited at NTA					
1206(1).1e	Area (Ha):	0.00137			The Occupier,
(cont'd)	Area (m2):	13.7			Flat 1,
,	Description:	Private Landings			62 Dorset Street Upper,
	County:	Dublin			Dublin 1,
	Address:	62 Dorset Street Upper, Dublin 1,			D01RT78
		D01K4P1			
					The Occupier,
					Flat 2,
					62 Dorset Street Upper,
					Dublin 1,
					D01PR88
					The Occupier,
					Flat 3,
					62 Dorset Street Upper,
					Dublin 1,
					D01NH95
					DUINH95

#### **Lands Being Permanently Acquired**

Number on	1	Description, and situation of land	Owners or Reputed Owners	Lessees or Reputed Lessees	Occupiers
	Quantity,	Description, and situation of failu	Owners of Reputeu Owners	Lessees of Reputed Lessees	Occupiers
map deposited at					
NTA					
1206(2).1s	Area (Ha): Area (m2): Description: County: Address:	0.00112 11.2 Cellar Dublin 62 Dorset Street Upper, Dublin 1,	Dublin City Council, Civic Offices, Wood Quay, Dublin 8, D08 RF3F	None	Owner(s)
		D01K4P1			Dara Hayes, 4 Alma Court, Dublin 6, D06F544  Peaky Blades, 62 Dorset Street Upper, Dublin 1, D01K4P1

#### **Lands Being Permanently Acquired**

Number on	Quantity,	Description, and situation of land	Owners or Reputed Owners	Lessees or Reputed Lessees	Occupiers
map deposited at NTA					
1206(2).1s	Area (Ha):	0.00112			The Occupier,
(cont'd)	Area (m2):	11.2			Flat 1,
	Description:	Cellar			62 Dorset Street Upper,
	County:	Dublin			Dublin 1,
	Address:	62 Dorset Street Upper, Dublin 1,			D01RT78
		D01K4P1			
					The Occupier,
					Flat 2,
					62 Dorset Street Upper,
					Dublin 1,
					D01PR88
					The Occupier,
					Flat 3,
					62 Dorset Street Upper,
					Dublin 1,
					D01NH95

#### **Lands Being Permanently Acquired**

Number on	Quantity,	Description, and situation of land	Owners or Reputed Owners	<b>Lessees or Reputed Lessees</b>	Occupiers
map					
deposited at					
NTA					
1207(1).1e	Area (Ha):	0.00138	Dublin City Council,	None	Owner(s)
	Area (m2):	13.8	Civic Offices,		
	Description:	Private Landings	Wood Quay,		
	County:	Dublin	Dublin 8,		
	Address:	61 Dorset Street Upper, Dublin 1,	D08 RF3F		
		D01HP65			
					Mr. Keith Thompson,
					61 Upper Dorset Street,
					Dublin 1,
					D01HP65
					Mr. Thomas Walsh,
					61 Upper Dorset Street,
					Dublin 1,
					D01HP65

#### **Lands Being Permanently Acquired**

Number on	Quantity,	Description, and situation of land	Owners or Reputed Owners	Lessees or Reputed Lessees	Occupiers
map					
deposited at					
NTA		T a and an			
1207(1).1e	Area (Ha):	0.00138			Tasty Hut,
(cont'd)	Area (m2):	13.8			c/o Mohamad Saud,
	Description:	Private Landings			61 Upper Dorset Street,
	County:	Dublin			Dublin 1,
	Address:	61 Dorset Street Upper, Dublin 1,			D01HP65
		D01HP65			
					The Occupier,
					Flat 1,
					61 Dorset Street Upper,
					Dublin 1,
					D01E793
					The Occupier,
					Flat 2,
					61 Dorset Street Upper,
					Dublin 1,
					D01XY49
					DUIMITA

#### **Lands Being Permanently Acquired**

Number on map deposited at	Quantity,	Description, and situation of land	Owners or Reputed Owners	Lessees or Reputed Lessees	Occupiers
NTA					
1207(1).1e	Area (Ha):	0.00138			The Occupier,
(cont'd)	Area (m2):	13.8			Flat 3,
	Description:	Private Landings			61 Dorset Street Upper,
	County:	Dublin			Dublin 1,
	Address:	61 Dorset Street Upper, Dublin 1, D01HP65			D01R761
					The Occupier,
					Flat 4,
					61 Dorset Street Upper,
					Dublin 1,
					D01DX89
					The Occupier,
					Flat 5,
					61 Dorset Street Upper,
					Dublin 1,
					D01WT29

#### **Lands Being Permanently Acquired**

		sisting of a house or houses unfit for hum		. ~	<u> </u>
Number on	Quantity,	Description, and situation of land	Owners or Reputed Owners	Lessees or Reputed Lessees	Occupiers
map					
deposited at					
NTA					
1207(1).1e	Area (Ha):	0.00138			The Occupier,
(cont'd)	Area (m2):	13.8			Flat 6,
	Description:	Private Landings			61 Dorset Street Upper,
	County:	Dublin			Dublin 1,
	Address:	61 Dorset Street Upper, Dublin 1,			D01CX26
		D01HP65			
					The Occupier,
					Flat 7,
					61 Dorset Street Upper,
					Dublin 1,
					D01HX29
1208(1).1e	Area (Ha):	0.00122	Dublin City Council,	None	Owner(s)
	Area (m2):	12.2	Civic Offices,		
	Description:	Private Landings	Wood Quay,		
	County:	Dublin	Dublin 8,		
	Address:	54 Dorset Street Upper, Dublin 1,	D08 RF3F		
		D01Y9E2			

#### **Lands Being Permanently Acquired**

Number on	Quantity,	Description, and situation of land	Owners or Reputed Owners	<b>Lessees or Reputed Lessees</b>	Occupiers
map deposited at NTA					
1208(1).1e (cont'd)	Area (Ha): Area (m2): Description: County: Address:	0.00122 12.2 Private Landings Dublin 54 Dorset Street Upper, Dublin 1,			Alimentara Napoca, 54 Dorset Street Upper, Dublin 1, Dublin 1, D01Y9E2
		D01Y9E2			Mr. Joseph Simon, Derryvunney, Corrigeenroe, Boyle, Co. Roscommon
					Ms. Concepta Simon, Derryvunney, Corrigeenroe, Boyle, Co. Roscommon

#### **Lands Being Permanently Acquired**

Number on map	Quantity,	Description, and situation of land	Owners or Reputed Owners	Lessees or Reputed Lessees	Occupiers
deposited at NTA					
1208(1).1e	Area (Ha):	0.00122			The Occupier,
(cont'd)	Area (m2):	12.2			Flat 1,
	Description:	Private Landings			54 Dorset Street Upper,
	County:	Dublin			Dublin 1,
	Address:	54 Dorset Street Upper, Dublin 1, D01Y9E2			D01AP98
					The Occupier,
					Flat 2,
					54 Dorset Street Upper,
					Dublin 1,
					D01A3X6
					The Occupier,
					Flat 3,
					54 Dorset Street Upper,
					Dublin 1,
					D01TX61

#### **Lands Being Permanently Acquired**

Number on map deposited at	Quantity,	Description, and situation of land	Owners or Reputed Owners	Lessees or Reputed Lessees	Occupiers
NTA					
1208(1).1e	Area (Ha):	0.00122			The Occupier,
(cont'd)	Area (m2):	12.2			Flat 4,
	Description:	Private Landings			54 Dorset Street Upper,
	County:	Dublin			Dublin 1,
	Address:	54 Dorset Street Upper, Dublin 1, D01Y9E2			D01XE08
					The Occupier,
					Flat 5,
					54 Dorset Street Upper,
					Dublin 1,
					D01AE75
					The Occupier,
					Flat 6,
					54 Dorset Street Upper,
					Dublin 1,
					D01AX03

#### **Lands Being Permanently Acquired**

Number on	Quantity,	Description, and situation of land	Owners or Reputed Owners	Lessees or Reputed Lessees	Occupiers
map deposited at NTA					
1208(1).1e (cont'd)	Area (Ha): Area (m2): Description: County: Address:	0.00122 12.2 Private Landings Dublin 54 Dorset Street Upper, Dublin 1, D01Y9E2			The Occupier, Flat 7, 54 Dorset Street Upper, Dublin 1, D01HK74  The Occupier, Flat 8, 54 Dorset Street Upper, Dublin 1, D01VX09
1209(1).1e	Area (Ha): Area (m2): Description: County: Address:	0.00088 8.8 Private Landings Dublin 50 Dorset Street Upper, Dublin 1, D01HD92	Dublin City Council, Civic Offices, Wood Quay, Dublin 8, D08 RF3F	None	Owner(s)

#### **Lands Being Permanently Acquired**

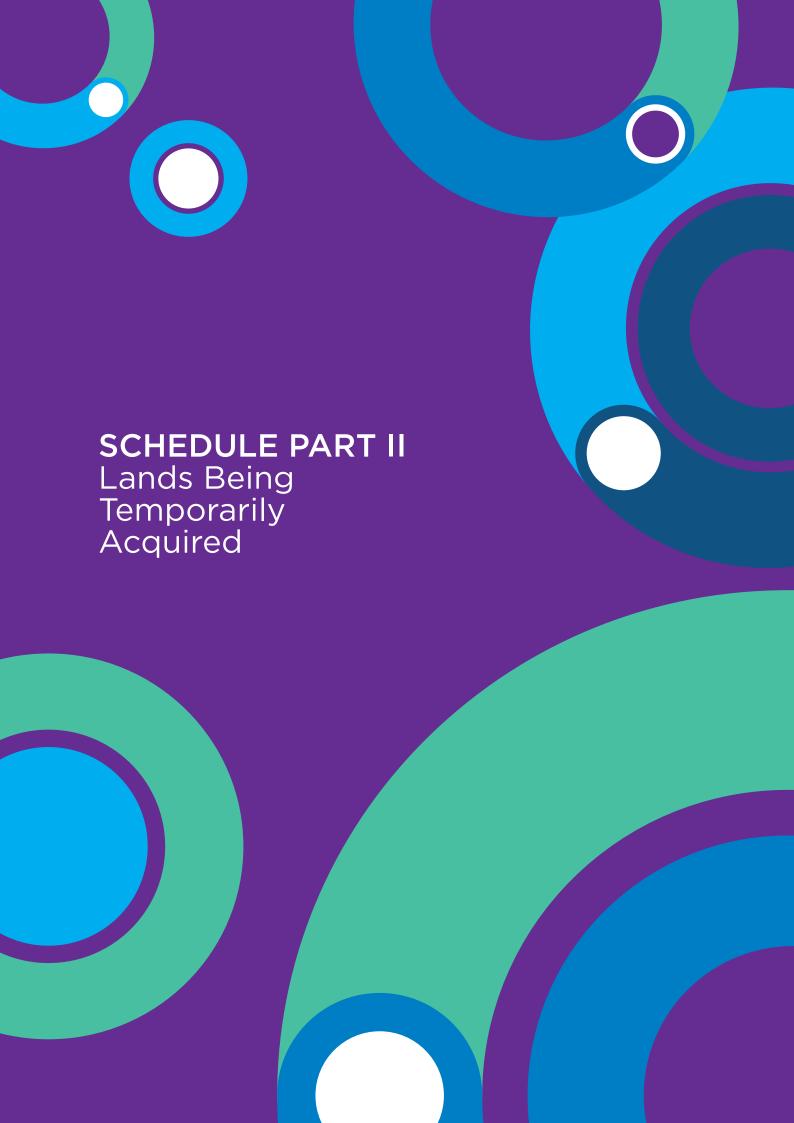
Number on	Quantity,	Description, and situation of land	Owners or Reputed Owners	Lessees or Reputed Lessees	Occupiers
map deposited at NTA					
1209(1).1e (cont'd)	Area (Ha): Area (m2): Description: County: Address:	0.00088 8.8 Private Landings Dublin 50 Dorset Street Upper, Dublin 1, D01HD92			Dubres Strategies Limited, 21 Fitzwilliam Place, Dublin 2, Dublin 2, D02Y189  Dubres Strategies Limited, Aston House, 36 Hope Street, Douglas, IM1 1AR, Isle of Man  The Occupier, Flat 1, 50 Dorset Street Upper, Dublin 1, D01CX37

#### **Lands Being Permanently Acquired**

Number on map deposited at	Quantity,	Description, and situation of land	Owners or Reputed Owners	Lessees or Reputed Lessees	Occupiers
NTA					
1209(1).1e	Area (Ha):	0.00088			The Occupier,
(cont'd)	Area (m2):	8.8			Flat 2,
	Description:	Private Landings			50 Dorset Street Upper,
	County:	Dublin			Dublin 1,
	Address:	50 Dorset Street Upper, Dublin 1, D01HD92			D01TF66
					The Occupier, Flat 3,
					50 Dorset Street Upper,
					Dublin 1, D01PY22
					The Occupier, Flat 4, 50 Dorset Street Upper, Dublin 1, D01YC98

## **Lands Being Permanently Acquired**

Number on map deposited at NTA	map leposited at		Owners or Reputed Owners	Lessees or Reputed Lessees	Occupiers
1209(1).1e	Area (Ha):	0.00088			The Owner/ Occupier,
(cont'd)	Area (m2):	8.8			50 Dorset Street Upper,
	Description:	Private Landings			Dublin 1,
	County:	Dublin			Dublin 1,
	Address:	50 Dorset Street Upper, Dublin 1,			D01HD92
		D01HD92			



#### **Lands Being Temporarily Acquired**

## **Lands Being Temporarily Acquired**

Number on	Quantity,	Description, and situation of land	Owners or Reputed Owners	Lessees or Reputed Lessees	Occupiers
map		•	•	_	•
deposited at NTA					
1002(3).2c	Area (Ha):	0.02954	Garlin Capital Partners 3 Ltd	Iput Plc,	Atlantic Home Care Ltd.,
	Area (m2):	295.4	Partnership,	47-49 Saint Stephen's Green,	Grafton Group Plc,
	Description:	Commercial	3rd Floor,	Dublin 2,	Heron House,
	County:	Dublin	Broadmeadow Hall,	D02 W634	Corrig Road,
	Address:	Ground at Airside Retail Park,	Applewood,		Sandyford Industrial Estate,
		Swords, Co. Dublin	Swords,		Dublin 18,
			Co. Dublin,		D18Y2X6
			K67Y5F2		
			Garlin Capital Partners 3 Ltd,	Irish Life Assurance Plc.,	DID Electrical,
			3rd Floor,	Irish Life Centre,	Unit 2,
			Broadmeadow Hall,	Lower Abbey Street,	Airside Retail Park,
			Applewood,	Dublin 1	Swords,
			Swords,		Co. Dublin
			Co. Dublin,		
			K67Y5F2		
			Mr. David Daly,		Electricity Supply Board,
			Estuary House,		ESB Head Office,
			New Street,		27 Fitzwilliam Street Lower,
			Malahide,		Dublin 2,
			Co. Dublin,		D02KT92
			K36 KH32		

## **Lands Being Temporarily Acquired**

Number on	Quantity,	Description, and situation of land	Owners or Reputed Owners	<b>Lessees or Reputed Lessees</b>	Occupiers
map deposited at NTA					
1002(3).2c (cont'd)	Area (Ha): Area (m2): Description: County: Address:	0.02954 295.4 Commercial Dublin Ground at Airside Retail Park, Swords, Co. Dublin	October Investments Two (Ireland) ICAV, Behan House, 10 Mount Street Lower, Dublin 2, D02HT71		Ez Living Furniture, Unit 9, Airside Retail Park, Swords, Co. Dublin  Harry Corry Limited, Unit 8 Dundalk Retail Park, Dundalk, Co. Louth  Harvey Norman Leasing (Dublin) Ltd, 1st Floor Brent House, Swords Business Park, Swords, Co. Dublin, K67Y2V0

## **Lands Being Temporarily Acquired**

Number on	Quantity,	Description, and situation of land	Owners or Reputed Owners	<b>Lessees or Reputed Lessees</b>	Occupiers
map					
deposited at					
NTA		T a asset			
1002(3).2c	Area (Ha):	0.02954			Jones Lang LaSalle,
(cont'd)	Area (m2):	295.4			Styne House,
	Description:	Commercial			Upper Hatch Street,
	County:	Dublin			Dublin 2
	Address:	Ground at Airside Retail Park,			
		Swords, Co. Dublin			
					Livy Issue Ltd,
					44 North Park,
					North Road,
					Finglas,
					Dublin 11
					Michael Murphy & Company
					Ltd,
					Edward Street,
					Newbridge,
					Co. Kildare

#### **Lands Being Temporarily Acquired**

Number on	Quantity,	Description, and situation of land	Owners or Reputed Owners	<b>Lessees or Reputed Lessees</b>	Occupiers
map					
deposited at					
NTA					
1002(3).2c	Area (Ha):	0.02954			Northern Trust Fiduciary
(cont'd)	Area (m2):	295.4			Services (Ireland) Ltd,
	Description:	Commercial			Northern Trust,
	County:	Dublin			Georges Court,
	Address:	Ground at Airside Retail Park,			54-62 Townsend Street,
		Swords, Co. Dublin			Dublin 2,
					D02 R156
					Pet Stop,
					Unit 4,
					Airside Retail Park,
					Swords,
					Co. Dublin
					Smyths Toys Ltd.,
					Lyrr Building,
					Mervue Business Park,
					Co. Galway

## **Lands Being Temporarily Acquired**

Number on		Description, and situation of land	Owners or Reputed Owners	Lessees or Reputed Lessees	Occupiers
map deposited at NTA					
1002(3).2c (cont'd)	Area (Ha): Area (m2): Description: County: Address:	0.02954 295.4 Commercial Dublin Ground at Airside Retail Park, Swords, Co. Dublin			Tanrat Ltd., Leisureplex Retail Park, Malahide Road, Coolock, Dublin 17, D17CP59
1003(1).2h	Area (Ha): Area (m2): Description: County: Address:	0.00050 5.0 Zoned Dublin Land to West of R132 Dublin Road, between Boroimhe Willow and Boroimhe Elms, Fosterstown North, Swords, Co. Dublin	Castlestar (Swords) Ltd, c/o Ronan Barrett, 23 Rock Hill, Blackrock, Co. Dublin, A94F1H7	None	Owner(s)
1003(2).2h	Area (Ha): Area (m2): Description: County: Address:	0.00193 19.3 Zoned Dublin Land to West of R132 Dublin Road, between Boroimhe Willows and Boroimhe Elms, Fosterstown North, Swords, Co. Dublin	Castlestar (Swords) Ltd, c/o Ronan Barrett, 23 Rock Hill, Blackrock, Co. Dublin, A94F1H7	None	Owner(s)

# **Lands Being Temporarily Acquired**

Number on		Description, and situation of land	Owners or Reputed Owners	Lessees or Reputed Lessees	Occupiers
map deposited at NTA					
1003(4).2h	Area (Ha): Area (m2): Description: County: Address:	0.00577 57.7 Zoned Dublin Land to West of R132 Dublin Road, between Boroimhe Willows and Boroimhe Elms, Fosterstown North, Swords, Co. Dublin	Castlestar (Swords) Ltd, c/o Ronan Barrett, 23 Rock Hill, Blackrock, Co. Dublin, A94F1H7	None	Owner(s)
1003(6).2h	Area (Ha): Area (m2): Description: County: Address:	0.02192 219.2 Zoned Dublin Land to West of R132 Dublin Rd, to front of Boroimhe Elms, Fosterstown North, Swords, Co. Dublin	Castlestar (Swords) Ltd, c/o Ronan Barrett, 23 Rock Hill, Blackrock, Co. Dublin, A94F1H7	None	Owner(s)
1004(2).2d	Area (Ha): Area (m2): Description: County: Address:	0.00918 91.8 House Garden Dublin Land & Buildings to the south entrance to Boroimhe Estate, Hollytree House, Nevinstown, Swords, Co. Dublin	Clondev Properties Ltd., c/o The Company Secretary, 18 The Seapoint Building, 44/45 Clontarf Road, Clontarf, Dublin 3, D03XD77	None	Fingal County Council, County Hall, Main Street, Swords, Co. Dublin, K67 X8Y2

## **Lands Being Temporarily Acquired**

Number on	Quantity,	Description, and situation of land	Owners or Reputed Owners	Lessees or Reputed Lessees	Occupiers
map deposited at NTA					
1004(2).2d (cont'd)	Area (Ha): Area (m2): Description: County: Address:	0.00918 91.8 House Garden Dublin Land & Buildings to the south entrance to Boroimhe Estate, Hollytree House, Nevinstown, Swords, Co. Dublin			The Occupier, Hollytree House, Nevinstown, Swords, Dublin, K67D1R8
1005(2).2c	Area (Ha): Area (m2): Description: County: Address:	0.03043 304.3 Commercial Dublin Land & Buildings to west of R132 Dublin Road, Texaco Service Station, Airside, Nevinstown, Swords, Co. Dublin	Fingal County Council, County Hall, Main Street, Swords, Co. Dublin, K67 X8Y2	None	Centra, Airside, Nevinstown, Swords, Dublin, K67 F3X4
			Frank Grant Garages Ltd., Unit 278, Blanchardstown Corporate Park 2, Dublin 15		Clondev Properties Ltd., c/o The Company Secretary, 18 The Seapoint Building, 44/45 Clontarf Road, Clontarf, Dublin 3, D03XD77

# **Lands Being Temporarily Acquired**

Number on		Description, and situation of land	Owners or Reputed Owners	Lessees or Reputed Lessees	
map					
deposited at NTA					
1005(2).2c (cont'd)	Area (Ha): Area (m2): Description: County: Address:	0.03043 304.3 Commercial Dublin Land & Buildings to west of R132 Dublin Road, Texaco Service Station, Airside, Nevinstown, Swords, Co. Dublin			Texaco, Airside, Nevinstown, Swords, Dublin, K67 F3X4
1006(2).2d	Area (Ha): Area (m2): Description: County: Address:	0.01417 141.7 House Garden Dublin Land & Dwelling House to East of R132 Dublin Rd, Nevinstown Lane, Swords, Co. Dublin	Fingal County Council, County Hall, Main Street, Swords, Co. Dublin, K67 X8Y2  National Roads Authority operating as Transport Infrastructure Ireland, Parkgate Business Centre, Parkgate Street, Northside, Dublin 8, D08DK10	None	Owner(s)

## **Lands Being Temporarily Acquired**

Number on	Quantity,	Description, and situation of land	Owners or Reputed Owners	Lessees or Reputed Lessees	Occupiers
map deposited at NTA					
1007(1).2d	Area (Ha): Area (m2): Description: County: Address:	0.00173 17.3 House Garden Dublin Gateway at Nevinstown Lodge, Nevinstown West, Swords, Co. Dublin, K67K6H6	Mr. Patrick Joseph Boland, The Bungalow, Nevinstown, Swords, Co. Dublin  Mrs. Juliana Boland, The Bungalow,	None	Owner(s)
			Nevinstown, Swords, Co. Dublin		
1008(1).2d	Area (Ha): Area (m2): Description: County: Address:	0.00335 33.5 House Garden Dublin Gateway at Orchard 1, Nevinstown West, Swords, Co. Dublin, K67K8W6	Hibernia Construction and Project Management Ltd, Unit 34, Airways Industrial Estate, Santry, Dublin 17	None	Owner(s)

# **Lands Being Temporarily Acquired**

Number on	Quantity,	Description, and situation of land	Owners or Reputed Owners	Lessees or Reputed Lessees	Occupiers
map					
deposited at					
NTA					
1008(1).2d	Area (Ha):	0.00335	Mr. Brendan O'Brien,		
(cont'd)	Area (m2):	33.5	1&2 Pinnock Hill,		
	Description:	House Garden	Swords,		
	County:	Dublin	Co. Dublin		
	Address:	Gateway at Orchard 1, Nevinstown			
		West, Swords, Co. Dublin,			
		K67K8W6			
			Mr. Patrick Joseph Boland,		
			The Bungalow,		
			Nevinstown,		
			Swords,		
			Co. Dublin		
			Mr. Stephen O'Driscoll,		
			1&2 Pinnock Hill,		
			Swords,		
			Co. Dublin		

## **Lands Being Temporarily Acquired**

Number on	Quantity,	Description, and situation of land	Owners or Reputed Owners	Lessees or Reputed Lessees	Occupiers
map deposited at NTA					
1008(1).2d	Area (Ha):	0.00335	Mr. William Hayes,		
(cont'd)	Area (m2):	33.5	1&2 Pinnock Hill,		
	Description:	House Garden	Swords,		
	County:	Dublin	Co. Dublin		
	Address:	Gateway at Orchard 1, Nevinstown West, Swords, Co. Dublin, K67K8W6			
			Mrs. Juliana Boland, The Bungalow,		
			Nevinstown,		
			Swords,		
			Co. Dublin		
1009(2).2h	Area (Ha):	0.00839	Bovale Developments	None	Fingal County Council,
	Area (m2):	83.9	Unlimited Company,		County Hall,
	Description:	Zoned	27 Dublin Road,		Main Street,
	County:	Dublin	Swords,		Swords,
	Address:	Ground at junction of Boroimhe	Co. Dublin,		Co. Dublin,
		Road and R132, Swords, Co. Dublin	K67H4X8		K67 X8Y2

# **Lands Being Temporarily Acquired**

Number on	Quantity,	Description, and situation of land	Owners or Reputed Owners	Lessees or Reputed Lessees	Occupiers
map deposited at					
NTA					
1009(2).2h	Area (Ha):	0.00839	Castlestar (Swords) Ltd,		
(cont'd)	Area (m2):	83.9	c/o Ronan Barrett,		
	Description:	Zoned	23 Rock Hill,		
	County:	Dublin	Blackrock,		
	Address:	Ground at junction of Boroimhe	Co. Dublin,		
		Road and R132, Swords, Co. Dublin	A94F1H7		
1010(2).2i	Area (Ha):	0.00876	Bovale Developments	None	Fingal County Council,
	Area (m2):	87.6	Unlimited Company,		County Hall,
	Description:	Community	27 Dublin Road,		Main Street,
	County:	Dublin	Swords,		Swords,
	Address:	Ground at junction of Boroimhe	Co. Dublin,		Co. Dublin,
		Road and R132, Swords, Co. Dublin	K67H4X8		K67 X8Y2
1011(2).2c	Area (Ha):	0.13924	Fingal County Council,	None	Owner(s)
	Area (m2):	1392.4	County Hall,		
	Description:	Commercial	Main Street,		
	County:	Dublin	Swords,		
	Address:	Lands to front of Boland Car	Co. Dublin,		
		Dismantlers, Newtown West,	K67 X8Y2		
		Swords, Co. Dublin			

# **Lands Being Temporarily Acquired**

Number on	Quantity,	Description, and situation of land	Owners or Reputed Owners	Lessees or Reputed Lessees	Occupiers
map deposited at NTA					
1011(2).2c	Area (Ha):	0.13924	Mr. Francis McGuiness,		Mr. Patrick Joseph Boland,
(cont'd)	Area (m2):	1392.4	7 The Green,		The Bungalow,
	Description:	Commercial	Seatown Park,		Nevinstown,
	County:	Dublin	Swords,		Swords,
	Address:	Lands to front of Boland Car	Co. Dublin,		Co. Dublin
		Dismantlers, Newtown West,	K67TR90		
		Swords, Co. Dublin			
			Ms. Anne McGuiness,		The Personal Representatives
			15 Tymon North Court,		of the Estate of Seamus
			Dublin 24,		Murphy,
			D24 FF8H		c/o Emma Murphy,
					1 Hampton Green,
					Ballbriggan,
					Co. Dublin,
					K32RK59
			The Estate of Christopher		
			McGuiness,		
			Hillcrest,		
			Cloghran,		
			Swords,		
			Dublin		

# **Lands Being Temporarily Acquired**

Number on		Description, and situation of land	Owners or Reputed Owners	Lessees or Reputed Lessees	Occupiers
map					
deposited at					
NTA		L 0 00 ( <b>2</b> 0			
1013(2).2c	Area (Ha):	0.09629	Glenmore Accommodation Ltd,	None	Airside Pitstop Ltd,
	Area (m2):	962.9	c/o Rebecca Gibney,		Merchamp House,
	Description:	Commercial	Nevinstown,		Vernon Avenue,
	County:	Dublin	Swords,		Clontarf,
	Address:	Outside N1 Business Park and	Co. Dublin,		Dublin 3
		Glenmore House, Nevinstown,	K67 C6Y5		
		Swords, Co. Dublin			
			N		
			Nevinstown N1 Business Park		Electricity Supply Board,
			Ltd,		ESB Head Office,
			c/o Thomas Gammell,		27 Fitzwilliam Street Lower,
			38 Main Street,		Dublin 2,
			Swords,		D02KT92
			Co. Dublin		
					Fingal County Council,
					County Hall,
					Main Street,
					· ·
					Swords,
					Co. Dublin,
					K67 X8Y2

# **Lands Being Temporarily Acquired**

	/ hiiontity	Description and cituation of land	Owners or Reputed Owners	Lessees or Reputed Lessees	Occupiers
Number on	Quantity,	Description, and situation of land	Owners of Reputed Owners	Lessees of Reputed Lessees	Occupiers
map					
_					
deposited at NTA 1013(2).2c (cont'd)	Area (Ha): Area (m2): Description: County: Address:	0.09629 962.9 Commercial Dublin Outside N1 Business Park and Glenmore House, Nevinstown, Swords, Co. Dublin			Harreds Bathroom & Tiles Ltd, Unit 8&9, N1 Business Park, Dublin Road, Swords, Co. Dublin  HB Dennis, Unit 1, N1 Business Park, Swords, Co. Dublin  Marine Parts Direct Ltd, Unit 7,
					N1 Business Park, Swords, Co. Dublin

# **Lands Being Temporarily Acquired**

Number on	Quantity,	Description, and situation of land	Owners or Reputed Owners	Lessees or Reputed Lessees	Occupiers
map deposited at NTA					
1013(2).2c	Area (Ha):	0.09629			Mc Mahon and Nagle
(cont'd)	Area (m2):	962.9			Windows and Doors,
	Description:	Commercial			Unit 6,
	County:	Dublin			N1 Business Park,
	Address:	Outside N1 Business Park and			Dublin Road,
		Glenmore House, Nevinstown,			Swords,
		Swords, Co. Dublin			Co. Dublin
					Pat O'Farrell Schoolwear Ltd
					Unit 2,
					North Road Business Park,
					Swords,
					Co. Dublin
					Signs ASAP Ltd,
					Unit 4,
					N1 Business Park,
					Nevinstown West,
					Swords,
					Co. Dublin

# **Lands Being Temporarily Acquired**

Number on	Quantity,	Description, and situation of land	Owners or Reputed Owners	Lessees or Reputed Lessees	Occupiers
map deposited at NTA					
1013(2).2c (cont'd)	Area (Ha): Area (m2): Description: County: Address:	0.09629 962.9 Commercial Dublin Outside N1 Business Park and Glenmore House, Nevinstown, Swords, Co. Dublin			SPL Paints Ireland Ltd., Unit 3, Nevinstown N1 Business Park, Swords, Co. Dublin  Streamline Kitchens & Bedrooms, Unit 5, N1 Business Park, Swords, Co. Dublin
1014(01).2a	Area (Ha): Area (m2): Description: County: Address:	0.00032 3.2 Access Road Dublin Verge off R132, Swords, Co. Dublin	Fingal County Council, County Hall, Main Street, Swords, Co. Dublin, K67 X8Y2	None	Owner(s)

## **Lands Being Temporarily Acquired**

Number on	Quantity,	Description, and situation of land	Owners or Reputed Owners	Lessees or Reputed Lessees	Occupiers
map deposited at NTA					
1014(02).2i	Area (Ha): Area (m2): Description: County: Address:	0.00058 5.8 Community Dublin Verge adjacent to R132, Swords, Co. Dublin	Fingal County Council, County Hall, Main Street, Swords, Co. Dublin, K67 X8Y2	None	Owner(s)
1014(06).2b	Area (Ha): Area (m2): Description: County: Address:	0.09059 905.9 Agriculture Dublin Ground adjacent to R132, Swords, Co. Dublin	Fingal County Council, County Hall, Main Street, Swords, Co. Dublin, K67 X8Y2	None	Owner(s)
1014(09).2a	Area (Ha): Area (m2): Description: County: Address:	0.01325 132.5 Access Road Dublin Plot at Old Stockhole Lane, Cloghran, Co. Dublin	Fingal County Council, County Hall, Main Street, Swords, Co. Dublin, K67 X8Y2	None	Owner(s)

# **Lands Being Temporarily Acquired**

Number on map	Quantity,	Description, and situation of land	Owners or Reputed Owners	Lessees or Reputed Lessees	Occupiers
deposited at NTA					
1014(14).2a	Area (Ha): Area (m2): Description: County: Address:	0.00867 86.7 Access Road Dublin Access road to Halpenny Golf, off R132, Swords, Co. Dublin	Fingal County Council, County Hall, Main Street, Swords, Co. Dublin, K67 X8Y2	None	Owner(s)
1014(16).2i	Area (Ha): Area (m2): Description: County: Address:	0.00120 12.0 Community Dublin Grass verge along Swords Road, Santry, Dublin 9	Fingal County Council, County Hall, Main Street, Swords, Co. Dublin, K67 X8Y2	None	Owner(s)
1015(2).2d	Area (Ha): Area (m2): Description: County: Address:	0.03642 364.2 House Garden Dublin Verge adjoining Kilronan Equestrian Centre, Cloghran, Swords, Co. Dublin	Fingal County Council, County Hall, Main Street, Swords, Co. Dublin, K67 X8Y2	None	Owner(s)

# **Lands Being Temporarily Acquired**

Number on	,	Description, and situation of land	Owners or Reputed Owners	Lessees or Reputed Lessees	-
map deposited at NTA			-	-	-
1015(2).2d	Area (Ha):	0.03642	Ms. Helena Dawson,		
(cont'd)	Area (m2):	364.2	Kilronan House & Equestrian		
	Description:	House Garden	Centre,		
	County:	Dublin	Cloghran,		
	Address:	Verge adjoining Kilronan Equestrian	Swords,		
		Centre, Cloghran, Swords, Co.	Co. Dublin		
		Dublin			
1015(4).2b	Area (Ha):	0.03513	Fingal County Council,	None	Owner(s)
	Area (m2):	351.3	County Hall,		
	Description:	Agriculture	Main Street,		
	County:	Dublin	Swords,		
	Address:	Verge adjoining Kilronan Equestrian	Co. Dublin,		
		Centre, Cloghran, Swords, Co.	K67 X8Y2		
		Dublin			
			Ms. Helena Dawson,		
			Kilronan House & Equestrian		
			Centre,		
			Cloghran,		
			Swords,		
			Co. Dublin		

# **Lands Being Temporarily Acquired**

Number on map	Quantity,	Description, and situation of land	Owners or Reputed Owners	Lessees or Reputed Lessees	Occupiers
deposited at					
NTA		<u></u>			
1016(1).2a	Area (Ha):	0.01601	Fingal County Council,	None	Owner(s)
	Area (m2):	160.1	County Hall,		
	Description:	Access Road	Main Street,		
	County:	Dublin	Swords,		
	Address:	Public ground adjacent to R132,	Co. Dublin,		
		Swords, Co. Dublin	K67 X8Y2		
					McComish Concrete Products, c/o Shaun McComish, Fosterstown North,
					Swords,
					Dublin,
					K67F978
					Mr. Shaun McComish, The Lodge, Fosterstown South, Swords, Dublin, K67 XD53

## **Lands Being Temporarily Acquired**

Number on map deposited at NTA	Quantity,	Description, and situation of land	Owners or Reputed Owners	Lessees or Reputed Lessees	Occupiers
1016(2).2i	Area (Ha): Area (m2): Description: County: Address:	0.00127 12.7 Community Dublin Public ground adjacent to R132, Swords, Co. Dublin	Fingal County Council, County Hall, Main Street, Swords, Co. Dublin, K67 X8Y2	None	Owner(s)  McComish Concrete Products, c/o Shaun McComish, Fosterstown North, Swords, Dublin, K67F978  Mr. Shaun McComish, The Lodge, Fosterstown South, Swords, Dublin, K67 XD53

# **Lands Being Temporarily Acquired**

Number on		Description, and situation of land	Owners or Reputed Owners	Lessees or Reputed Lessees	Occupiers
map deposited at NTA					
1017(5).2a	Area (Ha): Area (m2): Description: County: Address:	0.03651 365.1 Access Road Dublin Outside Glenmore House, Nevinstown, Swords, Co. Dublin	Fingal County Council, County Hall, Main Street, Swords, Co. Dublin, K67 X8Y2  Glenmore Accommodation Ltd, c/o Rebecca Gibney, Nevinstown, Swords, Co. Dublin, K67 C6Y5	None	Owner(s)
1017(6).2c	Area (Ha): Area (m2): Description: County: Address:	0.00321 32.1 Commercial Dublin Outside Glenmore House, Nevinstown, Swords, Co. Dublin	Fingal County Council, County Hall, Main Street, Swords, Co. Dublin, K67 X8Y2	None	Owner(s)

## **Lands Being Temporarily Acquired**

Number on	Quantity,	Description, and situation of land	Owners or Reputed Owners	Lessees or Reputed Lessees	Occupiers
map deposited at NTA					
1017(6).2c	Area (Ha):	0.00321	Glenmore Accommodation Ltd,		
(cont'd)	Area (m2):	32.1	c/o Rebecca Gibney,		
	Description:	Commercial	Nevinstown,		
	County:	Dublin	Swords,		
	Address:	Outside Glenmore House,	Co. Dublin,		
		Nevinstown, Swords, Co. Dublin	K67 C6Y5		
1017(7).2i	Area (Ha):	0.00689	Fingal County Council,	None	Owner(s)
	Area (m2):	68.9	County Hall,		
	Description:	Community	Main Street,		
	County:	Dublin	Swords,		
	Address:	Outside Glenmore House,	Co. Dublin,		
		Nevinstown, Swords, Co. Dublin	K67 X8Y2		
			Glenmore Accommodation Ltd,		
			c/o Rebecca Gibney,		
			Nevinstown,		
			Swords,		
			Co. Dublin,		
			K67 C6Y5		
			*		

# **Lands Being Temporarily Acquired**

Number on	Quantity,	Description, and situation of land	Owners or Reputed Owners	Lessees or Reputed Lessees	Occupiers
map deposited at					
NTA					
1017(8).2i	Area (Ha): Area (m2): Description: County: Address:	0.00864 86.4 Community Dublin Outside Glenmore House, Nevinstown, Swords, Co. Dublin	Fingal County Council, County Hall, Main Street, Swords, Co. Dublin, K67 X8Y2  Glenmore Accommodation Ltd, c/o Rebecca Gibney, Nevinstown, Swords, Co. Dublin, K67 C6Y5	None	Owner(s)
1018(3).2b	Area (Ha): Area (m2): Description: County: Address:	0.00105 10.5 Agriculture Dublin Entrance to Kilronan Equestrian Centre, Cloghran, Swords, Co. Dublin	Ms. Helena Dawson, Kilronan House & Equestrian Centre, Cloghran, Swords, Co. Dublin	None	Owner(s)

# **Lands Being Temporarily Acquired**

Number on map deposited at NTA	Quantity,	Description, and situation of land	Owners or Reputed Owners	Lessees or Reputed Lessees	Occupiers
1018(4).2d	Area (Ha): Area (m2): Description: County: Address:	0.00212 21.2 House Garden Dublin Entrance to Kilronan Equestrian Centre, Cloghran, Swords, Co. Dublin	Ms. Helena Dawson, Kilronan House & Equestrian Centre, Cloghran, Swords, Co. Dublin	None	Owner(s)
1019(2).2i	Area (Ha): Area (m2): Description: County: Address:	0.02808 280.8 Community Dublin Verge adjoining Kilronan Equestrian Centre, Cloghran, Swords, Co. Dublin	Ms. Helena Dawson, Kilronan House & Equestrian Centre, Cloghran, Swords, Co. Dublin	None	Owner(s)  Fingal Body Transformations, D1 Metropoint Business Park, Swords, Co. Dublin, K67K038

# **Lands Being Temporarily Acquired**

Number on	Quantity,	Description, and situation of land	Owners or Reputed Owners	Lessees or Reputed Lessees	Occupiers
map deposited at NTA					
1019(2).2i (cont'd)	Area (Ha): Area (m2): Description: County: Address:	0.02808 280.8 Community Dublin Verge adjoining Kilronan Equestrian Centre, Cloghran, Swords, Co. Dublin			Fingal County Council, County Hall, Main Street, Swords, Co. Dublin, K67 X8Y2
1020(2).2i	Area (Ha): Area (m2): Description: County: Address:	0.04954 495.4 Community Dublin Verge adjacent to National Show Centre, Cloghran, Swords, Co. Dublin	Fingal County Council, County Hall, Main Street, Swords, Co. Dublin, K67 X8Y2	None	Owner(s)
			The Irish Kennel Club CLG, c/o Karen Murphy, Fottrell House, Greenmount Office Park, Harolds Cross Road, Dublin 6W, D6W PF76		Health Service Executive, Dr. Steevens' Hospital, Dublin 8

# **Lands Being Temporarily Acquired**

Number on		Description, and situation of land	Owners or Reputed Owners	Lessees or Reputed Lessees	
map deposited at NTA					
1020(2).2i (cont'd)	Area (Ha): Area (m2): Description: County: Address:	0.04954 495.4 Community Dublin Verge adjacent to National Show Centre, Cloghran, Swords, Co. Dublin			National Show Centre, Kettles Lane, Cloghran, Swords, Co. Dublin, K67VF43  The Irish Kennel Club CLG, c/o Karen Murphy, Fottrell House, Greenmount Office Park, Harolds Cross Road, Dublin 6W, D6W PF76
1021(2).2i	Area (Ha): Area (m2): Description: County: Address:	0.00366 36.6 Community Dublin Entrance to Kettle's Lane, Cloghran, Swords, Co. Dublin	The Irish Kennel Club CLG, c/o Karen Murphy, Fottrell House, Greenmount Office Park, Harolds Cross Road, Dublin 6W, D6W PF76	None	Owner(s)

## **Lands Being Temporarily Acquired**

Number on	Quantity,	Description, and situation of land	Owners or Reputed Owners	Lessees or Reputed Lessees	Occupiers
map deposited at NTA					
1021(2).2i (cont'd)	Area (Ha): Area (m2): Description: County: Address:	0.00366 36.6 Community Dublin Entrance to Kettle's Lane, Cloghran, Swords, Co. Dublin			Fingal County Council, County Hall, Main Street, Swords, Co. Dublin, K67 X8Y2  National Show Centre, Kettles Lane, Cloghran, Swords, Co. Dublin, K67VF43
1022(3).2c	Area (Ha): Area (m2): Description: County: Address:	0.04550 455.0 Commercial Dublin Grass Verge to front of Metropoint Business Park, Nevinstown East, Swords, Co. Dublin	Ms. Helena Dawson, Kilronan House & Equestrian Centre, Cloghran, Swords, Co. Dublin	None	Owner(s)

# **Lands Being Temporarily Acquired**

Number on	Quantity,	Description, and situation of land	Owners or Reputed Owners	Lessees or Reputed Lessees	Occupiers
map deposited at		• /			
NTA					
_	Area (Ha): Area (m2): Description: County: Address:	0.04550 455.0 Commercial Dublin Grass Verge to front of Metropoint Business Park, Nevinstown East, Swords, Co. Dublin	Pecan Investments Limited, 38 Main Street, Swords, Co. Dublin, K67E0A2		Apo Valet Parking Dublin Limited, Park View House, Beech Hill Office Campus, Beech Hill Road, Clonskeagh, Dublin 4, D04A563  Barry Power Golf Academy, Drynam Park Golf Centre, Kettles Lane, Swords, Co. Dublin, K67N6C4
					Bathrooms & More, A3 Metropoint Business Park, Swords, Co. Dublin, K67DC84

# **Lands Being Temporarily Acquired**

Number on	Quantity,	Description, and situation of land	Owners or Reputed Owners	Lessees or Reputed Lessees	Occupiers
map					
deposited at					
NTA					
1022(3).2c	Area (Ha):	0.04550			Drynam Park Golf Centre,
(cont'd)	Area (m2):	455.0			Kettles Lane,
	Description:	Commercial			Swords,
	County:	Dublin			Co. Dublin,
	Address:	Grass Verge to front of Metropoint			K67N6C4
		Business Park, Nevinstown East,			
		Swords, Co. Dublin			
					Electric Bike Store Limited,
					A1 - A2 Metropoint Business
					Park,
					Swords,
					Co. Dublin,
					K67DY05
					Fingal County Council,
					County Hall,
					Main Street,
					Swords,
					Co. Dublin,
					K67 X8Y2

# **Lands Being Temporarily Acquired**

		sisting of a nouse or nouses until for num		<u> </u>	
Number on	Quantity,	Description, and situation of land	Owners or Reputed Owners	Lessees or Reputed Lessees	Occupiers
map					
deposited at					
NTA					
1022(3).2c	Area (Ha):	0.04550			Gold Star Chaffeur Drive,
(cont'd)	Area (m2):	455.0			A1 Metropoint Business Park,
	Description:	Commercial			Swords,
	County:	Dublin			Co. Dublin,
	Address:	Grass Verge to front of Metropoint			K67WF85
		Business Park, Nevinstown East,			
		Swords, Co. Dublin			
		,			
					House Of Swag,
					B6 Metropoint Business Park,
					Swords,
					Co. Dublin,
					K67VH57
					Katie's Furry Tails,
					B1 Metropoint Business Park,
					Swords,
					Co. Dublin,
					K67 V0N8

# **Lands Being Temporarily Acquired**

		sisting of a nouse or nouses until for number	<u> </u>	, <del></del>	*
Number on	Quantity,	Description, and situation of land	Owners or Reputed Owners	Lessees or Reputed Lessees	Occupiers
map					
deposited at					
NTA					
1022(3).2c	Area (Ha):	0.04550			M.T. Services,
(cont'd)	Area (m2):	455.0			A2 Metropoint Business Park,
	Description:	Commercial			Swords,
	County:	Dublin			Co. Dublin,
	Address:	Grass Verge to front of Metropoint			K67DY05
		Business Park, Nevinstown East,			
		Swords, Co. Dublin			
					Nail & Beauty Systems,
					A4 Metropoint Business Park,
					Swords,
					Co. Dublin,
					K67VW40
					The Car Spa,
					A1 Metropoint Business Park,
					Swords,
					Co. Dublin,
					K67WF85

## **Lands Being Temporarily Acquired**

Number on map deposited at NTA	Quantity,	Description, and situation of land	Owners or Reputed Owners	Lessees or Reputed Lessees	Occupiers
1022(4).2i	Area (Ha): Area (m2): Description: County: Address:	0.00811 81.1 Community Dublin Grass Verge to front of Metropoint Business Park, Nevinstown East, Swords, Co. Dublin	Ms. Helena Dawson, Kilronan House & Equestrian Centre, Cloghran, Swords, Co. Dublin  Pecan Investments Limited, 38 Main Street, Swords, Co. Dublin, K67E0A2	None	Apo Valet Parking Dublin Limited, Park View House, Beech Hill Office Campus, Beech Hill Road, Clonskeagh, Dublin 4, D04A563  Barry Power Golf Academy, Drynam Park Golf Centre, Kettles Lane, Swords, Co. Dublin, K67N6C4

## **Lands Being Temporarily Acquired**

Number on	Quantity,	Description, and situation of land	Owners or Reputed Owners	Lessees or Reputed Lessees	Occupiers
map deposited at NTA					
1022(4).2i (cont'd)	Area (Ha): Area (m2): Description: County:	0.00811 81.1 Community Dublin Grees Verse to front of Metropoint			Bathrooms & More, A3 Metropoint Business Park, Swords, Co. Dublin, K67DC84
	Address:	Grass Verge to front of Metropoint Business Park, Nevinstown East, Swords, Co. Dublin			Drynam Park Golf Centre, Kettles Lane, Swords, Co. Dublin, K67N6C4
					Electric Bike Store Limited, A1 - A2 Metropoint Business Park, Swords, Co. Dublin, K67DY05

# **Lands Being Temporarily Acquired**

		sisting of a nouse or nouses until for number	<u> </u>	, <del></del>	
Number on	Quantity,	Description, and situation of land	Owners or Reputed Owners	<b>Lessees or Reputed Lessees</b>	Occupiers
map					
deposited at					
NTA					
1022(4).2i	Area (Ha):	0.00811			Fingal County Council,
(cont'd)	Area (m2):	81.1			County Hall,
	Description:	Community			Main Street,
	County:	Dublin			Swords,
	Address:	Grass Verge to front of Metropoint			Co. Dublin,
		Business Park, Nevinstown East,			K67 X8Y2
		Swords, Co. Dublin			
					Gold Star Chaffeur Drive,
					A1 Metropoint Business Park,
					Swords,
					Co. Dublin,
					K67WF85
					House Of Swag,
					B6 Metropoint Business Park,
					Swords,
					Co. Dublin,
					K67VH57

## **Lands Being Temporarily Acquired**

Number on		Description, and situation of land	Owners or Reputed Owners	Lessees or Reputed Lessees	Occupiers
map deposited at NTA		•	-	•	-
1022(4).2i	Area (Ha):	0.00811			Katie's Furry Tails,
(cont'd)	Area (m2):	81.1			B1 Metropoint Business Park,
	Description:	Community			Swords,
	County:	Dublin			Co. Dublin,
	Address:	Grass Verge to front of Metropoint			K67 V0N8
		Business Park, Nevinstown East,			
		Swords, Co. Dublin			
					M.T. Services, A2 Metropoint Business Park, Swords, Co. Dublin, K67DY05  Nail & Beauty Systems, A4 Metropoint Business Park, Swords, Co. Dublin, K67VW40

# **Lands Being Temporarily Acquired**

Number on	Quantity,	Description, and situation of land	Owners or Reputed Owners	<b>Lessees or Reputed Lessees</b>	Occupiers
map deposited at NTA					
1022(4).2i	Area (Ha):	0.00811			The Car Spa,
(cont'd)	Area (m2):	81.1			A1 Metropoint Business Park,
	Description:	Community			Swords,
	County:	Dublin			Co. Dublin,
	Address:	Grass Verge to front of Metropoint			K67WF85
		Business Park, Nevinstown East,			
		Swords, Co. Dublin			
1023(2).2i	Area (Ha):	0.01092	DAA Public Limited Company,	None	Owner(s)
	Area (m2):	109.2	Three The Green,		
	Description:	Community	Dublin Airport Central,		
	County:	Dublin	Dublin Airport,		
	Address:	Land West of Junction of R132	Swords,		
		Dublin Rd and Naul Rd, Cloghran,	Co. Dublin,		
		Co. Dublin	K67 X4X5		
			Fingal County Council,		Irish Water,
			County Hall,		Colvill House,
			Main Street,		24-26 Talbot Street,
			Swords,		Dublin 1,
			Co. Dublin,		D01 NP86
I			K67 X8Y2		

# **Lands Being Temporarily Acquired**

Number on		Description, and situation of land	Owners or Reputed Owners	Lessees or Reputed Lessees	Occupiers
map deposited at NTA					
1024(2).2i	Area (Ha): Area (m2): Description: County: Address:	0.01182 118.2 Community Dublin Land to East of R132 Dublin Road, in front of Coachmans Inn, Cloghran, Co. Dublin	Fingal County Council, County Hall, Main Street, Swords, Co. Dublin, K67 X8Y2	None	Owner(s)  DAA Public Limited Company, Three The Green, Dublin Airport Central, Dublin Airport, Swords, Co. Dublin, K67 X4X5
1025(2).2c	Area (Ha): Area (m2): Description: County: Address:	0.01463 146.3 Commercial Dublin Land to East of R132 Dublin Road, in front of Coachmans Inn, Cloghran, Co. Dublin	Fingal County Council, County Hall, Main Street, Swords, Co. Dublin, K67 X8Y2	None	DAA Public Limited Company, Three The Green, Dublin Airport Central, Dublin Airport, Swords, Co. Dublin, K67 X4X5

# **Lands Being Temporarily Acquired**

Number on	Quantity,	Description, and situation of land	Owners or Reputed Owners	Lessees or Reputed Lessees	Occupiers
map deposited at NTA					
1025(2).2c	Area (Ha):	0.01463			Flexlease Ltd.,
(cont'd)	Area (m2):	146.3			Lanis View,
	Description: County:	Commercial Dublin			Turvey Avenue, Donabate,
	Address:	Land to East of R132 Dublin Road,			Co. Dublin,
		in front of Coachmans Inn, Cloghran, Co. Dublin			K36A074
					Mr. Patrick Fitzsimons, Old School House,
					Cloghran, Co. Dublin
					Par-Fit GRP (Moulds & Products) Ltd., Old Schoolhouse Works, Cloghran, Swords, Co. Dublin

## **Lands Being Temporarily Acquired**

Number on		Description, and situation of land	Owners or Reputed Owners	Lessees or Reputed Lessees	Occupiers
map deposited at NTA		• /	•	·	
1025(3).2c	Area (Ha): Area (m2): Description: County: Address:	0.01400 140.0 Commercial Dublin Land to East of R132 Dublin Road, in front of Coachmans Inn, Cloghran, Co. Dublin	Fingal County Council, County Hall, Main Street, Swords, Co. Dublin, K67 X8Y2	None	DAA Public Limited Company, Three The Green, Dublin Airport Central, Dublin Airport, Swords, Co. Dublin, K67 X4X5  Flexlease Ltd., Lanis View, Turvey Avenue, Donabate, Co. Dublin, K36A074  Mr. Patrick Fitzsimons, Old School House, Cloghran, Co. Dublin

# **Lands Being Temporarily Acquired**

Number on map deposited at NTA	Quantity,	Description, and situation of land	Owners or Reputed Owners	Lessees or Reputed Lessees	Occupiers
1025(3).2c	Area (Ha):	0.01400			Par-Fit GRP (Moulds &
(cont'd)	Area (m2): Description:	140.0 Commercial			Products) Ltd., Old Schoolhouse Works,
	County:	Dublin			Cloghran,
	Address:	Land to East of R132 Dublin Road,			Swords,
		in front of Coachmans Inn, Cloghran, Co. Dublin			Co. Dublin
1026(2).2c	Area (Ha):	0.03941	Fingal County Council,	None	Owner(s)
	Area (m2):	394.1	County Hall,		
	Description:	Commercial	Main Street,		
	County:	Dublin	Swords,		
	Address:	Land to East of R132 Dublin Road,	Co. Dublin,		
		in front of Coachmans Inn, Cloghran, Co. Dublin	K67 X8Y2		
			The Coach Ltd.,		
			c/o Hugh Curran,		
			College House,		
			Rock Road,		
			Blackrock,		
			Co. Dublin,		
			A94F9X9		

# **Lands Being Temporarily Acquired**

Number on		Description, and situation of land	Owners or Reputed Owners	Lessees or Reputed Lessees	Occupiers
map					
deposited at NTA					
1027(2).2b	Area (Ha):	0.01695	DAA Public Limited Company,	None	Owner(s)
	Area (m2):	169.5	Three The Green,		
	Description:	Agriculture	Dublin Airport Central,		
	County:	Dublin	Dublin Airport,		
	Address:	Land north west of junction of R132	Swords,		
		Dublin Rd. and Naul Road, Cloghran,	Co. Dublin,		
		Co. Dublin	K67 X4X5		
1028(03).2b	Area (Ha):	0.10931	DAA Public Limited Company,	None	Owner(s)
1020(03).20	Area (m2):	1093.1	Three The Green,	Trone	owner(s)
	Description:	Agriculture	Dublin Airport Central,		
	County:	Dublin	Dublin Airport,		
	Address:	Land north-west of junction of R132	Swords,		
		Dublin Rd. and Naul Road, Cloghran,	Co. Dublin,		
		Co. Dublin	K67 X4X5		
			Fingal County Council,		
			County Hall,		
			Main Street,		
			Swords,		
			Co. Dublin,		
			K67 X8Y2		
			KU/ AU12		

# **Lands Being Temporarily Acquired**

Number on		Description, and situation of land	Owners or Reputed Owners	Lessees or Reputed Lessees	Occupiers
map					
deposited at NTA					
1028(04).2b	Area (Ha): Area (m2): Description: County: Address:	0.01945 194.5 Agriculture Dublin Land north-west of junction of R132 Dublin Rd. and Naul Road, Cloghran, Co. Dublin	DAA Public Limited Company, Three The Green, Dublin Airport Central, Dublin Airport, Swords, Co. Dublin, K67 X4X5  Fingal County Council, County Hall, Main Street, Swords, Co. Dublin, K67 X8Y2	None	Owner(s)
1028(07).2i	Area (Ha): Area (m2): Description: County: Address:	0.22649 2264.9 Community Dublin Land north-east of junction of R132 Dublin Rd. and Stockhole Lane, Cloghran, Co. Dublin	DAA Public Limited Company, Three The Green, Dublin Airport Central, Dublin Airport, Swords, Co. Dublin, K67 X4X5	None	Owner(s)

# **Lands Being Temporarily Acquired**

Number on		Description, and situation of land	Owners or Reputed Owners	Lessees or Reputed Lessees	-
map					
deposited at NTA					
1028(07).2i	Area (Ha):	0.22649	Fingal County Council,		
(cont'd)	Area (m2):	2264.9	County Hall,		
	Description:	Community	Main Street,		
	County:	Dublin	Swords,		
	Address:	Land north-east of junction of R132	Co. Dublin,		
		Dublin Rd. and Stockhole Lane,	K67 X8Y2		
		Cloghran, Co. Dublin			
1028(09).2c	Area (Ha):	0.00201	DAA Public Limited Company,	None	Owner(s)
	Area (m2):	20.1	Three The Green,		
	Description:	Commercial	Dublin Airport Central,		
	County:	Dublin	Dublin Airport,		
	Address:	Land to North of Main Entrance to	Swords,		
		Dublin Airport, Cloghran, Co. Dublin	Co. Dublin,		
			K67 X4X5		
			Fingal County Council,		
			County Hall,		
			Main Street,		
			Swords,		
			Co. Dublin,		
			K67 X8Y2		

# **Lands Being Temporarily Acquired**

Number on		Description, and situation of land	Owners or Reputed Owners	Lessees or Reputed Lessees	
map deposited at NTA					
1028(10).2c	Area (Ha): Area (m2): Description: County: Address:	0.01646 164.6 Commercial Dublin Land to North of Main Entrance to Dublin Airport, Cloghran, Co. Dublin	DAA Public Limited Company, Three The Green, Dublin Airport Central, Dublin Airport, Swords, Co. Dublin, K67 X4X5  Fingal County Council, County Hall, Main Street, Swords, Co. Dublin, K67 X8Y2	None	Owner(s)
1028(12).2c	Area (Ha): Area (m2): Description: County: Address:	0.02228 222.8 Commercial Dublin Land to South of Main Entrance to Dublin Airport and West of R 132 Swords Road, Cloghran, Co. Dublin	DAA Public Limited Company, Three The Green, Dublin Airport Central, Dublin Airport, Swords, Co. Dublin, K67 X4X5	None	Owner(s)

# **Lands Being Temporarily Acquired**

Number on		Description, and situation of land	Owners or Reputed Owners	Lessees or Reputed Lessees	Occupiers
map					
deposited at NTA					
1028(12).2c	Area (Ha):	0.02228	Fingal County Council,		
(cont'd)	Area (m2):	222.8	County Hall,		
	Description:	Commercial	Main Street,		
	County:	Dublin	Swords,		
	Address:	Land to South of Main Entrance to	Co. Dublin,		
		Dublin Airport and West of R 132	K67 X8Y2		
		Swords Road, Cloghran, Co. Dublin			
1028(14).2i	Area (Ha):	0.09457	DAA Public Limited Company,	None	Owner(s)
	Area (m2):	945.7	Three The Green,		
	Description:	Community	Dublin Airport Central,		
	County:	Dublin	Dublin Airport,		
	Address:	Grass area adjacent to R132, Dublin	Swords,		
		Road, Swords, Co. Dublin	Co. Dublin,		
			K67 X4X5		
			Fingal County Council,		
			County Hall,		
			Main Street,		
			Swords,		
			Co. Dublin,		
			K67 X8Y2		
			KU/ A012		

## **Lands Being Temporarily Acquired**

Number on	Quantity,	Description, and situation of land	Owners or Reputed Owners	Lessees or Reputed Lessees	Occupiers
map deposited at NTA					-
1029(4).2c	Area (Ha): Area (m2): Description: County: Address:	0.01258 125.8 Commercial Dublin Swords Veterinary Hospital, Milton Fields, Pinnockhill, Swords, Co. Dublin, K67 YX67	Fingal County Council, County Hall, Main Street, Swords, Co. Dublin, K67 X8Y2  Mr. Conor O'Scanaill, 'Ceim Dearg', Miltonsfields, Swords, Co. Dublin  Mrs. Maureen O'Scanaill, Ceim Dearg', Miltonsfields, Swords, Co. Dublin	None	Devonmill Ltd., 31 Northwood Court, Northwood Park, Santry, Dublin 9  Mr. Conor O'Scanaill, 'Ceim Dearg', Miltonsfields, Swords, Co. Dublin  Mr. David Daly, Estuary House, New Street, Malahide, Co. Dublin, K36 KH32

# **Lands Being Temporarily Acquired**

Number on	Quantity,	Description, and situation of land	Owners or Reputed Owners	Lessees or Reputed Lessees	Occupiers
map deposited at NTA					
1029(4).2c (cont'd)	Area (Ha): Area (m2): Description: County: Address:	0.01258 125.8 Commercial Dublin Swords Veterinary Hospital, Milton Fields, Pinnockhill, Swords, Co. Dublin, K67 YX67			Ms. Maire Ui Scanaill, 'Ceim Dearg', Miltonsfields, Swords, Co. Dublin
1029(5).2c	Area (Ha): Area (m2): Description: County: Address:	0.05453 545.3 Commercial Dublin Swords Veterinary Hospital, Milton Fields, Pinnockhill, Swords, Co. Dublin, K67 YX67	Fingal County Council, County Hall, Main Street, Swords, Co. Dublin, K67 X8Y2  Mr. Conor O'Scanaill, 'Ceim Dearg', Miltonsfields, Swords, Co. Dublin	None	Devonmill Ltd., 31 Northwood Court, Northwood Park, Santry, Dublin 9  Mr. Conor O'Scanaill, 'Ceim Dearg', Miltonsfields, Swords, Co. Dublin

## **Lands Being Temporarily Acquired**

Number on	Quantity,	Description, and situation of land	Owners or Reputed Owners	Lessees or Reputed Lessees	Occupiers
map deposited at NTA					
1029(5).2c	Area (Ha):	0.05453	Mrs. Maureen O'Scanaill,		Mr. David Daly,
(cont'd)	Area (m2):	545.3	Ceim Dearg',		Estuary House,
	Description:	Commercial	Miltonsfields,		New Street,
	County:	Dublin	Swords,		Malahide,
	Address:	Swords Veterinary Hospital, Milton	Co. Dublin		Co. Dublin,
		Fields, Pinnockhill, Swords, Co.			K36 KH32
		Dublin, K67 YX67			
					Ms. Maire Ui Scanaill, 'Ceim Dearg', Miltonsfields, Swords, Co. Dublin
1029(6).2i	Area (Ha):	0.00437	Fingal County Council,	None	Devonmill Ltd.,
	Area (m2):	43.7	County Hall,		31 Northwood Court,
	Description:	Community	Main Street,		Northwood Park,
	County:	Dublin	Swords,		Santry,
	Address:	Swords Veterinary Hospital, Milton	Co. Dublin,		Dublin 9
		Fields, Pinnockhill, Swords, Co.	K67 X8Y2		
		Dublin, K67 YX67			

## **Lands Being Temporarily Acquired**

Number on	Quantity,	Description, and situation of land	Owners or Reputed Owners	Lessees or Reputed Lessees	Occupiers
map deposited at NTA					
1029(6).2i (cont'd)	Area (Ha): Area (m2): Description: County: Address:	0.00437 43.7 Community Dublin Swords Veterinary Hospital, Milton	Mr. Conor O'Scanaill, 'Ceim Dearg', Miltonsfields, Swords, Co. Dublin		Mr. Conor O'Scanaill, 'Ceim Dearg', Miltonsfields, Swords, Co. Dublin
	Address.	Fields, Pinnockhill, Swords, Co. Dublin, K67 YX67	Co. Duomi		Co. Buolin
			Mrs. Maureen O'Scanaill, Ceim Dearg',		Mr. David Daly, Estuary House,
			Miltonsfields,		New Street,
			Swords,		Malahide,
			Co. Dublin		Co. Dublin, K36 KH32
					Ms. Maire Ui Scanaill, 'Ceim Dearg', Miltonsfields, Swords, Co. Dublin

## **Lands Being Temporarily Acquired**

Number on	Quantity,	Description, and situation of land	Owners or Reputed Owners	<b>Lessees or Reputed Lessees</b>	Occupiers
map deposited at NTA					
1030(2).2i	Area (Ha): Area (m2): Description: County: Address:	0.00687 68.7 Community Dublin Access to O'Scanaill Veterinary and Ceim Dearg, Miltonsfields, Swords, Co. Dublin	Fingal County Council, County Hall, Main Street, Swords, Co. Dublin, K67 X8Y2  Mr. Conor McGreevy, Clonaloney, 223 Mount Prospect Avenue, Dublin 3, D03DX04  Mr. Conor O'Scanaill, 'Ceim Dearg', Miltonsfields, Swords, Co. Dublin	None	Mr. Conor O'Scanaill, 'Ceim Dearg', Miltonsfields, Swords, Co. Dublin  Mrs. Maureen O'Scanaill, Ceim Dearg', Miltonsfields, Swords, Co. Dublin  Ms. Maire Ui Scanaill, 'Ceim Dearg', Miltonsfields, Swords, Co. Dublin  Coim Dearg', Miltonsfields, Swords, Co. Dublin

# **Lands Being Temporarily Acquired**

Number on		Description, and situation of land	Owners or Reputed Owners	Lessees or Reputed Lessees	Occupiers
map	, , , , , , , , , , , , , , , , , , ,	•	•		•
deposited at					
NTA					
1030(2).2i	Area (Ha):	0.00687	Mr. Darren Taylor,		
(cont'd)	Area (m2):	68.7	Spion Kop,		
	Description:	Community	Dungriffen Villas,		
	County:	Dublin	Howth,		
	Address:	Access to O'Scanaill Veterinary and	Co. Dublin		
		Ceim Dearg, Miltonsfields, Swords,			
		Co. Dublin			
			Mr. Hugh McGreevy,		
			Clonaloney,		
			223 Mount Prospect Avenue,		
			Dublin 3,		
			D03DX04		
			Mr. Matthew Taylor,		
			Spion Kop,		
			Dungriffen Villas,		
			Howth,		
			Co. Dublin		

## **Lands Being Temporarily Acquired**

Number on	Quantity,	Description, and situation of land	Owners or Reputed Owners	Lessees or Reputed Lessees	Occupiers
map					
deposited at					
NTA					
1030(2).2i	Area (Ha):	0.00687	Mr. Peter McGreevy,		
(cont'd)	Area (m2):	68.7	South Hill,		
	Description:	Community	Sutton,		
	County:	Dublin	Dublin 13		
	Address:	Access to O'Scanaill Veterinary and			
		Ceim Dearg, Miltonsfields, Swords,			
		Co. Dublin			
			Mr. Robert McGreevy,		
			South Hill,		
			Sutton,		
			Dublin 13		
			Mar Marriago OlG and III		
			Mrs. Maureen O'Scanaill,		
			Ceim Dearg',		
			Miltonsfields,		
			Swords,		
			Co. Dublin		

# **Lands Being Temporarily Acquired**

Number on	Quantity,	Description, and situation of land	Owners or Reputed Owners	Lessees or Reputed Lessees	Occupiers
map deposited at					
NTA					
1030(2).2i	Area (Ha):	0.00687	Ms. Ciara McGreevy,		
(cont'd)	Area (m2):	68.7	Clonaloney,		
	Description:	Community	223 Mount Prospect Avenue,		
	County:	Dublin	Dublin 3,		
	Address:	Access to O'Scanaill Veterinary and	D03DX04		
		Ceim Dearg, Miltonsfields, Swords,			
		Co. Dublin			
			Ma Ellan MaCraeviv		
			Ms. Ellen McGreevy, Clonaloney,		
			223 Mount Prospect Avenue,		
			Dublin 3,		
			D03DX04		
			D03DA04		
			Ms. Emma McGreevy,		
			South Hill,		
			Sutton,		
			Dublin 13		

# **Lands Being Temporarily Acquired**

Number on	Quantity,	Description, and situation of land	Owners or Reputed Owners	Lessees or Reputed Lessees	Occupiers
map deposited at NTA					_
1030(2).2i	Area (Ha):	0.00687	Ms. Maire Ui Scanaill,		
(cont'd)	Area (m2):	68.7	'Ceim Dearg',		
	Description:	Community	Miltonsfields,		
	County:	Dublin	Swords,		
	Address:	Access to O'Scanaill Veterinary and	Co. Dublin		
		Ceim Dearg, Miltonsfields, Swords,			
		Co. Dublin			
1030(3).2i	Area (Ha):	0.00091	Fingal County Council,	None	Mr. Conor O'Scanaill,
	Area (m2):	9.1	County Hall,		'Ceim Dearg',
	Description:	Community	Main Street,		Miltonsfields,
	County:	Dublin	Swords,		Swords,
	Address:	Access to O'Scanaill Veterinary and	Co. Dublin,		Co. Dublin
		Ceim Dearg, Miltonsfields, Swords,	K67 X8Y2		
		Co. Dublin			
			Mr. Conor McGreevy,		Mrs. Maureen O'Scanaill,
			Clonaloney,		Ceim Dearg',
			223 Mount Prospect Avenue,		Miltonsfields,
			Dublin 3,		Swords,
			D03DX04		Co. Dublin

## **Lands Being Temporarily Acquired**

Number on	Quantity,	Description, and situation of land	Owners or Reputed Owners	Lessees or Reputed Lessees	Occupiers
map deposited at NTA					
1030(3).2i	Area (Ha):	0.00091	Mr. Conor O'Scanaill,		Ms. Maire Ui Scanaill,
(cont'd)	Area (m2):	9.1	'Ceim Dearg',		'Ceim Dearg',
	Description:	Community	Miltonsfields,		Miltonsfields,
	County:	Dublin	Swords,		Swords,
	Address:	Access to O'Scanaill Veterinary and Ceim Dearg, Miltonsfields, Swords, Co. Dublin	Co. Dublin		Co. Dublin
			Mr. Darren Taylor,		
			Spion Kop,		
			Dungriffen Villas,		
			Howth,		
			Co. Dublin		
			Mr. Hugh McGreevy,		
			Clonaloney,		
			223 Mount Prospect Avenue,		
			Dublin 3,		
			D03DX04		

## **Lands Being Temporarily Acquired**

Number on	Quantity,	Description, and situation of land	Owners or Reputed Owners	Lessees or Reputed Lessees	Occupiers
map					
deposited at					
NTA					
1030(3).2i	Area (Ha):	0.00091	Mr. Matthew Taylor,		
(cont'd)	Area (m2):	9.1	Spion Kop,		
	Description:	Community	Dungriffen Villas,		
	County:	Dublin	Howth,		
	Address:	Access to O'Scanaill Veterinary and	Co. Dublin		
		Ceim Dearg, Miltonsfields, Swords,			
		Co. Dublin			
			Mr. Peter McGreevy,		
			South Hill,		
			Sutton,		
			Dublin 13		
			Mr. Robert McGreevy,		
			South Hill,		
			Sutton,		
			Dublin 13		

## **Lands Being Temporarily Acquired**

Number on	Quantity,	Description, and situation of land	Owners or Reputed Owners	Lessees or Reputed Lessees	Occupiers
map deposited at NTA					
1030(3).2i	Area (Ha):	0.00091	Mrs. Maureen O'Scanaill,		
(cont'd)	Area (m2):	9.1	Ceim Dearg',		
	Description:	Community	Miltonsfields,		
	County:	Dublin	Swords,		
	Address:	Access to O'Scanaill Veterinary and Ceim Dearg, Miltonsfields, Swords, Co. Dublin	Co. Dublin		
			Ms. Ciara McGreevy,		
			Clonaloney,		
			223 Mount Prospect Avenue,		
			Dublin 3,		
			D03DX04		
			Ms. Ellen McGreevy,		
			Clonaloney,		
			223 Mount Prospect Avenue,		
			Dublin 3,		
			D03DX04		

# **Lands Being Temporarily Acquired**

Number on		Description, and situation of land	Owners or Reputed Owners	Lessees or Reputed Lessees	Occupiers
map deposited at NTA					
1030(3).2i	Area (Ha):	0.00091	Ms. Emma McGreevy,		
(cont'd)	Area (m2):	9.1	South Hill,		
	Description:	Community	Sutton,		
	County:	Dublin	Dublin 13		
	Address:	Access to O'Scanaill Veterinary and			
		Ceim Dearg, Miltonsfields, Swords,			
		Co. Dublin			
			Ms. Maire Ui Scanaill, 'Ceim Dearg', Miltonsfields, Swords, Co. Dublin		
1032(2).2c	Area (Ha):	0.00331	Fingal County Council,	None	DAA Public Limited
	Area (m2):	33.1	County Hall,		Company,
	Description:	Commercial	Main Street,		Three The Green,
	County:	Dublin	Swords,		Dublin Airport Central,
	Address:	Grass verge at R132 Swords Road,	Co. Dublin,		Dublin Airport,
		Co. Dublin	K67 X8Y2		Swords,
					Co. Dublin,
					K67 X4X5

# **Lands Being Temporarily Acquired**

Number on		Description, and situation of land	Owners or Reputed Owners	Lessees or Reputed Lessees	
map deposited at NTA					
1033(2).2c	Area (Ha): Area (m2): Description: County: Address:	0.02248 224.8 Commercial Dublin Plot to west of R132, Swords Road, Co. Dublin	DAA Public Limited Company, Three The Green, Dublin Airport Central, Dublin Airport, Swords, Co. Dublin, K67 X4X5  Devonton Ltd., c/o Aisling Hall, 23 Redleaf Business Park, Turvey Avenue, Donabate, Co. Dublin, K36CC03  Fingal County Council, County Hall, Main Street, Swords, Co. Dublin, K67 X8Y2	None	Owner(s)

# **Lands Being Temporarily Acquired**

Number on	Quantity,	Description, and situation of land	Owners or Reputed Owners	Lessees or Reputed Lessees	Occupiers
map deposited at NTA					
1034(1).2c	Area (Ha): Area (m2): Description: County: Address:	0.00909 90.9 Commercial Dublin Grass verge adjacent to Dublin Airport Green Car Park, Swords Road, Co. Dublin	DAA Public Limited Company, Three The Green, Dublin Airport Central, Dublin Airport, Swords, Co. Dublin, K67 X4X5	None	Fingal County Council, County Hall, Main Street, Swords, Co. Dublin, K67 X8Y2
1034(3).2i	Area (Ha): Area (m2): Description: County: Address:	0.00493 49.3 Community Dublin Green area adjacent to ALSAA, Old Airport Road, Co. Dublin	DAA Public Limited Company, Three The Green, Dublin Airport Central, Dublin Airport, Swords, Co. Dublin, K67 X4X5	None	Fingal County Council, County Hall, Main Street, Swords, Co. Dublin, K67 X8Y2
1034(4).2b	Area (Ha): Area (m2): Description: County: Address:	0.00412 41.2 Agriculture Dublin Grass Verge, Swords Road, Co. Dublin	DAA Public Limited Company, Three The Green, Dublin Airport Central, Dublin Airport, Swords, Co. Dublin, K67 X4X5	None	Fingal County Council, County Hall, Main Street, Swords, Co. Dublin, K67 X8Y2

# **Lands Being Temporarily Acquired**

Number on		Description, and situation of land	Owners or Reputed Owners	Lessees or Reputed Lessees	-
map deposited at NTA					
1035(2).2c	Area (Ha): Area (m2): Description: County: Address:	0.00576 57.6 Commercial Dublin Pavement to front of Kealy's of Cloghran, Swords Road, Co. Dublin	Kealy's of Cloghran, Swords Road, Cloghran, Swords, Dublin  Trendridge Limited, c/o Alison Kealy, Kealy's Pub, Old Airport Road, Cloghran, Swords, Dublin, K67P957	None	Fingal County Council, County Hall, Main Street, Swords, Co. Dublin, K67 X8Y2
1036(2).2d	Area (Ha): Area (m2): Description: County: Address:	0.00961 96.1 House Garden Dublin Corballis, Cloghran, Co. Dublin	Mr. Ciaran Crosbie, Corballis, Cloghran, Co. Dublin	None	Owner(s)

## **Lands Being Temporarily Acquired**

Number on	Quantity,	Description, and situation of land	Owners or Reputed Owners	<b>Lessees or Reputed Lessees</b>	Occupiers
map					
deposited at					
NTA					
1036(2).2d	Area (Ha):	0.00961	Ms. Mary Crosbie,		Fingal County Council,
(cont'd)	Area (m2):	96.1	Corballis,		County Hall,
	Description:	House Garden	Cloghran,		Main Street,
	County:	Dublin	Co. Dublin		Swords,
	Address:	Corballis, Cloghran, Co. Dublin			Co. Dublin,
					K67 X8Y2
			Ms. Una Crosbie,		
			Corballis,		
			Cloghran,		
			Co. Dublin		
			The Francisco Control		
			The Estate of Bridget Catherine		
			Crosbie, deceased,		
			c/o Una Crosbie,		
			Corballis,		
			Cloghran,		
			Co. Dublin		

## **Lands Being Temporarily Acquired**

Number on		Description, and situation of land	Owners or Reputed Owners	Lessees or Reputed Lessees	Occupiers
map	(	1. 1. 1. 1. 1. 1. 1. 1. 1. 1. 1. 1. 1. 1	· · · · · · · · · · · · · · · · · · ·		
deposited at					
NTA					
1038(2).2d	Area (Ha):	0.00298	Mr. Patrick Devoy,	None	Fingal County Council,
	Area (m2):	29.8	The Cottage,		County Hall,
	Description:	House Garden	Irishtown,		Main Street,
	County:	Dublin	Lusk,		Swords,
	Address:	San Antoine and Tig Mór, Swords	Co. Dublin		Co. Dublin,
		Road, Corballis, Co. Dublin			K67 X8Y2
			Ms. Elaine Devoy,		Mad4tales,
			The Cottage,		Irishtown,
			Irishtown,		Lusk,
			Lusk,		Co. Dublin,
			Co. Dublin		K45VN53
			The Personal Representatives in		The Occupier,
			the Estate of Brigid Devoy,		Airport Bed & Breakfast,
			deceased,		Tig Mor,
			c/o San Antoine,		Swords Road,
			Corballis,		Corballis,
			Cloghran,		Swords,
			Swords,		Co. Dublin,
			Co. Dublin		K67E634

# **Lands Being Temporarily Acquired**

Number on	Quantity,	Description, and situation of land	Owners or Reputed Owners	<b>Lessees or Reputed Lessees</b>	Occupiers
map deposited at NTA					
1038(2).2d	Area (Ha):	0.00298			The Occupier,
(cont'd)	Area (m2):	29.8			San Antoine,
	Description:	House Garden			Corballis,
	County:	Dublin			Cloghran,
	Address:	San Antoine and Tig Mór, Swords			Swords,
		Road, Corballis, Co. Dublin			Co. Dublin,
					K67 RW02
					The Occupier,
					Tig Mor,
					Swords Road,
					Corballis,
					Swords,
					Co. Dublin,
					K67E634
					The Personal Representatives
					in the Estate of Brigid Devoy,
					deceased,
					c/o San Antoine,
					Corballis,
					Cloghran,
					Swords,
					Co. Dublin

# **Lands Being Temporarily Acquired**

Number on map deposited at NTA	Quantity,	Description, and situation of land	Owners or Reputed Owners	Lessees or Reputed Lessees	Occupiers
1039(2).2d	Area (Ha): Area (m2): Description: County: Address:	0.00054 5.4 House Garden Dublin Cloghran Guest House, Swords Road, Corballis, Swords, Co. Dublin, K67EA03	Mr. Matthew Smith (Junior), 32B Markievicz House, Pearse Street, Dublin 2  Mr. Patrick Devoy, The Cottage, Irishtown, Lusk, Co. Dublin	None	Owner(s)  Fingal County Council, County Hall, Main Street, Swords, Co. Dublin, K67 X8Y2  The Occupier, Cloghran Guest House, Swords Road, Corballis, Swords, Dublin, K67EA03

# **Lands Being Temporarily Acquired**

Number on		Description, and situation of land	Owners or Reputed Owners	Lessees or Reputed Lessees	Occupiers
map deposited at NTA					
1042(2).2c	Area (Ha): Area (m2): Description: County: Address:	0.04435 443.5 Commercial Dublin Property at Airport, Swords Road, Co. Dublin	DAA Public Limited Company, Three The Green, Dublin Airport Central, Dublin Airport, Swords, Co. Dublin, K67 X4X5	None	Ervia, Webworks, Eglinton Street, Cork, T12YHR3  Fingal County Council, County Hall, Main Street, Swords, Co. Dublin, K67 X8Y2
1043(2).2b	Area (Ha): Area (m2): Description: County: Address:	0.00464 46.4 Agriculture Dublin Lands adjacent to entrance to Dardistown Cemetery, Swords Road, Co. Dublin	DAA Public Limited Company, Three The Green, Dublin Airport Central, Dublin Airport, Swords, Co. Dublin, K67 X4X5	None	Owner(s)

# **Lands Being Temporarily Acquired**

Number on	Quantity,	Description, and situation of land	Owners or Reputed Owners	Lessees or Reputed Lessees	Occupiers
map deposited at NTA					
1043(2).2b	Area (Ha):	0.00464	Dublin Cemeteries Committee,		Fingal County Council,
(cont'd)	Area (m2):	46.4	Glasnevin Cemetery,		County Hall,
	Description:	Agriculture	Finglas Road,		Main Street,
	County:	Dublin	Dublin 11		Swords,
	Address:	Lands adjacent to entrance to			Co. Dublin,
		Dardistown Cemetery, Swords Road,			K67 X8Y2
		Co. Dublin			
1043(3).2b	Area (Ha):	0.00139	DAA Public Limited Company,	None	Owner(s)
	Area (m2):	13.9	Three The Green,		
	Description:	Agriculture	Dublin Airport Central,		
	County:	Dublin	Dublin Airport,		
	Address:	Lands adjacent to entrance to	Swords,		
		Dardistown Cemetery, Swords Road,	Co. Dublin,		
		Co. Dublin	K67 X4X5		
			Dublin Cemeteries Committee,		Fingal County Council,
			Glasnevin Cemetery,		County Hall,
			Finglas Road,		Main Street,
			Dublin 11		Swords,
					Co. Dublin,
					K67 X8Y2
					*

## **Lands Being Temporarily Acquired**

Number on map	Quantity, Description, and situation of land		Owners or Reputed Owners	Lessees or Reputed Lessees	Occupiers
deposited at NTA					
1044(2).2i	Area (Ha): Area (m2): Description: County: Address:	0.00558 55.8 Community Dublin Land at Entrance to Dardistown Cemetery, Dardistown, Co. Dublin	Dublin Cemeteries Committee, Glasnevin Cemetery, Finglas Road, Dublin 11	None	Owner(s)
1045(2).2c	Area (Ha): Area (m2): Description: County: Address:	0.06759 675.9 Commercial Dublin Land in front of Collinstown Cross Industrial Estate, Swords Road, Dardistown, Co. Dublin	Castro Cross Limited, c/o Niall Kavanagh, Cambridge, 18 Pembroke Park, Ballsbridge, Dublin 4, D04Y5Y8  Mr. Brendan Coakley, Collinstown Cross Industrial Estate, Cloghran, Co. Dublin	None	Owner(s)  Fingal County Council, County Hall, Main Street, Swords, Co. Dublin, K67 X8Y2

# **Lands Being Temporarily Acquired**

Number on	Quantity,	Description, and situation of land	Owners or Reputed Owners	Lessees or Reputed Lessees	Occupiers
map					
deposited at					
NTA					
1045(2).2c	Area (Ha):	0.06759	Mr. Colm Menton,		
(cont'd)	Area (m2):	675.9	Cambridge,		
	Description:	Commercial	18 Herbert Park,		
	County:	Dublin	Ballsbridge,		
	Address:	Land in front of Collinstown Cross	Dublin 4		
		Industrial Estate, Swords Road,			
		Dardistown, Co. Dublin			
			Mr. Kevin Menton,		
			Collinstown Cross Industrial		
			Estate,		
			Cloghran,		
			Co. Dublin		
			Mr. Malachy Menton,		
			32 Offington awn,		
			Howth Demesne,		
			Dublin 13		

# **Lands Being Temporarily Acquired**

Number on		Description, and situation of land	Owners or Reputed Owners	Lessees or Reputed Lessees	Occupiers
map deposited at NTA					
1046(2).2d	Area (Ha): Area (m2): Description: County: Address:	0.00149 14.9 House Garden Dublin The Thatch Cottage, Swords Road, Cloghran, Swords, Co. Dublin, K67 R8H3	Mr. Stephen Gueret, The Thatch Cottage, Swords Road, Cloghran, Swords, Co. Dublin, K67 R8H3  Ms. Tara Brown, The Thatch Cottage, Swords Road, Cloghran, Swords, Co. Dublin, K67 R8H3	None	Owner(s)
1047(2).2c	Area (Ha): Area (m2): Description: County: Address:	0.00929 92.9 Commercial Dublin Entrance to JJ Gillian site and grass area, Swords Road, Cloghran, Swords, Co. Dublin	JJ Gillan & Co. Ltd., Collinstown Cross, Airport Road, Cloghran, Co. Dublin	Airport Motors Holdings Ltd., Fleet Craft, Swords Road, Cloghran, Swords, Co. Dublin, K67 C5F3	Owner(s)

# **Lands Being Temporarily Acquired**

Number on	Quantity,	Description, and situation of land	Owners or Reputed Owners	<b>Lessees or Reputed Lessees</b>	Occupiers
map deposited at NTA					
1047(2).2c (cont'd)	Area (Ha): Area (m2): Description: County: Address:	0.00929 92.9 Commercial Dublin Entrance to JJ Gillian site and grass area, Swords Road, Cloghran, Swords, Co. Dublin			JCDecaux Ireland Ltd., 6 Sandyford Park, Burton Hall Road, Leopardstown, Dublin 18, D18R2K3
1048(2).2c	Area (Ha): Area (m2): Description: County: Address:	0.01327 132.7 Commercial Dublin Paddy Shanahan Cars, Cloghran, Co. Dublin	JJ Gillan & Co. Ltd., Collinstown Cross, Airport Road, Cloghran, Co. Dublin	Owner(s)  Airport Motors Holdings Ltd., Fleet Craft, Swords Road, Cloghran, Swords, Co. Dublin, K67 C5F3	Lessee(s)  Paddy Shanahan Cars, Swords Road, Cloghran, Swords, Co. Dublin, K67C5F3

## **Lands Being Temporarily Acquired**

Number on		Description, and situation of land	Owners or Reputed Owners	Lessees or Reputed Lessees	Occupiers
map deposited at NTA		• /			•
1049(2).2c	Area (Ha): Area (m2): Description: County: Address:	0.00887 88.7 Commercial Dublin Land at entrance to Car Park, Swords Road, Cloghran, Swords, Co. Dublin	Fingal County Council, County Hall, Main Street, Swords, Co. Dublin, K67 X8Y2	None	DAA Public Limited Company, Three The Green, Dublin Airport Central, Dublin Airport, Swords, Co. Dublin, K67 X4X5
			Leycett Ltd., 12 Northbrook Road, Ranelagh, Dublin 6  Mr. Gerard Gannon, Gannon Properties,		Electricity Supply Board, ESB Head Office, 27 Fitzwilliam Street Lower, Dublin 2, D02KT92  JCDecaux Ireland Ltd., 6 Sandyford Park,
			Kinvara House, 52 Northumberland Road, Dublin 4, D04 A665		Burton Hall Road, Leopardstown, Dublin 18, D18R2K3

# **Lands Being Temporarily Acquired**

Number on		Description, and situation of land	Owners or Reputed Owners	Lessees or Reputed Lessees	Occupiers
map				_	
deposited at					
NTA					
1049(3).2c	Area (Ha):	0.00381	Fingal County Council,	None	DAA Public Limited
	Area (m2):	38.1	County Hall,		Company,
	Description:	Commercial	Main Street,		Three The Green,
	County:	Dublin	Swords,		Dublin Airport Central,
	Address:	Land at entrance to Car Park, Swords	Co. Dublin,		Dublin Airport,
		Road, Cloghran, Swords, Co. Dublin	K67 X8Y2		Swords,
					Co. Dublin,
					K67 X4X5
			Leycett Ltd.,		Electricity Supply Board,
			12 Northbrook Road,		ESB Head Office,
			Ranelagh,		27 Fitzwilliam Street Lower,
			Dublin 6		Dublin 2,
					D02KT92
			Mr. Gerard Gannon,		JCDecaux Ireland Ltd.,
			Gannon Properties,		6 Sandyford Park,
			Kinvara House,		Burton Hall Road,
			52 Northumberland Road,		Leopardstown,
			Dublin 4,		Dublin 18,
			D04 A665		D18R2K3

# **Lands Being Temporarily Acquired**

Number on		Description, and situation of land	Owners or Reputed Owners	Lessees or Reputed Lessees	Occupiers
map		• /	•	•	•
deposited at					
NTA					
1050(3).2d	Area (Ha): Area (m2):	0.00589 58.9	Dublin Cemeteries Committee, Glasnevin Cemetery,	None	Owner(s)
	Description: County: Address:	House Garden Dublin Land adjoining Dardistown House, Swords Road, Dardistown, Co. Dublin	Finglas Road, Dublin 11		
			Mr. George McCullough, Dardistown House, Collinstown Cross, Swords, Co. Dublin, K67 XD74  Ms. Bernadette Barker, Derryloam, Swords Road, Swords, Co. Dublin, K67 YD42		Electricity Supply Board, ESB Head Office, 27 Fitzwilliam Street Lower, Dublin 2, D02KT92

# **Lands Being Temporarily Acquired**

Number on map		Description, and situation of land	Owners or Reputed Owners	Lessees or Reputed Lessees	Occupiers
deposited at NTA					
1051(2).2d	Area (Ha): Area (m2): Description: County: Address:	0.00773 77.3 House Garden Dublin Land at Derryolam, Swords Road, Swords, Co. Dublin, K67 YD42	Mr. Declan Barker, Derryolam, Swords Road, Swords, Co. Dublin, K67YD42  Ms. Bernadette Barker, Derryloam, Swords Road, Swords, Co. Dublin, K67 YD42	None	Owner(s)
1052(7).2a	Area (Ha): Area (m2): Description: County: Address:	0.02610 261.0 Access Road Dublin Lands at Collinstown Cross, Swords Road, Cloghran, Co. Dublin	DAA Public Limited Company, Three The Green, Dublin Airport Central, Dublin Airport, Swords, Co. Dublin, K67 X4X5	None	Owner(s)

# **Lands Being Temporarily Acquired**

Number on	Quantity,	Description, and situation of land	Owners or Reputed Owners	<b>Lessees or Reputed Lessees</b>	Occupiers
map					
deposited at					
NTA					
1052(7).2a	Area (Ha):	0.02610	Fingal County Council,		Ervia,
(cont'd)	Area (m2):	261.0	County Hall,		Colvill House,
	Description:	Access Road	Main Street,		24-26 Talbot Street,
	County:	Dublin	Swords,		Dublin 1,
	Address:	Lands at Collinstown Cross, Swords	Co. Dublin,		D01NP86
		Road, Cloghran, Co. Dublin	K67 X8Y2		
1052(8).2c	Area (Ha):	0.07700	DAA Public Limited Company,	None	Owner(s)
	Area (m2):	770.0	Three The Green,		
	Description:	Commercial	Dublin Airport Central,		
	County:	Dublin	Dublin Airport,		
	Address:	Lands at Collinstown Cross, Swords	Swords,		
		Road, Cloghran, Co. Dublin	Co. Dublin,		
			K67 X4X5		
			Fingal County Council,		Ervia,
			County Hall,		Colvill House,
			Main Street,		24-26 Talbot Street,
			Swords,		Dublin 1,
			Co. Dublin,		D01NP86
			K67 X8Y2		

# **Lands Being Temporarily Acquired**

Number on		Description, and situation of land	Owners or Reputed Owners	Lessees or Reputed Lessees	Occupiers
map deposited at NTA					
1052(9).2i	Area (Ha): Area (m2): Description: County: Address:	0.01510 151.0 Community Dublin Lands at Collinstown Cross, Swords Road, Cloghran, Co. Dublin	DAA Public Limited Company, Three The Green, Dublin Airport Central, Dublin Airport, Swords, Co. Dublin, K67 X4X5  Fingal County Council, County Hall, Main Street, Swords, Co. Dublin, K67 X8Y2	None	Owner(s)  Ervia, Colvill House, 24-26 Talbot Street, Dublin 1, D01NP86
1053(2).2a	Area (Ha): Area (m2): Description: County: Address:	0.02452 245.2 Access Road Dublin Plot to east of R132 Dublin Rd., Cloghran, Co. Dublin	Fingal County Council, County Hall, Main Street, Swords, Co. Dublin, K67 X8Y2	The Coach Ltd., c/o Hugh Curran, College House, Rock Road, Blackrock, Co. Dublin, A94F9X9	Owner(s)

# **Lands Being Temporarily Acquired**

Number on map deposited at NTA		Description, and situation of land	Owners or Reputed Owners	Lessees or Reputed Lessees	Occupiers
1053(2).2a (cont'd)	Area (Ha): Area (m2): Description: County: Address:	0.02452 245.2 Access Road Dublin Plot to east of R132 Dublin Rd., Cloghran, Co. Dublin	Mr. Kenneth O'Carroll, 174 Glasnevin Avenue, Dublin 11, D11H2W2  Onwec Ltd.,		Lessee(s)  DAA Public Limited
			29 Earlsfort Terrace, Dublin 2, D02AY28		Company, Three The Green, Dublin Airport Central, Dublin Airport, Swords, Co. Dublin, K67 X4X5  McMonagle Stone, Swords Road, Cloghran, Swords, Dublin, K67FK80

# **Lands Being Temporarily Acquired**

Number on	Quantity,	Description, and situation of land	Owners or Reputed Owners	<b>Lessees or Reputed Lessees</b>	Occupiers
map deposited at NTA					
1053(2).2a (cont'd)	Area (Ha): Area (m2): Description: County: Address:	0.02452 245.2 Access Road Dublin Plot to east of R132 Dublin Rd., Cloghran, Co. Dublin			Ulster Bank Ireland DAC, Ulster Bank Head Office, Block B, Central Park, Leopardstown, Dublin 18, D18 N153
1053(3).2c	Area (Ha): Area (m2): Description: County: Address:	0.01271 127.1 Commercial Dublin Plot to east of R132 Dublin Rd., Cloghran, Co. Dublin	Fingal County Council, County Hall, Main Street, Swords, Co. Dublin, K67 X8Y2  Mr. Kenneth O'Carroll, 174 Glasnevin Avenue, Dublin 11, D11H2W2	The Coach Ltd., c/o Hugh Curran, College House, Rock Road, Blackrock, Co. Dublin, A94F9X9	Owner(s)  Lessee(s)

# **Lands Being Temporarily Acquired**

Number on	Quantity,	Description, and situation of land	Owners or Reputed Owners	Lessees or Reputed Lessees	Occupiers
map		- '	_	_	_
deposited at NTA					
	A (III.)	0.01271	0		DAAD 11: Linda 1
1053(3).2c	Area (Ha):	0.01271	Onwec Ltd.,		DAA Public Limited
(cont'd)	Area (m2):	127.1	29 Earlsfort Terrace,		Company,
	Description:	Commercial	Dublin 2,		Three The Green,
	County:	Dublin	D02AY28		Dublin Airport Central,
	Address:	Plot to east of R132 Dublin Rd.,			Dublin Airport,
		Cloghran, Co. Dublin			Swords,
					Co. Dublin,
					K67 X4X5
					McMonagle Stone,
					Swords Road,
					Cloghran,
					Swords,
					Dublin,
					K67FK80
					Ulster Bank Ireland DAC, Ulster Bank Head Office, Block B, Central Park, Leopardstown, Dublin 18, D18 N153

# **Lands Being Temporarily Acquired**

Number on map	Quantity,	Description, and situation of land	Owners or Reputed Owners	Lessees or Reputed Lessees	Occupiers
deposited at NTA					
1054(1).2c	Area (Ha): Area (m2): Description: County: Address:	0.07800 780.0 Commercial Dublin Dublin Airport lands, Cloghran, Co. Dublin	DAA Public Limited Company, Three The Green, Dublin Airport Central, Dublin Airport, Swords, Co. Dublin, K67 X4X5	None	Owner(s)  Fingal County Council, County Hall, Main Street, Swords, Co. Dublin, K67 X8Y2
1056(3).2c	Area (Ha): Area (m2): Description: County: Address:	0.01129 112.9 Commercial Dublin Yard at Altrad Generation Hire & Sale, Swords Road, Co. Dublin	Hertz, Head Office, Wexford Town, Co. Wexford	None	Altrad Generation Hire & Sales Solutions Ireland Ltd, Killeen Road Depot, Killeen Road, Dublin 12, D12 AC04

# **Lands Being Temporarily Acquired**

Number on	Quantity,	Description, and situation of land	Owners or Reputed Owners	<b>Lessees or Reputed Lessees</b>	Occupiers
map deposited at NTA					
1056(3).2c (cont'd)	Area (Ha): Area (m2): Description: County: Address:	0.01129 112.9 Commercial Dublin Yard at Altrad Generation Hire & Sale, Swords Road, Co. Dublin	Menapia Car Hire Unlimited Company, Ferrybank, Co. Wexford		Fingal County Council, County Hall, Main Street, Swords, Co. Dublin, K67 X8Y2
1057(2).2c	Area (Ha): Area (m2): Description: County: Address:	0.01964 196.4 Commercial Dublin North Ring Business Park, Swords Road, Dublin 9	Onyx Ireland 2022 Propco 1 Ltd., 1-2 Victoria Buildings, Haddington Road, Dublin 4	DSV Solutions Ltd., Rowan Tree Road, Naas Enterprise Park, Naas, Co. Kildare	Owner(s)
					Lessee(s)

## **Lands Being Temporarily Acquired**

Number on		Description, and situation of land	Owners or Reputed Owners	Lessees or Reputed Lessees	Occupiers
map deposited at NTA					_
1059(2).2c	Area (Ha): Area (m2): Description: County: Address:	0.00046 4.6 Commercial Dublin East side of R132 Swords Road, outside Altrad (Santry Hire & Sales), Co. Dublin	Glen Dimplex Europe Holdings Ltd., Airport Road, Cloghran, Co. Dublin, K67VE08  Menapia Car Hire Unlimited Company, Ferrybank, Co. Wexford	Glen Dimplex Ireland Unlimited Company, Airport Road, Cloghran, Co. Dublin, K67DT89	Fingal County Council, County Hall, Main Street, Swords, Co. Dublin, K67 X8Y2
1059(3).2c	Area (Ha): Area (m2): Description: County: Address:	0.00058 5.8 Commercial Dublin East side of R132 Swords Road, outside Altrad (Santry Hire & Sales), Co. Dublin	Glen Dimplex Europe Holdings Ltd., Airport Road, Cloghran, Co. Dublin, K67VE08	Glen Dimplex Ireland Unlimited Company, Airport Road, Cloghran, Co. Dublin, K67DT89	Fingal County Council, County Hall, Main Street, Swords, Co. Dublin, K67 X8Y2

# **Lands Being Temporarily Acquired**

Quantity,	Description, and situation of land	Owners or Reputed Owners	<b>Lessees or Reputed Lessees</b>	Occupiers
Area (Ha):	0.00058	Menapia Car Hire Unlimited		
•		-		
County:	Dublin	Co. Wexford		
Address:	East side of R132 Swords Road,			
	outside Altrad (Santry Hire & Sales),			
	Co. Dublin			
Area (Ha):	0.00188	A.A.I.P. Management Company	None	Owner(s)
Area (m2):	18.8	Ltd,		
Description:	Commercial	c/o Mercury Consulting,		
County:	Dublin	3rd Floor Riverfront,		
Address:	Lands at entrance to Harris Park,	Howleys Quay,		
	Swords Road, Dublin 9	Limerick		
		Fingal County Council,		Grennan Property Ltd.,
		County Hall,		252A Seapark,
		Main Street,		Malahide,
		Swords,		Co. Dublin,
		Co. Dublin,		K36EE78
		K67 X8Y2		
	Area (Ha): Area (m2): Description: County: Address:  Area (Ha): Area (m2): Description: County:	Area (Ha): O.00058  Area (m2): Description: County: Address: Commercial Dublin East side of R132 Swords Road, outside Altrad (Santry Hire & Sales), Co. Dublin  Area (Ha): O.00188 Area (m2): Description: County: Dublin County: Address: Lands at entrance to Harris Park,	Area (Ha): Area (m2): Description: County: Address:  Dublin  East side of R132 Swords Road, outside Altrad (Santry Hire & Sales), Co. Dublin  Area (m2): Description: Commercial  East side of R132 Swords Road, outside Altrad (Santry Hire & Sales), Co. Dublin  Area (m2): Description: Commercial Dublin  Area (m2): Description: County: Address:  Lands at entrance to Harris Park, Swords Road, Dublin 9  A.A.I.P. Management Company Ltd, C/o Mercury Consulting, 3rd Floor Riverfront, Howleys Quay, Limerick  Fingal County Council, County Hall, Main Street, Swords, Co. Dublin,	Area (Ha): Area (m2): Description: County: Address:  Area (Ha): Description: County: Address:  Area (Ha): Area (Ha): Area (Ha): Description: Co. Dublin  Area (Ha): Area (Ha): Area (m2): Description: Co. Dublin  Area (Ha): Area (m2): Description: County: Address:  Area (m2): Description: County: Address:  Commercial Dublin  Commercial Dublin  Commercial Dublin  Area (Ha): Commercial Dublin  County: Address:  A.A.I.P. Management Company Ltd, c/o Mercury Consulting, 3rd Floor Riverfront, Howleys Quay, Limerick  Fingal County Council, County Hall, Main Street, Swords, Co. Dublin,

# **Lands Being Temporarily Acquired**

Number on	Quantity,	Description, and situation of land	Owners or Reputed Owners	Lessees or Reputed Lessees	Occupiers
map deposited at NTA					
N1A 1060(2).2c (cont'd)	Area (Ha): Area (m2): Description: County: Address:	0.00188 18.8 Commercial Dublin Lands at entrance to Harris Park, Swords Road, Dublin 9	Isuzu Ireland Unlimited Company, C/O Harris Real Estate Holdings Group, Naas Road, Dublin 12, D12 V065		Irish Car Rentals Limited, 32 Northwood Court, Northwood Business Park, Santry, Dublin 9  Mr. Gary Curtin, c/o Grennan Property Ltd., 252A Seapark, Malahide, Co. Dublin, K36EE78
					Mr. Owen Ryan, 2 Kyleglass, North Circular Road, Limerick

# **Lands Being Temporarily Acquired**

Number on	Quantity,	Description, and situation of land	Owners or Reputed Owners	Lessees or Reputed Lessees	Occupiers
map					
deposited at NTA					
1060(2).2c (cont'd)	Area (Ha): Area (m2): Description: County: Address:	0.00188 18.8 Commercial Dublin Lands at entrance to Harris Park, Swords Road, Dublin 9			Mr. Pat O'Brien, Vera O'Brien, 10 Oakdale Court, Ennis Road, Limerick
1061(2).2c	Area (Ha): Area (m2): Description: County: Address:	0.00089 8.9 Commercial Dublin Entrance to Kart City, Swords Road, Dublin 9	Fingal County Council, County Hall, Main Street, Swords, Co. Dublin, K67 X8Y2  Sainfoin Property Company Limited, Leixlip Centre, Leixlip, Co. Kildare	None	CE Industrial Estates Limited (Dissolved Company), c/o Minister for Public Expenditure and Reform, c/o Nelius Lynch/Philip Byrne, Office of Public Works, Jonathan Swift Street, Trim, Co. Meath C15 NX36

# **Lands Being Temporarily Acquired**

Number on	Quantity,	Description, and situation of land	Owners or Reputed Owners	Lessees or Reputed Lessees	Occupiers
map deposited at NTA					
1061(2).2c (cont'd)	Area (Ha): Area (m2): Description: County: Address:	0.00089 8.9 Commercial Dublin Entrance to Kart City, Swords Road, Dublin 9			Fingal County Council, County Hall, Main Street, Swords, Co. Dublin, K67 X8Y2  Mr. Dermot Murphy, 4 Fox Court, Balbriggan, Skerries, Co. Dublin
					Mr. Hugo Ignatius Byrne, Swords Road, Santry, Dublin 9

# **Lands Being Temporarily Acquired**

Number on map	Quantity,	Description, and situation of land	Owners or Reputed Owners	Lessees or Reputed Lessees	Occupiers
deposited at NTA					
1061(2).2c (cont'd)	Area (Ha): Area (m2): Description: County: Address:	0.00089 8.9 Commercial Dublin Entrance to Kart City, Swords Road, Dublin 9			Mr. Michael P O'Flaherty, Swords Road, Santry, Dublin 9
					Mr. Patrick Murphy, The Bungalow, Baskin, Cloghran, Co. Dublin  Ms. Margaret Murphy, The Bungalow, Baskin, Cloghran, Co. Dublin

# **Lands Being Temporarily Acquired**

Number on map deposited at NTA	Quantity,	Description, and situation of land	Owners or Reputed Owners	Lessees or Reputed Lessees	Occupiers
1062(2).2c	Area (Ha): Area (m2): Description: County: Address:	0.00216 21.6 Commercial Dublin Entrance to Advance Business Park, Swords Road, Dublin 9	Fingal County Council, County Hall, Main Street, Swords, Co. Dublin, K67 X8Y2	None	Owner(s)  Advanced Roofing & Cladding Limited, The Old Airport Road, Cloghran, Swords, Co. Dublin
1063(4).2a	Area (Ha): Area (m2): Description: County: Address:	0.01018 101.8 Access Road Dublin Entrance to North Ring Business Park, Swords Road, Santry, Dublin	Fingal County Council, County Hall, Main Street, Swords, Co. Dublin, K67 X8Y2	None	Owner(s)

## **Lands Being Temporarily Acquired**

Number on		Description, and situation of land	Owners or Reputed Owners	Lessees or Reputed Lessees	Occupiers
map deposited at NTA					
1063(4).2a (cont'd)	Area (Ha): Area (m2): Description: County: Address:	0.01018 101.8 Access Road Dublin Entrance to North Ring Business Park, Swords Road, Santry, Dublin	Onyx Ireland 2022 Propco 1 Ltd., 1-2 Victoria Buildings, Haddington Road, Dublin 4		Eircom Limited, Eir Network Management Centre, 2022 Bianconi Avenue, Citywest Business Campus, Dublin 24, D24HX03  Electricity Supply Board, ESB Head Office, 27 Fitzwilliam Street Lower, Dublin 2, D02KT92
1063(5).2c	Area (Ha): Area (m2): Description: County: Address:	0.00572 57.2 Commercial Dublin Entrance to North Ring Business Park, Swords Road, Santry, Dublin	Fingal County Council, County Hall, Main Street, Swords, Co. Dublin, K67 X8Y2	None	Owner(s)

## **Lands Being Temporarily Acquired**

Number on		Description, and situation of land	Owners or Reputed Owners	Lessees or Reputed Lessees	Occupiers
map deposited at NTA		• /	•	•	
1063(5).2c (cont'd)	Area (Ha): Area (m2): Description: County: Address:	0.00572 57.2 Commercial Dublin Entrance to North Ring Business Park, Swords Road, Santry, Dublin	Onyx Ireland 2022 Propco 1 Ltd., 1-2 Victoria Buildings, Haddington Road, Dublin 4		Eircom Limited, Eir Network Management Centre, 2022 Bianconi Avenue, Citywest Business Campus, Dublin 24, D24HX03  Electricity Supply Board, ESB Head Office, 27 Fitzwilliam Street Lower, Dublin 2, D02KT92
1063(6).2i	Area (Ha): Area (m2): Description: County: Address:	0.00433 43.3 Community Dublin Entrance to North Ring Business Park, Swords Road, Santry, Dublin	Fingal County Council, County Hall, Main Street, Swords, Co. Dublin, K67 X8Y2	None	Owner(s)

## **Lands Being Temporarily Acquired**

Number on		Description, and situation of land	Owners or Reputed Owners	Lessees or Reputed Lessees	Occupiers
map	•	• ,	•	•	•
deposited at					
NTA					
1063(6).2i	Area (Ha):	0.00433	Onyx Ireland 2022 Propco 1		Eircom Limited,
(cont'd)	Area (m2):	43.3	Ltd.,		Eir Network Management
	Description:	Community	1-2 Victoria Buildings,		Centre,
	County:	Dublin	Haddington Road,		2022 Bianconi Avenue,
	Address:	Entrance to North Ring Business	Dublin 4		Citywest Business Campus,
		Park, Swords Road, Santry, Dublin			Dublin 24,
					D24HX03
					Electricity Supply Board,
					ESB Head Office,
					27 Fitzwilliam Street Lower,
					Dublin 2,
					D02KT92
1064(2).2c	Area (Ha):	0.02018	Fingal County Council,	None	Owner(s)
	Area (m2):	201.8	County Hall,		
	Description:	Commercial	Main Street,		
	County:	Dublin	Swords,		
	Address:	Outside Nesta, Swords Road, Santry,	Co. Dublin,		
		Dublin	K67 X8Y2		

## **Lands Being Temporarily Acquired**

Number on	Quantity,	Description, and situation of land	Owners or Reputed Owners	<b>Lessees or Reputed Lessees</b>	Occupiers
map deposited at NTA					
1064(2).2c (cont'd)	Area (Ha): Area (m2): Description: County: Address:	0.02018 201.8 Commercial Dublin Outside Nesta, Swords Road, Santry, Dublin	Nesta Limited, c/o Laura Crowe, 53 Park West Road, Dublin 12, D12F8RK		
1065(2).2c	Area (Ha): Area (m2): Description: County: Address:	0.00038 3.8 Commercial Dublin Unused ground at North Ring Business Park, Swords Road, Santry, Dublin 9	Flynn Brothers Rent a Car Ballygar Limited, Athlone Road, Roscommon Town, Co. Roscommon	None	Owner(s)
			Onyx Ireland 2022 Propco 1 Ltd., 1-2 Victoria Buildings, Haddington Road, Dublin 4		

# **Lands Being Temporarily Acquired**

Number on	Quantity,	Description, and situation of land	Owners or Reputed Owners	Lessees or Reputed Lessees	Occupiers
map deposited at NTA					
1066(2).2c	Area (Ha): Area (m2): Description: County: Address:	0.05228 522.8 Commercial Dublin Industrial yard on west side of R132 Swords Road, Riverview Business Park, Co. Dublin	Fingal County Council, County Hall, Main Street, Swords, Co. Dublin, K67 X8Y2  Flynn Brothers Rent a Car Ballygar Limited, Athlone Road, Roscommon Town, Co. Roscommon	None	Owner(s)
1067(2).2c	Area (Ha): Area (m2): Description: County: Address:	0.01830 183.0 Commercial Dublin Land on east side of R132 Swords Road, Airways Industrial Estate, Santry, Dublin 9	Jasmine Hotel Unlimited Company, Ballyguiltenane, Glin, Limerick	Minister for Justice and Equality, Department of Justice and Equality, 51 St. Stephens Green, Dublin 2, D02 HK52	Owner(s)

# **Lands Being Temporarily Acquired**

	Quantity, 1	Description, and situation of land	Owners or Reputed Owners	Lessees or Reputed Lessees	Occupiers
map					
deposited at					
NTA					
1067(2).2c A	Area (Ha):	0.01830	Rohan Holdings Limited,		Irish Prison Service,
(cont'd) A	Area (m2):	183.0	c/o Jack Morrison,		c/o Mark McGoldrick Head of
	Description:	Commercial	5th Floor,		Estates,
	County:	Dublin	Beaux Lane House,		Irish Prisons Service Building
A	Address:	Land on east side of R132 Swords	Mercer Street Lower,		Services Division,
		Road, Airways Industrial Estate,	Dublin 2		Unit 2,
		Santry, Dublin 9			Constellation Road,
					Dublin D17HW53
1068(2).2c A	Area (Ha):	0.01308	Salesa Trading Ltd (Dissolved	None	Owner(s)
A	Area (m2):	130.8	Company),		
	Description:	Commercial	c/o The Minister for Public		
C	County:	Dublin	Expenditure and Reform/Nelius		
A	Address:	Woodford Business Park, Turnapin	Lynch/Philip Byrne,		
		Lane, Santry, Co. Dublin	Office of Public Works,		
			Jonathan Swift Street,		
			Trim Co. Meath C15NX36		
			Salesa Trading Ltd.,		
			17 Wexford Street,		
			Dublin 2		

# **Lands Being Temporarily Acquired**

Number on	Quantity,	Description, and situation of land	Owners or Reputed Owners	Lessees or Reputed Lessees	Occupiers
map deposited at NTA					
1068(2).2c (cont'd)	Area (Ha): Area (m2): Description: County: Address:	0.01308 130.8 Commercial Dublin Woodford Business Park, Turnapin Lane, Santry, Co. Dublin	Woodford Ventures Ltd, 8 Grosvenor Terrace, Monkstown, Blackrock, Dublin, A94 CW16		
1069(2).2c	Area (Ha): Area (m2): Description: County: Address:	0.00573 57.3 Commercial Dublin Grass verge adjacent to Woodford Business Park, Swords Road, Dublin 9	Salesa Trading Ltd (Dissolved Company), c/o The Minister for Public Expenditure and Reform/Nelius Lynch/Philip Byrne, Office of Public Works, Jonathan Swift Street, Trim Co. Meath C15NX36	None	Fingal County Council, County Hall, Main Street, Swords, Co. Dublin, K67 X8Y2
1069(3).2c	Area (Ha): Area (m2): Description: County: Address:	0.00155 15.5 Commercial Dublin Grass verge adjacent to Woodford Business Park, Swords Road, Dublin 9	Salesa Trading Ltd (Dissolved Company), c/o The Minister for Public Expenditure and Reform/Nelius Lynch/Philip Byrne, Office of Public Works, Jonathan Swift Street, Trim Co. Meath C15NX36	None	Fingal County Council, County Hall, Main Street, Swords, Co. Dublin, K67 X8Y2

# **Lands Being Temporarily Acquired**

Number on	Quantity,	Description, and situation of land	Owners or Reputed Owners	Lessees or Reputed Lessees	Occupiers
map deposited at NTA					
1070(3).2a	Area (Ha): Area (m2): Description: County: Address:	0.02613 261.3 Access Road Dublin Entrance at Fury Road, Santry, Dublin 9	Cajap Properties Ltd., Brighton House, 115-119 Lower Rathmines Road, Dublin 6, D06 C5X5  Flynn Brothers Rent a Car Ballygar Limited, Athlone Road, Roscommon Town, Co. Roscommon  Public Service Telecom Sports Club Ltd., Furry Park, Old Airport Road, Cloghran, Co. Dublin	None	Fingal County Council, County Hall, Main Street, Swords, Co. Dublin, K67 X8Y2  Public Service Telecom Sports Club Ltd., Furry Park, Old Airport Road, Cloghran, Co. Dublin
			Furry Park, Old Airport Road,		Furry Park, Old Airport Road,

# **Lands Being Temporarily Acquired**

Number on	Quantity,	Description, and situation of land	Owners or Reputed Owners	Lessees or Reputed Lessees	Occupiers
map deposited at NTA					
1070(3).2a (cont'd)	Area (Ha): Area (m2): Description: County: Address:	0.02613 261.3 Access Road Dublin Entrance at Fury Road, Santry, Dublin 9			Texaco Ireland Limited (Dissolved Company), c/o The Minister for Public Expenditure and Reform, c/o Nelius Lynch/Philip Byrne, Office of Public Works, Jonathan Swift Street, Trim, Co. Meath C15 NX36  Valleymount Properties Limited, 2 Bath Place, Blackrock, Co. Dublin, A94NW88
1070(4).2c	Area (Ha): Area (m2): Description: County: Address:	0.00108 10.8 Commercial Dublin Entrance at Fury Road, Santry, Dublin 9	Cajap Properties Ltd., Brighton House, 115-119 Lower Rathmines Road, Dublin 6, D06 C5X5	None	Owner(s)

## **Lands Being Temporarily Acquired**

Number on map deposited at NTA	Quantity,	Description, and situation of land	Owners or Reputed Owners	Lessees or Reputed Lessees	Occupiers
1070(4).2c (cont'd)	Area (Ha): Area (m2): Description: County: Address:	0.00108 10.8 Commercial Dublin Entrance at Fury Road, Santry, Dublin 9	Flynn Brothers Rent a Car Ballygar Limited, Athlone Road, Roscommon Town, Co. Roscommon  Public Service Telecom Sports Club Ltd., Furry Park, Old Airport Road, Cloghran, Co. Dublin		Fingal County Council, County Hall, Main Street, Swords, Co. Dublin, K67 X8Y2  Public Service Telecom Sports Club Ltd., Furry Park, Old Airport Road, Cloghran, Co. Dublin  Texaco Ireland Limited (Dissolved Company), c/o The Minister for Public Expenditure and Reform, c/o Nelius Lynch/Philip Byrne, Office of Public Works, Jonathan Swift Street, Trim,

# **Lands Being Temporarily Acquired**

Number on map deposited at NTA		Description, and situation of land	Owners or Reputed Owners	Lessees or Reputed Lessees	Occupiers
1070(4).2c (cont'd)	Area (Ha): Area (m2): Description: County: Address:	0.00108 10.8 Commercial Dublin Entrance at Fury Road, Santry, Dublin 9			Valleymount Properties Limited, 2 Bath Place, Blackrock, Co. Dublin, A94NW88
1071(2).2c	Area (Ha): Area (m2): Description: County: Address:	0.00733 73.3 Commercial Dublin Grass verge, Airport Business Park, Santry, Dublin 9	Cajap Properties Ltd., Brighton House, 115-119 Lower Rathmines Road, Dublin 6, D06 C5X5	None	Public Service Telecom Sports Club Ltd., Furry Park, Old Airport Road, Cloghran, Co. Dublin  Texaco Ireland Limited (Dissolved Company), c/o The Minister for Public Expenditure and Reform, c/o Nelius Lynch/Philip Byrne, Office of Public Works, Jonathan Swift Street, Trim, Co. Meath C15 NX36

# **Lands Being Temporarily Acquired**

Number on	Quantity,	Description, and situation of land	Owners or Reputed Owners	Lessees or Reputed Lessees	Occupiers
map deposited at NTA					
1071(2).2c (cont'd)	Area (Ha): Area (m2): Description: County: Address:	0.00733 73.3 Commercial Dublin Grass verge, Airport Business Park, Santry, Dublin 9			Valleymount Properties Limited, 2 Bath Place, Blackrock, Co. Dublin, A94NW88
1072(2).2c	Area (Ha): Area (m2): Description: County: Address:	0.01191 119.1 Commercial Dublin Land adjoining Unit 3A on East Side of R132 Swords Road, Airways Industrial Estate, Santry, Dublin 9.	Jasmine Hotel Unlimited Company, Ballyguiltenane, Glin, Limerick  Rohan Holdings Limited, c/o Jack Morrison, 5th Floor,	Fedex Express Ireland Limited, Unit 3, Constellation Road, Airways Industrial Estate, Dublin, D17Y886	Lessee(s)
			Beaux Lane House, Mercer Street Lower, Dublin 2		

# **Lands Being Temporarily Acquired**

Number on	Quantity,	Description, and situation of land	Owners or Reputed Owners	Lessees or Reputed Lessees	Occupiers
map deposited at NTA					
1073(2).2c	Area (Ha): Area (m2): Description: County: Address:	0.00887 88.7 Commercial Dublin Land adjoining unit 3B on East Side of R132 Swords Road, Airways Industrial Estate, Santry, Dublin 9	Jasmine Hotel Unlimited Company, Ballyguiltenane, Glin, Limerick	None	Owner(s)
			Rohan Holdings Limited, c/o Jack Morrison, 5th Floor, Beaux Lane House, Mercer Street Lower, Dublin 2		Fedex Express Ireland Limited, Unit 3, Constellation Road, Airways Industrial Estate, Dublin, D17Y886
1074(2).2c	Area (Ha): Area (m2): Description: County: Address:	0.00551 55.1 Commercial Dublin Entrance to Furry Park Industrial Estate, Swords Road, Dublin 9	CE Industrial Estates Limited (Dissolved Company), c/o Minister for Public Expenditure and Reform, c/o Nelius Lynch/Philip Byrne, Office of Public Works, Jonathan Swift Street, Trim, Co. Meath C15 NX36	None	Airspace Investments Ltd., 5th Floor, Beaux Lane House, Mercer Street Lower, Dublin 2

## **Lands Being Temporarily Acquired**

Number on	Quantity,	Description, and situation of land	Owners or Reputed Owners	<b>Lessees or Reputed Lessees</b>	Occupiers
map deposited at NTA					
1074(2).2c (cont'd)	Area (Ha): Area (m2): Description: County: Address:	0.00551 55.1 Commercial Dublin Entrance to Furry Park Industrial Estate, Swords Road, Dublin 9			Arthur Cox & Co. Solicitors, 10 Earlsfort Terrace, Dublin 2  Mr. Michael Kelly, 23 Glenshauroon, Eglington Road, Donnybrook, Dublin 4  Rohan Holdings Limited, c/o Jack Morrison, 5th Floor, Beaux Lane House, Mercer Street Lower, Dublin 2

## **Lands Being Temporarily Acquired**

Number on		Description, and situation of land	Owners or Reputed Owners	Lessees or Reputed Lessees	Occupiers Occupiers
map	Quantities,	2 45 01 1 <b>p</b> 110 11, una 51 una 61 un	o where or mere o where	Lesses of Inspects Lesses	o compress
deposited at					
NTA					
1075(3).2c	Area (Ha): Area (m2): Description: County: Address:	0.06470 647.0 Commercial Dublin Airport Business Campus, Swords Road, Dublin 9	Mr. Michael Kelly, 23 Glenshauroon, Eglington Road, Donnybrook, Dublin 4	None	Electricity Supply Board, ESB Head Office, 27 Fitzwilliam Street Lower, Dublin 2, D02KT92  The Rehab Group, Unit 10D, Beckett Way, Parkwest Business Park, Dublin 12, D12 K276
1076(2).2c	Area (Ha): Area (m2): Description: County: Address:	0.00148 14.8 Commercial Dublin Portion of yard area outside Little Venice, Swords Road. Dublin 9	Mr. Michael Kelly, 23 Glenshauroon, Eglinton Road, Donnybrook, Dublin 4	None	Owner(s)

# **Lands Being Temporarily Acquired**

Number on	Quantity,	Description, and situation of land	Owners or Reputed Owners	Lessees or Reputed Lessees	Occupiers
map deposited at					
NTA					
1076(2).2c	Area (Ha):	0.00148			Derondo Limited,
(cont'd)	Area (m2):	14.8			The Old Forge,
	Description:	Commercial			Airport Road,
	County:	Dublin			Santry,
	Address:	Portion of yard area outside Little			Dublin 9,
		Venice, Swords Road. Dublin 9			Dublin
					Mr. Medu Nawara,
					55 Beaverbrook,
					Donabate,
					Co. Dublin,
					K36C621
					Ms. Tracy Irwin,
					55 Beaverbrook,
					Donabate,
					Co. Dublin,
					K36C621

# **Lands Being Temporarily Acquired**

Number on		Description, and situation of land	Owners or Reputed Owners	Lessees or Reputed Lessees	Occupiers
map deposited at NTA					
1076(2).2c (cont'd)	Area (Ha): Area (m2): Description: County: Address:	0.00148 14.8 Commercial Dublin Portion of yard area outside Little Venice, Swords Road. Dublin 9			Omneya Limited, Little Venice, Swords Road, Dublin 9, D09PP63
1077(2).2a	Area (Ha): Area (m2): Description: County: Address:	0.01707 170.7 Access Road Dublin Entrance to Furry Park Industrial Estate, Santry, Dublin 9	Airspace Investments Ltd., 5th Floor, Beaux Lane House, Mercer Street Lower, Dublin 2  CE Industrial Estates Limited (Dissolved Company), c/o Minister for Public Expenditure and Reform, c/o Nelius Lynch/Philip Byrne,	None	Furry Park Management Company CLG, C/O Wyse Estate Agents, Unit 1, Aspen Court, Bray Road, Dublin 18, D18X6P9
			Office of Public Works, Jonathan Swift Street, Trim, Co. Meath C15 NX36		

## **Lands Being Temporarily Acquired**

Number on	Quantity,	Description, and situation of land	Owners or Reputed Owners	Lessees or Reputed Lessees	Occupiers
map deposited at NTA					
1078(2).2i	Area (Ha): Area (m2): Description: County: Address:	0.00307 30.7 Community Dublin Fingal County Council land East of Swords Road, Santry, Dublin 9	Fingal County Council, County Hall, Main Street, Swords, Co. Dublin, K67 X8Y2  Irish Water, Colvill House, 24-26 Talbot Street, Dublin 1, D01 NP86	None	Owner(s)
1078(3).2i	Area (Ha): Area (m2): Description: County: Address:	0.02646 264.6 Community Dublin Fingal County Council land East of Swords Road, Santry, Dublin 9	Fingal County Council, County Hall, Main Street, Swords, Co. Dublin, K67 X8Y2	None	Owner(s)

# **Lands Being Temporarily Acquired**

Number on	Quantity,	Description, and situation of land	Owners or Reputed Owners	Lessees or Reputed Lessees	Occupiers
map deposited at NTA					
1078(3).2i	Area (Ha):	0.02646	Irish Water,		
(cont'd)	Area (m2):	264.6	Colvill House,		
	Description:	Community	24-26 Talbot Street,		
	County:	Dublin	Dublin 1,		
	Address:	Fingal County Council land East of	D01 NP86		
		Swords Road, Santry, Dublin 9			
1081(2).2f	Area (Ha):	0.04407	Fingal County Council,	None	Owner(s)
	Area (m2):	440.7	County Hall,		
	Description:	Recreational	Main Street,		
	County:	Dublin	Swords,		
	Address:	Grass verge along Swords Road,	Co. Dublin,		
		Santry, Dublin 9	K67 X8Y2		
			Morella Limited (Dissolved		Gas Networks Ireland,
			Company),		Gas Works Road,
			c/o Minister for Public		Cork,
			Expenditure and Reform/Nelius		Co. Cork,
			Lynch/Philip Byrne,		T12RX96
			Office of Public Works,		
			Jonathan Swift Street,		
			Trim Co. Meath C15NX36		

# **Lands Being Temporarily Acquired**

Number on	Quantity,	Description, and situation of land	Owners or Reputed Owners	Lessees or Reputed Lessees	Occupiers
map deposited at NTA					
1082(2).2i	Area (Ha): Area (m2): Description: County: Address:	0.06547 654.7 Community Dublin Grass area along Swords Road, Santry, Dublin 9	Fingal County Council, County Hall, Main Street, Swords, Co. Dublin, K67 X8Y2  The Estate of Ann Redhouse (Deceased), c/o Howard Redhouse, Becker Campion Solicitors, Unit 10, 34 Ushers Quay, Dublin 8, D08 XC9D	None	John S. Faughnan, Fleetwood, Swords Road, Santry, Dublin 9, D09H5P6
					Mr. Alan Dempsey, Lisieux, Swords Road, Dublin 9, D09W9Y3

## **Lands Being Temporarily Acquired**

Number on	Quantity,	Description, and situation of land	Owners or Reputed Owners	Lessees or Reputed Lessees	Occupiers
map deposited at NTA					
1082(2).2i	Area (Ha):	0.06547			Mr. Don Reilly,
(cont'd)	Area (m2):	654.7			Dunany,
	Description:	Community			Swords Road,
	County:	Dublin			Santry,
	Address:	Grass area along Swords Road,			Dublin 9,
		Santry, Dublin 9			D09A5N4
					Mr. Eamon Tucker,
					Anmire,
					Swords Road,
					Santry,
					Dublin 9,
					D09X2W5
					Mr. Francis Cassidy,
					San Jose,
					Swords Road,
					Dublin 9,
					D09 F6W7

# **Lands Being Temporarily Acquired**

Number on	Quantity,	Description, and situation of land	Owners or Reputed Owners	Lessees or Reputed Lessees	Occupiers
map deposited at NTA					
1082(2).2i	Area (Ha):	0.06547			Mr. Francis William Kenny,
(cont'd)	Area (m2):	654.7			Breffni,
	Description:	Community			Swords Road,
	County:	Dublin			Dublin 9,
	Address:	Grass area along Swords Road,			D09A2A0
		Santry, Dublin 9			
					Mr. Gerard Collins,
					Saint Albans,
					Swords Road,
					Santry,
					Dublin 9,
					D09Y2F8
					Mr. Gerard Peter Tancred,
					Charleville,
					Swords Road,
					Santry,
					Dublin 9,
					D09W8H2

## **Lands Being Temporarily Acquired**

Number on	Quantity,	Description, and situation of land	Owners or Reputed Owners	Lessees or Reputed Lessees	Occupiers
map deposited at NTA					
1082(2).2i	Area (Ha):	0.06547			Mr. Jason Kernan,
(cont'd)	Area (m2):	654.7			Saint Anthonys,
	Description:	Community			Swords Road,
	County:	Dublin			Santry,
	Address:	Grass area along Swords Road,			Dublin 9,
		Santry, Dublin 9			D09H3F1
					Mr. Noel Skinner,
					Homeligh,
					Swords Road,
					Dublin 9,
					D09Y9P9
					Mr. Patrick J. Butler,
					Rhossili,
					Swords Road,
					Santry,
					Dublin 9,
					D09P8Y2

# **Lands Being Temporarily Acquired**

Number on	Quantity,	Description, and situation of land	Owners or Reputed Owners	Lessees or Reputed Lessees	Occupiers
map deposited at NTA					
1082(2).2i (cont'd)	Area (Ha): Area (m2): Description: County: Address:	0.06547 654.7 Community Dublin Grass area along Swords Road, Santry, Dublin 9			Mrs. Elizabeth Tancred, Charleville, Swords Road, Santry, Dublin 9, D09W8H2  Ms. Brenadette Skinner, Homeligh, Swords Road, Dublin 9, D09Y9P9  Ms. Elizabeth Carey, Dunany, Swords Road, Santry, Dublin 9, D09A5N4

# **Lands Being Temporarily Acquired**

Number on	Quantity,	Description, and situation of land	Owners or Reputed Owners	<b>Lessees or Reputed Lessees</b>	Occupiers
map deposited at NTA					
1082(2).2i (cont'd)	Area (Ha): Area (m2): Description: County: Address:	0.06547 654.7 Community Dublin Grass area along Swords Road, Santry, Dublin 9			Ms. Helen Monica Kenny, Breffni, Swords Road, Dublin 9, D09A2A0  Ms. Jennifer Tucker, Anmire, Swords Road, Santry, Dublin 9, D09X2W5  Ms. Laura Kernan, Saint Anthonys, Swords Road, Dublin 9, D09H3F1

## **Lands Being Temporarily Acquired**

Number on	Quantity,	Description, and situation of land	Owners or Reputed Owners	<b>Lessees or Reputed Lessees</b>	Occupiers
map deposited at NTA					
N1A 1082(2).2i (cont'd)	Area (Ha): Area (m2): Description: County: Address:	0.06547 654.7 Community Dublin Grass area along Swords Road, Santry, Dublin 9			Ms. Mary Nolan, San Jose, Swords Road, Dublin 9, D09 F6W7  Ms. Miriam O'Donohue, Ireala, Swords Road, Santry, Dublin 9, D09V0V8  Ms. Philomena Butler, Rhossili, Swords Road, Santry, Dublin 9,

# **Lands Being Temporarily Acquired**

Number on	,	Description, and situation of land	Owners or Reputed Owners	Lessees or Reputed Lessees	Occupiers
map deposited at NTA					
1082(2).2i	Area (Ha):	0.06547			N. O' Donoghue,
(cont'd)	Area (m2):	654.7			Howth View,
	Description:	Community			Swords Road,
	County:	Dublin			Dublin 9,
	Address:	Grass area along Swords Road,			D09Y8N6
		Santry, Dublin 9			
					The Daughters Of Charity
					Child And Family Service,
					Saint Catherine's Provincial
					House,
					Temple Hill,
					Blackrock,
					Co. Dublin,
					A94P2K3
					The Estate of Anne O'Broin
					c/o Gregory O'Broin,
					Kilronan,
					Swords Road,
					Santry,
					Dublin 9,
					D09W5C8

## **Lands Being Temporarily Acquired**

Number on map	Quantity,	Description, and situation of land	Owners or Reputed Owners	Lessees or Reputed Lessees	Occupiers
deposited at NTA					
1082(2).2i (cont'd)	Area (Ha): Area (m2): Description: County: Address:	0.06547 654.7 Community Dublin Grass area along Swords Road, Santry, Dublin 9			The Estate of Anne O'Broin c/o Sean O'Broin, Kilronan, Swords Road, Santry, Dublin 9, D09W5C8  The Estate of Francis Iris Glynn, Lumena, Swords Road, Santry, Dublin 9, D09R7W1  The Personal Representatives in the Estate of Molly Harris, deceased, c/o Sheriffhales, Swords Road, Santry, Dublin 9
					deceased, c/o Sheriffhales, Swords Road,

# **Lands Being Temporarily Acquired**

Number on	Quantity,	Description, and situation of land	Owners or Reputed Owners	Lessees or Reputed Lessees	Occupiers
map		-	_	_	_
deposited at NTA					
1083(1).2f	Area (Ha): Area (m2): Description: County: Address:	0.00633 63.3 Recreational Dublin Morton Sports Stadium, Swords Road, Santry, Dublin 9	Cedaroak Investments Limited, ASM Chartered Accountants, 4th Floor Glendinning House, 6 Murray Street, Belfast, Northern Ireland, BT1 6DN  Fingal County Council, County Hall, Main Street, Swords, Co. Dublin, K67 X8Y2  Mr. Frederick David Tughan, Portavo House, 176 Warren Road, Donaghadee, Co. Down, BT21 0PJ	Dublin City University, c/o Dr. Declan Rafferty, Department of Sport & Wellbeing, DCU Glasnevin Campus, Glasnevin, Dublin 9, D09 W6Y4	Clonliffe Harriers A.C., c/o Noel Guiden, Morton Stadium Sports Complex, Swords Road, Dublin 9, D09XV30 Last Lap Cafe, Morton Stadium Sports Complex, Swords Road, Dublin 9, D09VP9W

# **Lands Being Temporarily Acquired**

Number on	Quantity,	Description, and situation of land	Owners or Reputed Owners	Lessees or Reputed Lessees	Occupiers
map deposited at NTA					
1083(1).2f	Area (Ha):	0.00633	Mr. William B. Kilmurray,		Morton Stadium Santry,
(cont'd)	Area (m2):	63.3	33 Leeson Street Upper,		Morton Stadium Sports
	Description:	Recreational	Dublin 4,		Complex,
	County:	Dublin	D04X2F6		Swords Road,
	Address:	Morton Sports Stadium, Swords			Dublin 9,
		Road, Santry, Dublin 9			D09RV10
1084(2).2f	Area (Ha):	0.03716	Cedaroak Investments Limited,	None	Owner(s)
	Area (m2):	371.6	ASM Chartered Accountants,		
	Description:	Recreational	4th Floor Glendinning House,		
	County:	Dublin	6 Murray Street,		
	Address:	Land to west side of R132 Swords	Belfast,		
		Road, Santry Demesne, Swords	Northern Ireland,		
		Road, Santry, Dublin 9	BT1 6DN		
			Fingal County Council,		
			County Hall,		
			Main Street,		
			Swords,		
			Co. Dublin,		
			K67 X8Y2		

# **Lands Being Temporarily Acquired**

Number on map deposited at	Quantity,	Description, and situation of land	Owners or Reputed Owners	Lessees or Reputed Lessees	Occupiers
NTA 1084(2).2f (cont'd)	Area (Ha): Area (m2): Description: County: Address:	0.03716 371.6 Recreational Dublin Land to west side of R132 Swords Road, Santry Demesne, Swords Road, Santry, Dublin 9	Mr. Frederick David Tughan, Portavo House, 176 Warren Road, Donaghadee, Co. Down, BT21 0PJ  Mr. William B. Kilmurray, 33 Leeson Street Upper, Dublin 4, D04X2F6		
1085(2).2c	Area (Ha): Area (m2): Description: County: Address:	0.01169 116.9 Commercial Dublin Commercial Units at corner of Swords Road and Coolock Lane, Santry, Dublin 9	Mr. Michael Hatton, 46 Iona Crescent, Glasnevin, Dublin 9	Clearwater Properties Ltd, c/o Dario Macari, Unit 8 Rosemount Park Drive, Rosemount Business Park, Ballycoolin, Dublin 11	Owner(s)

# **Lands Being Temporarily Acquired**

Number on	Quantity,	Description, and situation of land	Owners or Reputed Owners	Lessees or Reputed Lessees	Occupiers
map deposited at NTA					
1085(2).2c	Area (Ha):	0.01169	Tanis Turley,	Sorallon Limited,	Fingal County Council,
(cont'd)	Area (m2):	116.9	1 Brighton Avenue,	Unit 8,	County Hall,
	Description:	Commercial	Clontarf,	Rosemount Park Drive,	Main Street,
	County:	Dublin	Dublin 9	Rosemount Business Park,	Swords,
	Address:	Commercial Units at corner of		Ballycoolin,	Co. Dublin,
		Swords Road and Coolock Lane,		Dublin 11,	K67 X8Y2
		Santry, Dublin 9		D11Y77P	
			The Estate of Ann Redhouse		First Stop Europe NV,
			(Deceased),		Kleine Kloosterstraat 10,
			c/o Howard Redhouse,		1932 Zaventem,
			Becker Campion Solicitors,		Belgium
			Unit 10,		
			34 Ushers Quay,		
			Dublin 8,		
			D08 XC9D		
					First Stop,
					Swords Road,
					Santry,
					Dublin 9,
					D09A9TT
					· ·

# **Lands Being Temporarily Acquired**

Number on	Quantity,	Description, and situation of land	Owners or Reputed Owners	Lessees or Reputed Lessees	Occupiers
map deposited at NTA					
1085(2).2c	Area (Ha):	0.01169			Independent Vet Care Ireland
(cont'd)	Area (m2): Description: County: Address:	Commercial Dublin Commercial Units at corner of Swords Road and Coolock Lane, Santry, Dublin 9			Limited, 2 Shelbourne Buildings, Crampton Avenue, Shelbourne Road, Ballsbridge, Dublin 4, D04 W3V6  Romayos, Swords Road, Santry, Dublin 9, D09A9TT
1086(2).2c	Area (Ha): Area (m2): Description: County: Address:	0.02605 260.5 Commercial Dublin Carlton Hotel site to West of R132 Swords Road, Dardistown, Co. Dublin	Carlton Hotel Dublin Airport Ltd., 12 Northbrook Road, Ranelagh, Dublin 6	None	Owner(s)

## **Lands Being Temporarily Acquired**

Number on	1	Description, and situation of land	Owners or Reputed Owners	Lessees or Reputed Lessees	Occupiers
map deposited at NTA	.,	• /			
1086(2).2c (cont'd)	Area (Ha): Area (m2): Description: County: Address:	0.02605 260.5 Commercial Dublin Carlton Hotel site to West of R132 Swords Road, Dardistown, Co. Dublin	Dan Dooley Group Limited, c/o Pat Dooley & Gerry McDermott, Knocklong, Co. Limerick  Leycett Ltd., 12 Northbrook Road, Ranelagh,		Fingal County Council, County Hall, Main Street, Swords, Co. Dublin, K67 X8Y2
1088(2).2c	Area (Ha): Area (m2): Description: County: Address:	0.01057 105.7 Commercial Dublin Lands at Value Van Rental, Swords Road, Dardistown, Swords, Co. Dublin	Dublin 6  Dan Dooley Group Limited, c/o Pat Dooley & Gerry McDermott, Knocklong, Co. Limerick	None	Owner(s)

# **Lands Being Temporarily Acquired**

Number on	Quantity,	Description, and situation of land	Owners or Reputed Owners	Lessees or Reputed Lessees	Occupiers
map deposited at NTA					
1088(2).2c	Area (Ha):	0.01057	Value Van Rentals Limited,		
(cont'd)	Area (m2):	105.7	Old Airport Road,		
	Description:	Commercial	Cloghran,		
	County:	Dublin	Co. Dublin,		
	Address:	Lands at Value Van Rental, Swords	K67P2H4		
		Road, Dardistown, Swords, Co.			
		Dublin			
1089(2).2h	Area (Ha):	0.01333	Swords Road Investment	None	Owner(s)
	Area (m2):	133.3	Limited,		
	Description:	Zoned	c/o James Deane,		
	County:	Dublin	The Company Secretary,		
	Address:	Land on East Side of R132 Swords	Riverside One,		
		Road, Dardistown, Swords, Co.	Sir John Rogersons Quay,		
		Dublin	Dublin 2		
1090(2).2d	Area (Ha):	0.00416	Collinstown Caravans Ltd.,	None	Owner(s)
	Area (m2):	41.6	Airport Road,		
	Description:	House Garden	Dardistown,		
	County:	Dublin	Cloghran,		
	Address:	Land and Vacant Buildings, East Side	Co. Dublin		
		of R132, Swords Road, Dardistown,			
		Swords, Co. Dublin			

# **Lands Being Temporarily Acquired**

Number on	Quantity,	Description, and situation of land	Owners or Reputed Owners	Lessees or Reputed Lessees	Occupiers
map deposited at NTA					
1090(2).2d	Area (Ha):	0.00416			Fingal County Council,
(cont'd)	Area (m2): Description: County: Address:	41.6 House Garden Dublin Land and Vacant Buildings, East Side of R132, Swords Road, Dardistown, Swords, Co. Dublin			County Hall, Main Street, Swords, Co. Dublin, K67 X8Y2
1091(3).2c	Area (Ha): Area (m2): Description: County: Address:	0.02251 225.1 Commercial Dublin Royal College of Surgeons Sports Ground, Swords Road, Swords, Co. Dublin	Royal College of Surgeons in Ireland, c/o Collette Power, 123 Saint Stephen's Green, Dublin 2, D02 YN77	None	Electricity Supply Board, ESB Head Office, 27 Fitzwilliam Street Lower, Dublin 2, D02KT92
					Fingal County Council, County Hall, Main Street, Swords, Co. Dublin, K67 X8Y2

# **Lands Being Temporarily Acquired**

Number on	Quantity,	Description, and situation of land	Owners or Reputed Owners	Lessees or Reputed Lessees	Occupiers
map deposited at NTA					
1091(5).2f	Area (Ha): Area (m2): Description: County: Address:	0.00020 2.0 Recreational Dublin Grass verge at RCSI Sports Ground, Swords Road, Dublin 9	Royal College of Surgeons in Ireland, c/o Collette Power, 123 Saint Stephen's Green, Dublin 2, D02 YN77	None	Electricity Supply Board, ESB Head Office, 27 Fitzwilliam Street Lower, Dublin 2, D02KT92  Fingal County Council, County Hall, Main Street, Swords, Co. Dublin, K67 X8Y2
1092(2).2d	Area (Ha): Area (m2): Description: County: Address:	0.02400 240.0 House Garden Dublin Land and Vacant Dwelling on West Side of R132 Swords Road, Swords, Co. Dublin	Royal College of Surgeons in Ireland, c/o Collette Power, 123 Saint Stephen's Green, Dublin 2, D02 YN77	None	Owner(s)

# **Lands Being Temporarily Acquired**

Number on		Description, and situation of land	Owners or Reputed Owners	Lessees or Reputed Lessees	Occupiers
map					
deposited at					
NTA					
1092(4).2d	Area (Ha):	0.02290	Royal College of Surgeons in	None	Owner(s)
	Area (m2):	229.0	Ireland,		
	Description:	House Garden	c/o Collette Power,		
	County:	Dublin	123 Saint Stephen's Green,		
	Address:	Collinstown Lodge, Swords Road,	Dublin 2,		
		Swords, Co. Dublin, K67 H9W0	D02 YN77		
1093(2).2c	Area (Ha):	0.03078	Michael Delaney, Thomas	None	Fingal County Council,
	Area (m2):	307.8	Loftus, Padraig Kelly, Laurence		County Hall,
	Description:	Commercial	Clare, Dermot O' Sullivan, John		Main Street,
	County:	Dublin	Costelloe and James Roche,		Swords,
	Address:	Land to Front of Whitehall Colmcille	Whitehall Colmcille Gaa Club,		Co. Dublin,
		GAA Club Cloghran Grounds,	Thorndale,		K67 X8Y2
		Swords Road, Turnapin Great, Co.	Collins Avenue,		
		Dublin	Dublin 9,		
			D09 W688		
			W M 1 1 1 1 1 1 1 1 1 1 1 1 1 1 1 1 1 1		100
			Mr. Michael Reynolds,		JCDecaux Ireland Ltd.,
			Whitehall Colmcille GAA Club,		6 Sandyford Park,
			Thorndale,		Burton Hall Road,
			Collins Avenue,		Leopardstown,
			Whitehall,		Dublin 18,
			Dublin 9,		D18R2K3
			D09W688		

# **Lands Being Temporarily Acquired**

Number on map deposited at NTA		Description, and situation of land	Owners or Reputed Owners	Lessees or Reputed Lessees	Occupiers
1093(2).2c (cont'd)	Area (Ha): Area (m2): Description: County: Address:	0.03078 307.8 Commercial Dublin Land to Front of Whitehall Colmcille GAA Club Cloghran Grounds, Swords Road, Turnapin Great, Co. Dublin	Whitehall Colmcille GAA Club, c/o The Company Secretary, Thorndale, Collins Avenue, Dublin 9, D09W688		Pzazz Media Ltd., Unit 11, Scurlockstown Business Park, Trim, Co. Meath, C15E793
1094(2).2c	Area (Ha): Area (m2): Description: County: Address:	0.02129 212.9 Commercial Dublin Skoda Car Garage, Annesley Williams, Swords Road, Swords, Co. Dublin	Fingal County Council, County Hall, Main Street, Swords, Co. Dublin, K67 X8Y2  Huntwave Company Unlimited Company, c/o James Williams, Annesley, Swords Road, Dublin 9, K67 XC58	None	Owner(s)

## **Lands Being Temporarily Acquired**

Number on	Quantity,	Description, and situation of land	Owners or Reputed Owners	Lessees or Reputed Lessees	Occupiers
map deposited at NTA					
1095(3).2a	Area (Ha): Area (m2): Description: County: Address:	0.00300 30.0 Access Road Dublin Glen Dimplex, Swords Road, Swords, Co. Dublin	Fingal County Council, County Hall, Main Street, Swords, Co. Dublin, K67 X8Y2  Glen Dimplex Europe Holdings Ltd., Airport Road, Cloghran, Co. Dublin, K67VE08	None	Electricity Supply Board, ESB Head Office, 27 Fitzwilliam Street Lower Dublin 2, D02KT92  Glen Dimplex Europe Holdings Ltd., Airport Road, Cloghran, Co. Dublin, K67VE08  Glen Dimplex Ireland Unlimited Company, Airport Road, Cloghran, Co. Dublin, K67DT89

## **Lands Being Temporarily Acquired**

Number on	Quantity,	Description, and situation of land	Owners or Reputed Owners	Lessees or Reputed Lessees	Occupiers
map deposited at NTA			-		-
1095(3).2a (cont'd)	Area (Ha): Area (m2): Description: County: Address:	0.00300 30.0 Access Road Dublin Glen Dimplex, Swords Road, Swords, Co. Dublin			JCDecaux Ireland Ltd., 6 Sandyford Park, Burton Hall Road, Leopardstown, Dublin 18, D18R2K3
1095(4).2c	Area (Ha): Area (m2): Description: County: Address:	0.00510 51.0 Commercial Dublin Glen Dimplex, Swords Road, Swords, Co. Dublin	Fingal County Council, County Hall, Main Street, Swords, Co. Dublin, K67 X8Y2  Glen Dimplex Europe Holdings Ltd., Airport Road, Cloghran, Co. Dublin, K67VE08	None	Electricity Supply Board, ESB Head Office, 27 Fitzwilliam Street Lower, Dublin 2, D02KT92  Glen Dimplex Europe Holdings Ltd., Airport Road, Cloghran, Co. Dublin, K67VE08

# **Lands Being Temporarily Acquired**

Number on	Quantity,	Description, and situation of land	Owners or Reputed Owners	Lessees or Reputed Lessees	Occupiers
map deposited at NTA					
1095(4).2c	Area (Ha):	0.00510			Glen Dimplex Ireland
(cont'd)	Area (m2):	51.0			Unlimited Company,
	Description:	Commercial			Airport Road,
	County:	Dublin			Cloghran,
	Address:	Glen Dimplex, Swords Road,			Co. Dublin,
		Swords, Co. Dublin			K67DT89
					JCDecaux Ireland Ltd.,
					6 Sandyford Park,
					Burton Hall Road,
					Leopardstown,
					Dublin 18,
					D18R2K3
1096(1).2a	Area (Ha):	0.04950	B. Collins,	None	Owner(s)
	Area (m2):	495.0	Collinstown Business Park,		
	Description:	Access Road	Swords Road,		
	County:	Dublin	Swords,		
	Address:	Entrance road to Collinstown	Dublin,		
		Business Park, Swords Road, Dublin	K67C7D0		
		9			

# **Lands Being Temporarily Acquired**

Number on		Description, and situation of land	Owners or Reputed Owners	Lessees or Reputed Lessees	
map deposited at NTA					
1096(1).2a	Area (Ha):	0.04950	Collinstown Business Park,		Tedcastle Oil Products
(cont'd)	Area (m2):	495.0	Airport Road,		Unlimited Company,
	Description:	Access Road	Swords,		c/o Top Oil,
	County:	Dublin	Co. Dublin		Block P1,
	Address:	Entrance road to Collinstown			Eastpoint Business Park,
		Business Park, Swords Road, Dublin			Alfie Byrne Road,
		9			Dublin 3,
					D03C825
			Fingal County Council,		
			County Hall,		
			Main Street,		
			Swords,		
			Co. Dublin,		
			K67 X8Y2		
1097(2).2d	Area (Ha):	0.00994	Di Lu,	None	Fingal County Council,
	Area (m2):	99.4	Marymount,		County Hall,
	Description:	House Garden	Dardistown,		Main Street,
	County:	Dublin	Cloghran,		Swords,
	Address:	East side of R132 Swords Road,	Co. Dublin,		Co. Dublin,
		Dardistown, Swords, Co. Dublin	K67 T867		K67 X8Y2

# **Lands Being Temporarily Acquired**

Number on	Quantity,	Description, and situation of land	Owners or Reputed Owners	Lessees or Reputed Lessees	Occupiers
map deposited at NTA					
1097(2).2d	Area (Ha):	0.00994	Mr. John Hughes,		
(cont'd)	Area (m2):	99.4	Marymount,		
	Description:	House Garden	Swords Road,		
	County:	Dublin	Swords,		
	Address:	East side of R132 Swords Road,	Co. Dublin,		
		Dardistown, Swords, Co. Dublin	K67T867		
			Swords Road Investment		
			Limited,		
			c/o James Deane,		
			The Company Secretary,		
			Riverside One,		
			Sir John Rogersons Quay,		
			Dublin 2		
1098(3).2d	Area (Ha):	0.00428	Fingal County Council,	None	Owner(s)
	Area (m2):	42.8	County Hall,		
	Description:	House Garden	Main Street,		
	County:	Dublin	Swords,		
	Address:	East side of R132 Swords Road,	Co. Dublin,		
		Dardistown, Swords, Co. Dublin	K67 X8Y2		

# **Lands Being Temporarily Acquired**

			Lessees or Reputed Lessees	Occupiers
Area (Ha):	0.00428	Swords Road Investment		
Area (m2):	42.8	Limited,		
Description:	House Garden	c/o James Deane,		
County:	Dublin	The Company Secretary,		
Address:	East side of R132 Swords Road,	Riverside One,		
	Dardistown, Swords, Co. Dublin	Sir John Rogersons Quay,		
		Dublin 2		
Area (Ha):	0.00149	Fingal County Council,	None	Owner(s)
Area (m2):	14.9			. ,
Description:	Zoned	Main Street,		
County:	Dublin	Swords,		
Address:	East side of R132 Swords Road,	Co. Dublin,		
	Dardistown, Swords, Co. Dublin	K67 X8Y2		
		Swords Road Investment		
		Limited,		
		c/o James Deane,		
		The Company Secretary,		
		Riverside One,		
		Sir John Rogersons Quay,		
		Dublin 2		
	Area (m2): Description: County: Address:  Area (Ha): Area (m2): Description: County:	Area (m2): Description: County: Address: Dublin East side of R132 Swords Road, Dardistown, Swords, Co. Dublin  Area (Ha): Description: Description: Description: Description: Dublin East side of R132 Swords Road, Dardistown, Swords, Co. Dublin  Area (m2): Description: Description: Dublin East side of R132 Swords Road,	Area (m2): Description: County: Dublin East side of R132 Swords Road, Dardistown, Swords, Co. Dublin Description: Dublin East side of R132 Swords Road, Dardistown, Swords, Co. Dublin Description: Description: County: Description: Dublin East side of R132 Swords Road, Dublin East side of R132 Swords Road, Dardistown, Swords, Co. Dublin East side of R132 Swords Road, Dardistown, Swords, Co. Dublin East side of R132 Swords Road, Dardistown, Swords, Co. Dublin East side of R132 Swords Road, Dardistown, Swords, Co. Dublin East side of R132 Swords Road, Dardistown, Swords, Co. Dublin East side of R132 Swords Road, Dardistown, Swords, Co. Dublin East side of R132 Swords Road, Dardistown, Swords, Co. Dublin East side of R132 Swords Road, Dardistown, Swords, Co. Dublin East side of R132 Swords Road, Dardistown, Swords, Co. Dublin East side of R132 Swords Road, Dardistown, Swords, Co. Dublin East side of R132 Swords Road, Dardistown, Swords, Co. Dublin East side of R132 Swords Road, Dardistown, Swords, Co. Dublin East side of R132 Swords Road, Dardistown, Swords, Co. Dublin East side of R132 Swords Road, Dardistown, Swords, Co. Dublin East side of R132 Swords Road, Dardistown, Swords, Co. Dublin East side of R132 Swords Road, Dardistown, Swords, Co. Dublin East side of R132 Swords Road, Dardistown, Swords, Co. Dublin East side of R132 Swords Road, Dardistown, Swords, Co. Dublin	Area (m2): Description: County: Dublin East side of R132 Swords Road, Dardistown, Swords, Co. Dublin  Area (m2): Dublin East side of R132 Swords Road, Dardistown, Swords, Co. Dublin  Area (m2): Description: County: Dublin Description: County: Dublin Dublin Description: County: Dublin Dublin Dublin Swords, County: Dublin Swords, Co. Dublin Swords, Co. Dublin, K67 X8Y2  Swords Road Investment Limited, c/o James Deane, The Company Secretary, Riverside One, Sir John Rogersons Quay, Dublin Swords, Co. Dublin, K67 X8Y2  Swords Road Investment Limited, c/o James Deane, The Company Secretary, Riverside One, Sir John Rogersons Quay,

## **Lands Being Temporarily Acquired**

Number on	Quantity,	Description, and situation of land	Owners or Reputed Owners	Lessees or Reputed Lessees	Occupiers
map deposited at NTA					
1099(2).2c	Area (Ha): Area (m2): Description: County: Address:	0.01314 131.4 Commercial Dublin AIB, Swords Road, Dublin 9, D09 DH56	Allied Irish Banks PLC, c/o Gareth Flinter/Roy Bardsley, Block H, Central Park, Dublin 18, Dublin, D18CK74	None	Owner(s)
1100(2).2d	Area (Ha): Area (m2): Description: County: Address:	0.00519 51.9 House Garden Dublin 1 Magenta Crescent, Dublin 9, D09 CH28	Dublin City Council, Civic Offices, Wood Quay, Dublin 8, D08 RF3F  Mr. Daniel Butler, 1 Magenta Crescent, Dublin 9, D09CH28	None	Owner(s)

## **Lands Being Temporarily Acquired**

Number on	Quantity,	Description, and situation of land	Owners or Reputed Owners	Lessees or Reputed Lessees	Occupiers
map deposited at NTA					
1100(2).2d	Area (Ha):	0.00519	Mrs. Lucie Butler,		
(cont'd)	Area (m2):	51.9	1 Magenta Crescent,		
	Description:	House Garden	Dublin 9,		
	County:	Dublin	D09CH28		
	Address:	1 Magenta Crescent, Dublin 9, D09 CH28			
1101(02).2i	Area (Ha):	0.00457	Dublin City Council,	None	Owner(s)
	Area (m2):	45.7	Civic Offices,		
	Description:	Community	Wood Quay,		
	County:	Dublin	Dublin 8,		
	Address:	Entrance to Magenta Crescent,	D08 RF3F		
		Santry, Dublin 9			
1101(04).2i	Area (Ha):	0.00076	Dublin City Council,	None	Owner(s)
	Area (m2):	7.6	Civic Offices,		
	Description:	Community	Wood Quay,		
	County:	Dublin	Dublin 8,		
	Address:	Pavement at Pedestrian entrance to	D08 RF3F		
		Holy Child Church car park,			
		Whitehall, Dublin 9			

# **Lands Being Temporarily Acquired**

Number on		tity, Description, and situation of land	Owners or Reputed Owners	Lessees or Reputed Lessees	•
map					
deposited at NTA					
1101(09).2i	Area (Ha): Area (m2): Description: County: Address:	0.03236 323.6 Community Dublin Green verge & embankment of N1 at slip road to Swords Road, Dublin 9	Dublin City Council, Civic Offices, Wood Quay, Dublin 8, D08 RF3F	None	Owner(s)
1101(12).2f	Area (Ha): Area (m2): Description: County: Address:	0.14382 1438.2 Recreational Dublin Park to West Side of Drumcondra Road Lower at Junction with Botanic Avenue, Drumcondra, Dublin 9	Dublin City Council, Civic Offices, Wood Quay, Dublin 8, D08 RF3F	None	Owner(s)
1101(13).2z	Area (Ha): Area (m2): Description: County: Address:	0.01046 104.6 Airspace Dublin Park to West Side of Drumcondra Road Lower at Junction with Botanic Avenue, Drumcondra, Dublin 9 Temporary acquisition of airspace from a level of 7.568m above Ordnance Datum Malin Head. Shown as hatched area on deposit map.	Dublin City Council, Civic Offices, Wood Quay, Dublin 8, D08 RF3F	None	Owner(s)

## **Lands Being Temporarily Acquired**

Number on map	Quantity,	Description, and situation of land	Owners or Reputed Owners	Lessees or Reputed Lessees	Occupiers
deposited at NTA					
1101(15).2i	Area (Ha): Area (m2): Description: County: Address:	0.00697 69.6 Community Dublin Green area along Drumcondra Road Lower, Dublin 9	Dublin City Council, Civic Offices, Wood Quay, Dublin 8, D08 RF3F	None	Owner(s)
1101(16).2i	Area (Ha): Area (m2): Description: County: Address:	0.00830 83.0 Community Dublin Green area along Drumcondra Road Lower, Dublin 9	Dublin City Council, Civic Offices, Wood Quay, Dublin 8, D08 RF3F	None	Owner(s)
1101(18).2i	Area (Ha): Area (m2): Description: County: Address:	0.02822 282.2 Community Dublin Green area along Drumcondra Road Lower, Dublin 9	Dublin City Council, Civic Offices, Wood Quay, Dublin 8, D08 RF3F	None	Owner(s)

## **Lands Being Temporarily Acquired**

Number on	Quantity,	Description, and situation of land	Owners or Reputed Owners	<b>Lessees or Reputed Lessees</b>	Occupiers
map deposited at NTA					
1101(22).2i	Area (Ha): Area (m2): Description: County: Address:	0.00475 47.5 Community Dublin Green area along Drumcondra Road Lower, Dublin 9	Dublin City Council, Civic Offices, Wood Quay, Dublin 8, D08 RF3F	None	Owner(s)
1102(4).2a	Area (Ha): Area (m2): Description: County: Address:	0.03354 335.4 Access Road Dublin Magenta Hall, Santry, Dublin 9	Mr. John Lawrence, Springhill, Killiney, Co. Dublin  Ms. Rosemarie Costello, c/o Doyle And Company, 123 Cabra Road, Dublin 7, D07CY91	None	Owner(s)  Electricity Supply Board, ESB Head Office, 27 Fitzwilliam Street Lower, Dublin 2, D02KT92

## **Lands Being Temporarily Acquired**

Number on	Quantity,	Description, and situation of land	Owners or Reputed Owners	Lessees or Reputed Lessees	Occupiers
map					
deposited at					
NTA					
1102(4).2a	Area (Ha):	0.03354	Ms. Siofra Hearne,		
(cont'd)	Area (m2):	335.4	c/o Doyle And Company,		
	Description:	Access Road	123 Cabra Road,		
	County:	Dublin	Dublin 7,		
	Address:	Magenta Hall, Santry, Dublin 9	D07CY91		
			Regalink Trust,		
			36 Fitzwilliam Square West,		
			Dublin 2,		
			D02 HX82		
			The Green Dale Building		
			Company (Dissolved		
			Company),		
			c/o Minister for Public		
			Expenditure and Reform,		
			c/o Nelius Lynch/Philip Byrne,		
			Office of Public Works,		
			Jonathan Swift Street,		
			Trim,		
			Co. Meath C15 NX36		

# **Lands Being Temporarily Acquired**

Number on	Quantity,	Description, and situation of land	Owners or Reputed Owners	Lessees or Reputed Lessees	Occupiers
map deposited at NTA		• /			•
1102(5).2i	Area (Ha): Area (m2): Description: County: Address:	0.05327 532.7 Community Dublin Magenta Hall, Santry, Dublin 9	Mr. John Lawrence, Springhill, Killiney, Co. Dublin  Ms. Rosemarie Costello, c/o Doyle And Company, 123 Cabra Road, Dublin 7, D07CY91  Ms. Siofra Hearne, c/o Doyle And Company, 123 Cabra Road, Dublin 7, D07CY91	None	Electricity Supply Board, ESB Head Office, 27 Fitzwilliam Street Lower, Dublin 2, D02KT92

# **Lands Being Temporarily Acquired**

Number on		Description, and situation of land	Owners or Reputed Owners	Lessees or Reputed Lessees	
map deposited at NTA					
1102(5).2i	Area (Ha):	0.05327	Regalink Trust,		
(cont'd)	Area (m2):	532.7	36 Fitzwilliam Square West,		
	Description:	Community	Dublin 2,		
	County:	Dublin	D02 HX82		
	Address:	Magenta Hall, Santry, Dublin 9			
			The Green Dale Building		
			Company (Dissolved		
			Company),		
			c/o Minister for Public		
			Expenditure and Reform,		
			c/o Nelius Lynch/Philip Byrne,		
			Office of Public Works,		
			Jonathan Swift Street,		
			Trim,		
			Co. Meath C15 NX36		
1102(6).2i	Area (Ha):	0.01093	Mr. John Lawrence,	None	Owner(s)
	Area (m2):	109.3	Springhill,		
	Description:	Community	Killiney,		
	County:	Dublin	Co. Dublin		
	Address:	Magenta Hall, Santry, Dublin 9			

## **Lands Being Temporarily Acquired**

Number on	Quantity,	Description, and situation of land	Owners or Reputed Owners	<b>Lessees or Reputed Lessees</b>	Occupiers
map					
deposited at					
NTA	A (TT.)	L 0 01002	14 B : G : H		
1102(6).2i	Area (Ha):	0.01093	Ms. Rosemarie Costello,		Electricity Supply Board,
(cont'd)	Area (m2):	109.3	c/o Doyle And Company,		ESB Head Office,
	Description:	Community	123 Cabra Road,		27 Fitzwilliam Street Lower,
	County:	Dublin	Dublin 7,		Dublin 2,
	Address:	Magenta Hall, Santry, Dublin 9	D07CY91		D02KT92
			Ms. Siofra Hearne,		
			c/o Doyle And Company,		
			123 Cabra Road,		
			Dublin 7,		
			D07CY91		
			Regalink Trust,		
			36 Fitzwilliam Square West,		
			Dublin 2,		
			D02 HX82		
			20211102		

# **Lands Being Temporarily Acquired**

Number on		Description, and situation of land	Owners or Reputed Owners	Lessees or Reputed Lessees	Occupiers
map					
deposited at NTA					
1102(6).2i	Area (Ha):	0.01093	The Green Dale Building		
(cont'd)	Area (m2):	109.3	Company (Dissolved		
	Description:	Community	Company),		
	County:	Dublin	c/o Minister for Public		
	Address:	Magenta Hall, Santry, Dublin 9	Expenditure and Reform,		
			c/o Nelius Lynch/Philip Byrne,		
			Office of Public Works,		
			Jonathan Swift Street,		
			Trim,		
			Co. Meath C15 NX36		
1102(7).2i	Area (Ha):	0.00219	Mr. John Lawrence,	None	Owner(s)
	Area (m2):	21.9	Springhill,		
	Description:	Community	Killiney,		
	County:	Dublin	Co. Dublin		
	Address:	Magenta Hall, Santry, Dublin 9			
			Ms. Rosemarie Costello,		Electricity Supply Board,
			c/o Doyle And Company,		ESB Head Office,
			123 Cabra Road,		27 Fitzwilliam Street Lower,
			Dublin 7,		Dublin 2,
			D07CY91		D02KT92

## **Lands Being Temporarily Acquired**

Number on	Quantity,	Description, and situation of land	Owners or Reputed Owners	Lessees or Reputed Lessees	Occupiers
map					
deposited at					
NTA					
1102(7).2i	Area (Ha):	0.00219	Ms. Siofra Hearne,		
(cont'd)	Area (m2):	21.9	c/o Doyle And Company,		
	Description:	Community	123 Cabra Road,		
	County:	Dublin	Dublin 7,		
	Address:	Magenta Hall, Santry, Dublin 9	D07CY91		
			Regalink Trust,		
			36 Fitzwilliam Square West,		
			Dublin 2,		
			D02 HX82		
			The Green Dale Building		
			Company (Dissolved		
			Company),		
			c/o Minister for Public		
			Expenditure and Reform,		
			c/o Nelius Lynch/Philip Byrne,		
			Office of Public Works,		
			Jonathan Swift Street,		
			Trim,		
			Co. Meath C15 NX36		
			Office of Public Works, Jonathan Swift Street, Trim,		

# **Lands Being Temporarily Acquired**

Number on		Description, and situation of land	Owners or Reputed Owners	Lessees or Reputed Lessees	Occupiers
map deposited at NTA					
1103(2).2c	Area (Ha): Area (m2): Description: County: Address:	0.01996 199.6 Commercial Dublin Site with vacant buildings on West Side of Swords Road, Santry, Co. Dublin, D09 C623	Caltrack Ltd, c/o Brian Kennedy, 5th Floor Embassy House, Herbert Park Lane, Ballsbridge, Dublin 4, D09 H6Y0  MKN Investments Limited, Unit 18/19, The Seapoint Building, 44/45 Clontarf Road, Dublin 3, D03XD77	None	Owner(s)
1104(2).2c	Area (Ha): Area (m2): Description: County: Address:	0.00184 18.4 Commercial Dublin Green space & footpath at Santry Hall Industrial Estate, Santry, Dublin 9	Caltrack Ltd, c/o Brian Kennedy, 5th Floor Embassy House, Herbert Park Lane, Ballsbridge, Dublin 4, D09 H6Y0	None	Owner(s)

# **Lands Being Temporarily Acquired**

Number on	Quantity,	Description, and situation of land	Owners or Reputed Owners	<b>Lessees or Reputed Lessees</b>	Occupiers
map deposited at NTA	•	•	-		-
1104(2).2c (cont'd)	Area (Ha): Area (m2): Description: County: Address:	0.00184 18.4 Commercial Dublin Green space & footpath at Santry Hall Industrial Estate, Santry, Dublin 9	MKN Investments Limited, Unit 18/19, The Seapoint Building, 44/45 Clontarf Road, Dublin 3, D03XD77		Motorola Ireland Ltd., Santry Hall Industrial Estate, Swords Road, Swords, Dublin 9  Rohan Caravans Ltd., Santry Hall Industrial Estate, Swords Road, Santry, Dublin 9  Santry Hall Management Company Limited, 19 Fitzwilliam Place, Dublin 2, D02FP71

# **Lands Being Temporarily Acquired**

Occupiers	Lessees or Reputed Lessees	Owners or Reputed Owners	Description, and situation of land	Quantity,	Number on
					map deposited at NTA
e Ltd.,			0.00184	Area (Ha):	1104(2).2c
& Sherry,			18.4	Area (m2):	(cont'd)
oad,			Commercial	Description:	
lra Quay,			Dublin	County:	
3	]		Green space & footpath at Santry	Address:	
			Hall Industrial Estate, Santry, Dublin		
			9		
s)	None	Caltrack Ltd,	0.00978	Area (Ha):	1104(5).2a
		c/o Brian Kennedy,	97.8	Area (m2):	
		5th Floor Embassy House,	Access Road	Description:	
		Herbert Park Lane,	Dublin	County:	
		Ballsbridge,	Green space at Santry Hall Industrial	Address:	
		Dublin 4,	Estate, Santry, Dublin 9		
		D09 H6Y0			
a Ireland Ltd.,		MKN Investments Limited,			
Hall Industrial Estate,		Unit 18/19,			
Road,		The Seapoint Building,			
		44/45 Clontarf Road,			
)	]	Dublin 3,			
		D03XD77			
]		Unit 18/19, The Seapoint Building, 44/45 Clontarf Road, Dublin 3,			

# **Lands Being Temporarily Acquired**

		Description and situation of land	<b>*</b>	<u>, C</u>	*
Number on	Quantity,	Description, and situation of land	Owners or Reputed Owners	<b>Lessees or Reputed Lessees</b>	Occupiers
map					
deposited at NTA					
	A (II).	0.00978			Dahan Canasana I 44
1104(5).2a	Area (Ha):				Rohan Caravans Ltd.,
(cont'd)	Area (m2):	97.8			Santry Hall Industrial Estate,
	Description:	Access Road			Swords Road,
	County:	Dublin			Santry,
	Address:	Green space at Santry Hall Industrial			Dublin 9
		Estate, Santry, Dublin 9			
					Santry Hall Management
					Company Limited,
					19 Fitzwilliam Place,
					Dublin 2,
					D02FP71
					Sheronne Ltd.,
					Molloy & Sherry,
					Bond Road,
					Alexandra Quay,
					Dublin 3
					Duomi 5

## **Lands Being Temporarily Acquired**

Number on	Quantity,	Description, and situation of land	Owners or Reputed Owners	<b>Lessees or Reputed Lessees</b>	Occupiers
map deposited at NTA					
1104(6).2c	Area (Ha): Area (m2): Description: County: Address:	0.00393 39.3 Commercial Dublin Green space at Santry Hall Industrial Estate, Santry, Dublin 9	Caltrack Ltd, c/o Brian Kennedy, 5th Floor Embassy House, Herbert Park Lane, Ballsbridge, Dublin 4, D09 H6Y0 MKN Investments Limited,	None	Owner(s)  Motorola Ireland Ltd.,
			Unit 18/19, The Seapoint Building, 44/45 Clontarf Road, Dublin 3, D03XD77		Santry Hall Industrial Estate, Swords Road, Swords, Dublin 9
					Rohan Caravans Ltd., Santry Hall Industrial Estate, Swords Road, Santry, Dublin 9

## **Lands Being Temporarily Acquired**

Number on	Quantity,	Description, and situation of land	Owners or Reputed Owners	Lessees or Reputed Lessees	Occupiers
map deposited at NTA					
1104(6).2c (cont'd)	Area (Ha): Area (m2): Description: County: Address:	0.00393 39.3 Commercial Dublin Green space at Santry Hall Industrial Estate, Santry, Dublin 9			Santry Hall Management Company Limited, 19 Fitzwilliam Place, Dublin 2, D02FP71  Sheronne Ltd., Molloy & Sherry, Bond Road, Alexandra Quay, Dublin 3
1105(2).2c	Area (Ha): Area (m2): Description: County: Address:	0.00126 12.6 Commercial Dublin Maxol, 309 Swords Road, Dublin 9, D09H7F9	Santry Motor Sales, c/o Gerard Rapple, 313 Swords Road, Dublin 9, D09V6X9	Maxol Limited, c/o Mr. Declan Brady, 3 Custom House Plaza, Harbourmaster Place, IFSC, D01 VY76	Choung Tich Lien, The Mekong, 307 Swords Road, Dublin 9, D09H9F5

# **Lands Being Temporarily Acquired**

Number on	Quantity,	Description, and situation of land	Owners or Reputed Owners	<b>Lessees or Reputed Lessees</b>	Occupiers
map deposited at NTA					
1105(2).2c	Area (Ha):	0.00126	Santry Motor Sales,		Glamour Geek Beauty,
(cont'd)	Area (m2):	12.6	c/o Michael O'Brien,		313 Swords Road,
	Description:	Commercial	313 Swords Road,		Dublin 9,
	County:	Dublin	Whitehall,		D09V6X9
	Address:	Maxol, 309 Swords Road, Dublin 9,	Dublin 9,		
		D09H7F9	D09V6X9		
					Hayley Murphy,
					DC Therapy Limited,
					309 Swords Road,
					Dublin 9,
					D09H7F9
					Mr. Dean Curran,
					DC Therapy,
					309 Swords Road,
					Dublin 9,
					D09H7F9

## **Lands Being Temporarily Acquired**

Number on	Quantity,	Description, and situation of land	Owners or Reputed Owners	<b>Lessees or Reputed Lessees</b>	Occupiers
map					
deposited at					
NTA					
1105(2).2c	Area (Ha):	0.00126			Swords Road Express Shop,
(cont'd)	Area (m2):	12.6			c/o Declan Brady,
	Description:	Commercial			309 Swords Road,
	County:	Dublin			Whitehall,
	Address:	Maxol, 309 Swords Road, Dublin 9,			Dublin 9,
		D09H7F9			D09H7F9
					The Owner,
					The Berkeley Barbers,
					309 Swords Road,
					Dublin 9,
					D09H7F9
					The Owner,
					The Waverley Academy,
					313 Swords Road,
					Dublin 9,
					D09V6X9

## **Lands Being Temporarily Acquired**

Number on		Description, and situation of land	Owners or Reputed Owners	Lessees or Reputed Lessees	Occupiers
map	- •	- · ·	_	_	_
deposited at					
NTA					
1105(2).2c	Area (Ha):	0.00126			We Buy Clothes Limited,
(cont'd)	Area (m2):	12.6			Unit 1,
	Description:	Commercial			No. 22 Duleek Business Park,
	County:	Dublin			Duleek,
	Address:	Maxol, 309 Swords Road, Dublin 9,			Co. Meath,
		D09H7F9			A92 XN12
1105(3).2c	Area (Ha):	0.00161	Santry Motor Sales,	Maxol Limited,	Choung Tich Lien,
	Area (m2):	16.1	c/o Gerard Rapple,	c/o Mr. Declan Brady,	The Mekong,
	Description:	Commercial	313 Swords Road,	3 Custom House Plaza,	307 Swords Road,
	County:	Dublin	Dublin 9,	Harbourmaster Place,	Dublin 9,
	Address:	Maxol, 309 Swords Road, Dublin 9,	D09V6X9	IFSC,	D09H9F5
		D09H7F9		D01 VY76	
			Santry Motor Sales,		Glamour Geek Beauty,
			c/o Michael O'Brien,		313 Swords Road,
			313 Swords Road,		Dublin 9,
			Whitehall,		D09V6X9
			Dublin 9,		
			D09V6X9		

## **Lands Being Temporarily Acquired**

Number on	Quantity,	Description, and situation of land	Owners or Reputed Owners	Lessees or Reputed Lessees	Occupiers
map deposited at NTA					
1105(3).2c (cont'd)	Area (Ha): Area (m2): Description: County:	0.00161 16.1 Commercial Dublin			Hayley Murphy, DC Therapy Limited, 309 Swords Road, Dublin 9,
	Address:	Maxol, 309 Swords Road, Dublin 9, D09H7F9			D09H7F9  Mr. Dean Curran, DC Therapy, 309 Swords Road, Dublin 9, D09H7F9  Swords Road Express Shop, c/o Declan Brady, 309 Swords Road, Whitehall, Dublin 9, D09H7F9

# **Lands Being Temporarily Acquired**

Number on	Quantity,	Description, and situation of land	Owners or Reputed Owners	<b>Lessees or Reputed Lessees</b>	Occupiers
map deposited at NTA					
1105(3).2c (cont'd)	Area (Ha): Area (m2): Description: County: Address:	0.00161 16.1 Commercial Dublin Maxol, 309 Swords Road, Dublin 9, D09H7F9			The Owner, The Berkeley Barbers, 309 Swords Road, Dublin 9, D09H7F9  The Owner, The Waverley Academy, 313 Swords Road, Dublin 9, D09V6X9  We Buy Clothes Limited, Unit 1, No. 22 Duleek Business Park, Duleek, Co. Meath, A92 XN12

# **Lands Being Temporarily Acquired**

Number on	Quantity,	Description, and situation of land	Owners or Reputed Owners	Lessees or Reputed Lessees	Occupiers
map deposited at NTA					
1106(2).2d	Area (Ha): Area (m2): Description: County: Address:	0.00422 42.2 House Garden Dublin 305 Swords Road, Santry, Co. Dublin	Mr. Gerard Rapple, 305 Swords Road, Dublin 9, D09 XR83  Mrs. Teresa Rapple, 305 Swords Road, Dublin 9, D09 XR83	None	Owner(s)
1107(2).2d	Area (Ha): Area (m2): Description: County: Address:	0.00457 45.7 House Garden Dublin Cnocán An Rince, 303 Swords Road, Dublin 9, D09 X5W6	Mr. Joseph Foley, Cnocán An Rince, 303 Swords Road, Dublin 9, D09 X5W6	None	Owner(s)

# **Lands Being Temporarily Acquired**

Number on	Quantity,	Description, and situation of land	Owners or Reputed Owners	<b>Lessees or Reputed Lessees</b>	Occupiers
map deposited at NTA					
1107(2).2d	Area (Ha):	0.00457	Ms. Anne O'Rourke,		
(cont'd)	Area (m2):	45.7	Cnocán An Rince,		
	Description:	House Garden	303 Swords Road,		
	County:	Dublin	Dublin 9,		
	Address:	Cnocán An Rince, 303 Swords Road, Dublin 9, D09 X5W6	D09 X5W6		
1108(2).2a	Area (Ha):	0.00107	The Estate of Patrick Charles	None	Owner(s)
	Area (m2):	10.7	Dolan,		
	Description:	Access Road	Ruthville,		
	County:	Dublin	Philipsburgh Avenue,		
	Address:	Laneway surrounding numbers 277 to	Dublin 3		
		301 Swords Road, Santry, Co. Dublin			
					Ankan Dutta, 293 Swords Road, Santry, Dublin 9, D09KW18

## **Lands Being Temporarily Acquired**

Number on	Quantity,	Description, and situation of land	Owners or Reputed Owners	<b>Lessees or Reputed Lessees</b>	Occupiers
map					
deposited at					
NTA					
1108(2).2a	Area (Ha):	0.00107			Dublin City Council,
(cont'd)	Area (m2):	10.7			Civic Offices,
	Description:	Access Road			Wood Quay,
	County:	Dublin			Dublin 8,
	Address:	Laneway surrounding numbers 277 to			D08 RF3F
		301 Swords Road, Santry, Co. Dublin			
					Fund Star Properties Ltd.,
					1 Terenure Place,
					Terenure,
					Dublin 6W
					L.C. Transport,
					C/o Louis Cottell,
					56 Shanboley Road,
					Beaumont,
					Dublin 9,
					D09VR72

## **Lands Being Temporarily Acquired**

Number on	Quantity,	Description, and situation of land	Owners or Reputed Owners	<b>Lessees or Reputed Lessees</b>	Occupiers
map deposited at NTA					
1108(2).2a	Area (Ha): Area (m2): Description: County: Address:	0.00107 10.7 Access Road Dublin Laneway surrounding numbers 277 to 301 Swords Road, Santry, Co. Dublin			Mr. Brendan Hawkins, 281 Swords Road, Santry, Dublin 9, D09R5C6  Mr. Edward Gallagher, 283 Swords Road, Dublin 9, D09YN81  Mr. Eoin Byrne and Ms. Nicola Moore, c/o Farrell McElwee Solicitors, 1 Maryborough Street, Graiguecullen, Carlow, R93 P4A9

## **Lands Being Temporarily Acquired**

Number on	Quantity,	Description, and situation of land	Owners or Reputed Owners	<b>Lessees or Reputed Lessees</b>	Occupiers
map					
deposited at					
NTA					
1108(2).2a	Area (Ha):	0.00107			Mr. Eoin Byrne,
(cont'd)	Area (m2):	10.7			295 Swords Road,
	Description:	Access Road			Dublin 9,
	County:	Dublin			D09TW14
	Address:	Laneway surrounding numbers 277 to			
		301 Swords Road, Santry, Co. Dublin			
					Mr. Joseph O'Doherty,
					Hillcrest',
					285 Swords Road,
					Santry,
					Dublin 9,
					D09E0A2
					M. I '. C
					Mr. Louis Cottell,
					277 Swords Road,
					Dublin 9,
					D09FN32

# **Lands Being Temporarily Acquired**

Number on	Quantity,	Description, and situation of land	Owners or Reputed Owners	Lessees or Reputed Lessees	Occupiers
map deposited at NTA					
1108(2).2a (cont'd)	Area (Ha): Area (m2): Description: County: Address:	0.00107 10.7 Access Road Dublin Laneway surrounding numbers 277 to 301 Swords Road, Santry, Co. Dublin			Mr. Robert J. Walsh, 291 Swords Road, Santry, Dublin 9, D09K589  Mr. Vincent O'Doherty, Hillcrest', 285 Swords Road, Santry, Dublin 9, D09E0A2  Ms. Adrienne Ralph, Saint Frances, 289 Swords Road, Dublin 9, D09YP59

## **Lands Being Temporarily Acquired**

Number on	Quantity,	Description, and situation of land	Owners or Reputed Owners	Lessees or Reputed Lessees	Occupiers
map					
deposited at					
NTA					
1108(2).2a	Area (Ha):	0.00107			Ms. Brigid White,
(cont'd)	Area (m2):	10.7			Glenvale,
	Description:	Access Road			287 Swords Road,
	County:	Dublin			Dublin 9,
	Address:	Laneway surrounding numbers 277 to			D09 T207
		301 Swords Road, Santry, Co. Dublin			
					Ms. Carmel Gallagher, 283 Swords Road, Dublin 9, D09 YN81  Ms. Daniela Cintra Fonseca, 279 Swords Road, Dublin 9, D09 W102

## **Lands Being Temporarily Acquired**

Number on	Quantity,	Description, and situation of land	Owners or Reputed Owners	Lessees or Reputed Lessees	Occupiers
map					
deposited at					
NTA					
1108(2).2a	Area (Ha):	0.00107			Ms. Jennifer Cottell,
(cont'd)	Area (m2):	10.7			277 Swords Road,
	Description:	Access Road			Dublin 9,
	County:	Dublin			D09FN32
	Address:	Laneway surrounding numbers 277 to			
		301 Swords Road, Santry, Co. Dublin			
					Ms. Lynda Lawlor,
					301 Swords Road,
					Dublin 9,
					D09EP84
					Ms. Nicola Moore,
					295 Swords Road,
					Dublin 9,
					D09TW14

## **Lands Being Temporarily Acquired**

	Description, and situation of land	Owners or Reputed Owners	<b>Lessees or Reputed Lessees</b>	Occupiers
Area (Ha):	0.00107			Ms. Pamela Gallagher,
Area (m2):	10.7			283 Swords Road,
Description:	Access Road			Dublin 9,
County:	Dublin			D09YN81
Address:	Laneway surrounding numbers 277 to			
	301 Swords Road, Santry, Co. Dublin			
				Ms. Roberta Tuck,
				297 Swords Road,
				Dublin 9,
				D09 HD63
				Ms. Sharon Lynn,
				295 Swords Road,
				Dublin 9,
				D09 TW14
	Area (m2): Description: County:	Area (m2): 10.7 Description: Access Road County: Dublin Address: Laneway surrounding numbers 277 to	Area (m2): 10.7 Description: Access Road County: Dublin Address: Laneway surrounding numbers 277 to	Area (m2): 10.7 Description: Access Road County: Dublin Address: Laneway surrounding numbers 277 to

## **Lands Being Temporarily Acquired**

Number on map	Quantity,	Description, and situation of land	Owners or Reputed Owners	Lessees or Reputed Lessees	Occupiers
deposited at NTA					
1108(2).2a (cont'd)	Area (Ha): Area (m2): Description: County: Address:	0.00107 10.7 Access Road Dublin Laneway surrounding numbers 277 to 301 Swords Road, Santry, Co. Dublin			Ms. Sheila White, Glenvale, 287 Swords Road, Dublin 9, D09T207  Samarpita Dutta, 293 Swords Road, Santry, Dublin 9, D09KW18  The Estate of Vera Brophy, c/o John Casey, South Winds, Dublin Road, Naas,

## **Lands Being Temporarily Acquired**

Number on		Description, and situation of land	Owners or Reputed Owners	Lessees or Reputed Lessees	Occupiers
map deposited at NTA					-
1109(2).2d	Area (Ha): Area (m2): Description: County: Address:	0.00215 21.5 House Garden Dublin 301 Swords Road, Dublin 9, D09EP84	Ms. Lynda Lawlor, 301 Swords Road, Dublin 9, D09EP84  The Estate of Vera Brophy, c/o John Casey, South Winds, Dublin Road, Naas, Co. Kildare	None	Owner(s)
1110(2).2d	Area (Ha): Area (m2): Description: County: Address:	0.00496 49.6 House Garden Dublin 299 Swords Road, Dublin 9, D09 C586	Fund Star Properties Ltd., 1 Terenure Place, Terenure, Dublin 6W	None	The Occupier, 299 Swords Road, Santry, Dublin 9, D09C586

## **Lands Being Temporarily Acquired**

Number on	Quantity,	Description, and situation of land	Owners or Reputed Owners	Lessees or Reputed Lessees	Occupiers
map deposited at NTA					
1111(2).2d	Area (Ha): Area (m2): Description: County: Address:	0.00619 61.9 House Garden Dublin 297 Swords Road, Dublin 9, D09 HD63	Ms. Roberta Tuck, 297 Swords Road, Dublin 9, D09 HD63	None	Owner(s)
1112(2).2d	Area (Ha): Area (m2): Description: County: Address:	0.00555 55.5 House Garden Dublin 295 Swords Road, Dublin 9, D09 TW14	Mr. Eoin Byrne and Ms. Nicola Moore, c/o Farrell McElwee Solicitors, 1 Maryborough Street, Graiguecullen, Carlow, R93 P4A9  Mr. Eoin Byrne, 295 Swords Road, Dublin 9, D09TW14	None	Owner(s)

# **Lands Being Temporarily Acquired**

Number on	Quantity,	Description, and situation of land	Owners or Reputed Owners	Lessees or Reputed Lessees	Occupiers
map					
deposited at					
NTA					
1112(2).2d	Area (Ha):	0.00555	Ms. Nicola Moore,		
(cont'd)	Area (m2):	55.5	295 Swords Road,		
	Description:	House Garden	Dublin 9,		
	County:	Dublin	D09TW14		
	Address:	295 Swords Road, Dublin 9, D09			
		TW14			
			Ms. Sharon Lynn,		
			295 Swords Road,		
			Dublin 9,		
			D09 TW14		
1112(2) 21		0.00550			
1113(2).2d	Area (Ha):	0.00659	Ankan Dutta,	None	Owner(s)
	Area (m2):	65.9	293 Swords Road,		
	Description:	House Garden	Santry,		
	County:	Dublin	Dublin 9,		
	Address:	293 Swords Road, Dublin 9, D09	D09KW18		
		KW18			

# **Lands Being Temporarily Acquired**

Number on map deposited at NTA	Quantity,	Description, and situation of land	Owners or Reputed Owners	Lessees or Reputed Lessees	Occupiers
1113(2).2d (cont'd)	Area (Ha): Area (m2): Description: County: Address:	0.00659 65.9 House Garden Dublin 293 Swords Road, Dublin 9, D09 KW18	Samarpita Dutta, 293 Swords Road, Santry, Dublin 9, D09KW18		
1114(2).2d	Area (Ha): Area (m2): Description: County: Address:	0.00645 64.5 House Garden Dublin 291 Swords Road, Dublin 9, D09K589	Mr. Robert J. Walsh, 291 Swords Road, Santry, Dublin 9, D09K589	None	Owner(s)
			The Estate of Vera Brophy, c/o John Casey, South Winds, Dublin Road, Naas, Co. Kildare		

## **Lands Being Temporarily Acquired**

Number on		Description, and situation of land	Owners or Reputed Owners	Lessees or Reputed Lessees	Occupiers
map deposited at NTA					-
1115(2).2d	Area (Ha): Area (m2): Description: County: Address:	0.00558 55.8 House Garden Dublin Saint Frances, 289 Swords Road, Dublin 9, D09YP59	Ms. Adrienne Ralph, Saint Frances, 289 Swords Road, Dublin 9, D09YP59  The Estate of Vera Brophy, c/o John Casey, South Winds, Dublin Road, Naas, Co. Kildare	None	Owner(s)
1116(2).2d	Area (Ha): Area (m2): Description: County: Address:	0.00542 54.2 House Garden Dublin Glenvale, 287 Swords Road, Dublin 9, D09T207	Ms. Brigid White, Glenvale, 287 Swords Road, Dublin 9, D09 T207	None	Owner(s)

## **Lands Being Temporarily Acquired**

Number on		Description, and situation of land	Owners or Reputed Owners	Lessees or Reputed Lessees	Occupiers
map deposited at NTA					_
1116(2).2d (cont'd)	Area (Ha): Area (m2): Description: County: Address:	0.00542 54.2 House Garden Dublin Glenvale, 287 Swords Road, Dublin 9, D09T207	Ms. Sheila White, Glenvale, 287 Swords Road, Dublin 9, D09T207  The Estate of Vera Brophy, c/o John Casey, South Winds, Dublin Road, Naas, Co. Kildare		
1117(2).2d	Area (Ha): Area (m2): Description: County: Address:	0.00648 64.8 House Garden Dublin Hillcrest', 285 Swords Road, Dublin 9, D09 E0A2	Mr. Joseph O'Doherty, Hillcrest', 285 Swords Road, Santry, Dublin 9, D09E0A2	None	Owner(s)

## **Lands Being Temporarily Acquired**

ea (m2): 6 escription: H bunty: C	0.00648 64.8 House Garden Dublin	Mr. Vincent O'Doherty, Hillcrest', 285 Swords Road,		
ea (m2): 6 escription: H bunty: C	54.8 House Garden	Hillcrest',		
ea (m2): 6 escription: H bunty: C	54.8 House Garden	Hillcrest',		
ea (m2): 6 escription: H bunty: C	54.8 House Garden	Hillcrest',		
escription: Hounty: D	House Garden	·		
ounty:		285 Swords Road,		
•	Dublin			
ldress: H		Santry,		
	Hillcrest', 285 Swords Road, Dublin	Dublin 9,		
9	9, D09 E0A2	D09E0A2		
ea (Ha): 0	0.00572	Mr. Edward Gallagher,	None	Owner(s)
rea (m2): 5	57.2	100 Chapin Avenue,		
escription: H	House Garden	Warwick,		
ounty:	Dublin	RI02889,		
ldress: 2	283 Swords Road, Dublin 9, D09	USA		
Y	YN81			
		Ms. Carmel Gallagher,		
		283 Swords Road,		
		Dublin 9,		
		D09 YN81		
ea esc oun	(Ha): ((m2): 5 tription: I tty: I tess: 2	(m2): 57.2 ription: House Garden Dublin	(Ha): 0.00572 Mr. Edward Gallagher, (m2): 57.2 100 Chapin Avenue, ription: House Garden Warwick, rity: Dublin 283 Swords Road, Dublin 9, D09 YN81  Ms. Carmel Gallagher, 283 Swords Road, Dublin 9,	(Ha): (m2): 57.2 Injution: House Garden Usess:  283 Swords Road, Dublin 9, D09 YN81  Mr. Edward Gallagher, 100 Chapin Avenue, Warwick, RI02889, USA  Ms. Carmel Gallagher, 283 Swords Road, Dublin 9,

## **Lands Being Temporarily Acquired**

Number on	Quantity,	Description, and situation of land	Owners or Reputed Owners	<b>Lessees or Reputed Lessees</b>	Occupiers
map deposited at NTA					
1118(2).2d (cont'd)	Area (Ha): Area (m2): Description: County: Address:	0.00572 57.2 House Garden Dublin 283 Swords Road, Dublin 9, D09 YN81	Ms. Pamela Gallagher, 49 Fortfield Park, Dublin 6W		
1119(2).2d	Area (Ha): Area (m2): Description: County: Address:	0.00514 51.4 House Garden Dublin 281 Swords Road, Dublin 9, D09R5C6	The Estate of Vera Brophy, c/o John Casey, South Winds, Dublin Road, Naas, Co. Kildare	None	Mr. Brendan Hawkins, 281 Swords Road, Santry, Dublin 9, D09R5C6
1120(2).2d	Area (Ha): Area (m2): Description: County: Address:	0.00585 58.5 House Garden Dublin 279 Swords Road, Dublin 9, D09 W102	Ms. Daniela Cintra Fonseca, 279 Swords Road, Dublin 9, D09 W102	None	Owner(s)

## **Lands Being Temporarily Acquired**

Number on	Quantity,	Description, and situation of land	Owners or Reputed Owners	Lessees or Reputed Lessees	Occupiers
map					
deposited at					
NTA					
1121(3).2d	Area (Ha):	0.00530	The Estate of Vera Brophy,	L.C. Transport,	Lessee(s)
	Area (m2):	53.0	c/o John Casey,	C/o Louis Cottell,	
	Description:	House Garden	South Winds,	56 Shanboley Road,	
	County:	Dublin	Dublin Road,	Beaumont,	
	Address:	277 Swords Road, Dublin 9,	Naas,	Dublin 9,	
		D09FN32	Co. Kildare	D09VR72	
				Mr. Louis Cottell,	
				277 Swords Road,	
				Dublin 9,	
				D09FN32	
				Ms. Jennifer Cottell,	
				277 Swords Road,	
				Dublin 9,	
				D09FN32	

## **Lands Being Temporarily Acquired**

Number on	Quantity,	Description, and situation of land	Owners or Reputed Owners	Lessees or Reputed Lessees	Occupiers
map					
deposited at					
NTA					
1122(2).2d	Area (Ha):	0.00237	Mr. John Nevin,	None	Owner(s)
	Area (m2):	23.7	269 Swords Road,		
	Description:	House Garden	Dublin 9,		
	County:	Dublin	D09 P466		
	Address:	269 Swords Road, Dublin 9, D09			
		P466			
			Mrs. Ann Nevin,		Forrest Floors,
			269 Swords Road,		269 Swords Road,
			Dublin 9,		Dublin 9,
			D09 P466		D09Y7P2
					Owner/ Occupier,
					269A Swords Road,
					Dublin 9,
					D09ND68

# **Lands Being Temporarily Acquired**

Number on	Quantity,	Description, and situation of land	Owners or Reputed Owners	Lessees or Reputed Lessees	Occupiers
map					
deposited at					
NTA					
1123(2).2d	Area (Ha):	0.00281	Mr. Kenneth Gavin,	None	Owner(s)
	Area (m2):	28.1	267 Swords Road,		
	Description:	House Garden	Dublin 9,		
	County:	Dublin	D09 TD74		
	Address:	267 Swords Road, Dublin 9, D09			
		TD74			
			Mrs. Maeve Gavin,		
			267 Swords Road,		
			Dublin 9,		
			D09 TD74		
1124(2) 24	A man (IIa).	0.00276	Ma Liana MaDrianta	Ma Duanda Camaiahaal	I(-)
1124(2).2d	Area (Ha):	0.00276	Mr. Liam McBrierty,	Ms. Brenda Carmichael,	Lessee(s)
	Area (m2):	27.6	c/o Hayes McGrath LLP	265 Swords Road,	
	Description:	House Garden	Solicitors,	Dublin 9,	
	County:	Dublin	91 Baggot Street Lower,	D09HF40	
	Address:	265 Swords Road, Dublin 9, D09	Dublin 2,		
		HF40	D02YR53		

# **Lands Being Temporarily Acquired**

Number on	Quantity,	Description, and situation of land	Owners or Reputed Owners	<b>Lessees or Reputed Lessees</b>	Occupiers
map					
deposited at					
NTA					
1124(2).2d	Area (Ha):	0.00276	Ms. Irene Wynne,	Ms. Julia Carmichael,	
(cont'd)	Area (m2):	27.6	c/o Maguire McErlean & Co.	265 Swords Road,	
	Description:	House Garden	Solicitors,	Dublin 9,	
	County:	Dublin	78/80 Drumcondra Road Upper,	D09 HF40	
	Address:	265 Swords Road, Dublin 9, D09	Dublin 9,		
		HF40	D09V802		
			Ms. Niamh McBrierty, c/o Hayes McGrath LLP		
			Solicitors,		
			91 Baggot Street Lower,		
			Dublin 2,		
			D02YR53		
			Whitehall Estates Ltd.		
			(Dissolved Company),		
			c/o Minister for Public		
			Expenditure & Reform,		
			c/o Nelius Lynch/ Philip Byrne,		
			Office of Public Works,		
			Jonathan Swift Street,		
			Trim,		
			Co. Meath,		
			C15 NX36		

## **Lands Being Temporarily Acquired**

Number on	Quantity,	Description, and situation of land	Owners or Reputed Owners	Lessees or Reputed Lessees	Occupiers
map deposited at NTA					
1125(2).2d	Area (Ha): Area (m2): Description: County: Address:	0.00279 27.9 House Garden Dublin 263 Swords Road, Dublin 9, D09 W920	Mr. Liam McBrierty, c/o Hayes McGrath LLP Solicitors, 91 Baggot Street Lower, Dublin 2, D02YR53  Ms. Irene Wynne, c/o Maguire McErlean & Co. Solicitors, 78/80 Drumcondra Road Upper, Dublin 9, D09V802  Ms. Niamh McBrierty, c/o Hayes McGrath LLP Solicitors, 91 Baggot Street Lower, Dublin 2, D02YR53	Mr. Mark Walsh, 263 Swords Road, Dublin 9, D09 W920  Ms. Ciara Doyle, 263 Swords Road, Dublin 9, D09 W920	Lessee(s)

# **Lands Being Temporarily Acquired**

Number on		Description, and situation of land	Owners or Reputed Owners	Lessees or Reputed Lessees	
map					
deposited at NTA					
1125(2).2d (cont'd)	Area (Ha): Area (m2): Description: County: Address:	0.00279 27.9 House Garden Dublin 263 Swords Road, Dublin 9, D09 W920	Whitehall Estates Ltd. (Dissolved Company), c/o Minister for Public Expenditure & Reform, c/o Nelius Lynch/ Philip Byrne, Office of Public Works, Jonathan Swift Street, Trim,		
1126(2).2d	Area (Ha): Area (m2): Description: County:	0.00268 26.8 House Garden Dublin	Co. Meath, C15 NX36  Ms. Margaret Emmett, 261 Swords Road, Dublin 9, D09 F838	None	Owner(s)
1127(2).2d	Address:  Area (Ha): Area (m2): Description: County: Address:	261 Swords Road, Dublin 9, D09 F838  0.00271 27.1 House Garden Dublin 259 Swords Road, Dublin 9, D09 F226	Mr. Perry Kalk, 259 Swords Road, Dublin 9, D09F226	None	Owner(s)

## **Lands Being Temporarily Acquired**

Number on	Quantity,	Description, and situation of land	Owners or Reputed Owners	Lessees or Reputed Lessees	Occupiers
map deposited at NTA					
1127(2).2d	Area (Ha):	0.00271	Mrs. Ann Purtill Kalk,		
(cont'd)	Area (m2):	27.1	259 Swords Road,		
	Description:	House Garden	Dublin 9,		
	County:	Dublin	D09F226		
	Address:	259 Swords Road, Dublin 9, D09			
		F226			
			The Estate of Ann Marie Purtill, c/o Martin Purtill, 259 Swords Road, Dublin 9, D09 F226		
1128(2).2d	Area (Ha): Area (m2):	0.00285 28.5	Arav's Lodge Limited, 26 Claremont Court,	None	Owner(s)
	Description:	House Garden	Dublin 11,		
	County:	Dublin	D11 V8C5		
	Address:	Carrenree, 257 Swords Road, Dublin 9, D09 K854			

# **Lands Being Temporarily Acquired**

Number on	Quantity,	Description, and situation of land	Owners or Reputed Owners	Lessees or Reputed Lessees	Occupiers
map deposited at NTA					
1128(2).2d (cont'd)	Area (Ha): Area (m2): Description: County: Address:	0.00285 28.5 House Garden Dublin Carrenree, 257 Swords Road, Dublin 9, D09 K854			Mr. Conor McMahon, Carrenree, 257 Swords Road, Dublin 9, D09 K854
1129(2).2d	Area (Ha): Area (m2): Description: County: Address:	0.00510 51.0 House Garden Dublin 304 Swords Road, Dublin 9, D09 A2C3	Ms. Melissa Rooney, 304 Swords Road, Dublin 9, D09A2C3	None	Owner(s)
1130(2).2a	Area (Ha): Area (m2): Description: County: Address:	0.00173 17.3 Access Road Dublin Laneway between 302 & 304, Swords Road, Santry, Co. Dublin	Mr. John Lawrence, Springhill, Killiney, Co. Dublin	None	Dublin City Council, Civic Offices, Wood Quay, Dublin 8, D08 RF3F

## **Lands Being Temporarily Acquired**

Number on	Quantity,	Description, and situation of land	Owners or Reputed Owners	Lessees or Reputed Lessees	Occupiers
map deposited at NTA					
1131(2).2d	Area (Ha): Area (m2): Description: County: Address:	0.00440 44.0 House Garden Dublin 302 Swords Road, Dublin 9, D09Y042	Mr. Barry Lyons, Barry Lyons Solicitors, Crescent Hall, Mount Street Crescent, Dublin 2, D02YF20  Mr. Graham Kenny, Kenny Estates, 57 Fitzwilliam Square, Dublin 2, D02CP02  The Estate of Evelyn James, c/o Karl James & Olwyn James, c/o Sean Costello Solicitors, Haliday House, 32 Arran Quay, Dublin 7	Mr. Mark Kelly, 302 Swords Road, Dublin 9, D09Y042	Lessee(s)

# **Lands Being Temporarily Acquired**

Number on map deposited at NTA	Quantity,	Description, and situation of land	Owners or Reputed Owners	Lessees or Reputed Lessees	Occupiers
1132(2).2d	Area (Ha): Area (m2): Description: County: Address:	0.00435 43.5 House Garden Dublin 300 Swords Road, Dublin 9, D09 TH61	Ms. Kathleen McKee, 300 Swords Road, Dublin 9, D09 TH61	None	Owner(s)
1133(2).2d	Area (Ha): Area (m2): Description: County: Address:	0.00428 42.8 House Garden Dublin 298 Swords Road, Dublin 9, D09H267	Lesley Henderson, 298 Swords Road, Dublin 9, D09H267	None	Owner(s)
			Mr. Barry Lyons, Barry Lyons Solicitors, Crescent Hall, Mount Street Crescent, Dublin 2, D02YF20		

# **Lands Being Temporarily Acquired**

Number on	Quantity,	Description, and situation of land	Owners or Reputed Owners	<b>Lessees or Reputed Lessees</b>	Occupiers
map					
deposited at					
NTA		I a aa taa	+		
1133(2).2d	Area (Ha):	0.00428	Mr. Graham Kenny,		
(cont'd)	Area (m2):	42.8	Kenny Estates,		
	Description:	House Garden	57 Fitzwilliam Square,		
	County:	Dublin	Dublin 2,		
	Address:	298 Swords Road, Dublin 9,	D02CP02		
		D09H267			
1134(2).2d	Area (Ha):	0.00492	The Estate of Bernadette	None	Owner(s)
	Area (m2):	49.2	Forman,		
	Description:	House Garden	296 Swords Road,		
	County:	Dublin	Dublin 9,		
	Address:	296 Swords Road, Dublin 9, D09	D09 CK30		
		CK30			
					Owner/ Occupier,
					296 Swords Road,
					Dublin 9,
					D09CK30

## **Lands Being Temporarily Acquired**

Number on	Quantity,	Description, and situation of land	Owners or Reputed Owners	Lessees or Reputed Lessees	Occupiers
map deposited at NTA					
1135(2).2d	Area (Ha): Area (m2): Description: County: Address:	0.00030 3.0 House Garden Dublin 282 Swords Road, Dublin 9, D09 DY26	Ms. Philomena Mooney, 282 Swords Road, Dublin 9, D09 DY26	None	Owner(s)  Ms. Marie Ralph, 280 Swords Road, Santry, Dublin 9, D09PX95
1136(2).2d	Area (Ha): Area (m2): Description: County: Address:	0.00285 28.5 House Garden Dublin 280 Swords Road, Dublin 9, D09PX95	Ground Rent Assurances Limited, 26 Fitzwilliam Street Upper, Dublin 2, D02CT89	None	Owner(s)

# **Lands Being Temporarily Acquired**

Number on	Quantity,	Description, and situation of land	Owners or Reputed Owners	Lessees or Reputed Lessees	Occupiers
map deposited at NTA					
1136(2).2d (cont'd)	Area (Ha): Area (m2):	0.00285 28.5	Ms. Marie Ralph, 280 Swords Road,		
	Description: County: Address:	House Garden Dublin 280 Swords Road, Dublin 9, D09PX95	Santry, Dublin 9, D09PX95		
1137(2).2d	Area (Ha): Area (m2): Description: County: Address:	0.00165 16.5 House Garden Dublin 278 Swords Road, Dublin 9, D09H671	Ground Rent Assurances Limited, 26 Fitzwilliam Street Upper, Dublin 2, D02CT89  Mr. David Farnan, 278 Swords Road,	None	Owner(s)
			Santry, Dublin 9, D09H671		

## **Lands Being Temporarily Acquired**

Quantity,	Description, and situation of land	Owners or Reputed Owners	<b>Lessees or Reputed Lessees</b>	Occupiers
Area (Ha):			None	Owner(s)
Area (m2):	7.2	276 Swords Road,		
Description:	House Garden	Dublin 9,		
County:	Dublin	D09RK82		
Address:	276 Swords Road, Dublin 9,			
	D09RK82			
		Ms. Audrey Dean,		
		276 Swords Road,		
		Dublin 9,		
		D09RK82		
Area (Ha):	0.00175	Mr. Neil Sorahan,	None	Owner(s)
Area (m2):	17.5	Shelmalier,		
Description:	House Garden	4 Windgate Road,		
County:	Dublin	Howth,		
Address:	270 Swords Road, Dublin 9, D09	Dublin 13,		
	·	*		
	Area (Ha): Area (m2): Description: County: Address:  Area (Ha): Area (m2): Description: County:	Area (Ha): Area (m2): Description: County: Address:  Area (Ha): Area (Ha): Dublin 276 Swords Road, Dublin 9, D09RK82   Area (Ha): Area (m2): Description: County: Description: County: Dublin Dublin	Area (Ha): Area (m2): Description: County: Address:  Area (Ha): Dospress:  Area (Ha): Address:  Area (Ha): Dospress:  Area (Ha): Dospress:  Area (Ha): Area (Ma): Dospress:  Area (Ma): Dospress: Area (Ma): Dospress: Description: Area (Ma): Dospress: Description: Dospress: Description: Dospress: D	Area (Ha):

## **Lands Being Temporarily Acquired**

Number on	Quantity,	Description, and situation of land	Owners or Reputed Owners	Lessees or Reputed Lessees	Occupiers
map deposited at NTA					
1139(2).2d (cont'd)	Area (Ha): Area (m2): Description: County: Address:	0.00175 17.5 House Garden Dublin 270 Swords Road, Dublin 9, D09 VX28			The Occupier, 270 Swords Road, Dublin 9, D09VX28
1140(2).2d	Area (Ha): Area (m2): Description: County: Address:	0.00172 17.2 House Garden Dublin 268 Swords Road, Dublin 9, D09AP98	Daniela Sorahan, 268 Swords Road, Dublin 9, D09AP98	None	Owner(s)
1141(2).2d	Area (Ha): Area (m2): Description: County: Address:	0.00184 18.4 House Garden Dublin 266 Swords Road, Dublin 9, D09 WP99	Mrs. Mary Gerrard, 266 Swords Road, Dublin 9, D09 WP99	None	Owner(s)

# **Lands Being Temporarily Acquired**

Number on map deposited at	Quantity,	Description, and situation of land	Owners or Reputed Owners	Lessees or Reputed Lessees	Occupiers
NTA					
1142(2).2d	Area (Ha): Area (m2): Description: County: Address:	0.00184 18.4 House Garden Dublin 264 Swords Road, Dublin 9, D09 AX09	Mr. Nicholas Keegan, 264 Swords Road, Dublin 9, D09 AX09	None	Owner(s)
1143(2).2d	Area (Ha): Area (m2): Description: County: Address:	0.00169 16.9 House Garden Dublin 262 Swords Road, Dublin 9, D09 RV04	Mr. Ciarán Goggin, 262 Swords Road, Dublin 9, D09 RV04  Ms. Grainne O'Connor, 262 Swords Road, Dublin 9, D09 RV04	None	Owner(s)

## **Lands Being Temporarily Acquired**

Number on	Quantity,	Description, and situation of land	Owners or Reputed Owners	Lessees or Reputed Lessees	Occupiers
map deposited at NTA					
1144(2).2d	Area (Ha): Area (m2): Description: County: Address:	0.00171 17.1 House Garden Dublin 260 Swords Road, Dublin 9, D09T183	Ground Rent Assurances Limited, 26 Fitzwilliam Street Upper, Dublin 2, D02CT89  Ms. Phil Clarke, 260 Swords Road, Dublin 9, D09T183	None	Owner(s)
1145(2).2d	Area (Ha): Area (m2): Description: County: Address:	0.00242 24.2 House Garden Dublin 258 & 258a Swords Road, Dublin 9	Ground Rent Assurances Limited, 26 Fitzwilliam Street Upper, Dublin 2, D02CT89	None	Owner(s)

# **Lands Being Temporarily Acquired**

Number on	Quantity,	Description, and situation of land	Owners or Reputed Owners	<b>Lessees or Reputed Lessees</b>	Occupiers
map					
deposited at					
NTA					
1145(2).2d	Area (Ha):	0.00242	Ms. Finola Fields,		The Occupier,
(cont'd)	Area (m2):	24.2	258 Swords Road,		258a Swords Road,
	Description:	House Garden	Dublin 9,		Santry,
	County:	Dublin	D09V621		Dublin 9,
	Address:	258 & 258a Swords Road, Dublin 9			D09Y193
1146(2).2a	Area (Ha):	0.00097	Ms. Anne Doyle,	None	Owner(s)
	Area (m2):	9.7			
	Description:	Access Road			
	County:	Dublin			
	Address:	Laneway adjacent to 256, Swords			
		Road, Santry, Co. Dublin			
		-			
					Dublin City Council,
					Civic Offices,
					Wood Quay,
					Dublin 8,
					D08 RF3F

# **Lands Being Temporarily Acquired**

Number on		Description, and situation of land	Owners or Reputed Owners	Lessees or Reputed Lessees	Occupiers
map deposited at NTA					
1146(2).2a (cont'd)	Area (Ha): Area (m2): Description: County: Address:	0.00097 9.7 Access Road Dublin Laneway adjacent to 256, Swords Road, Santry, Co. Dublin			St. Canice's Public Utility Society Limited, c/o Minister for Public Expenditure and Reform, c/o Nelius Lynch/Philip Byrne, Office of Public Works, Jonathan Swift Street, Trim, Co. Meath, C15 NX36
1147(2).2c	Area (Ha): Area (m2): Description: County: Address:	0.00478 47.8 Commercial Dublin 256 Swords Road, Dublin 9, D09 RX73	Ms. Anne Doyle,	None	No. 256 Sword Road Holistic Therapy Centre, 256 Swords Road, Dublin 9, D09RX73

## **Lands Being Temporarily Acquired**

Number on	Quantity,	Description, and situation of land	Owners or Reputed Owners	Lessees or Reputed Lessees	Occupiers
map					
deposited at					
NTA					
1148(2).2c	Area (Ha):	0.00278	Mr. Eamonn Reilly,	L&X Orchid Limited,	Studio 254,
	Area (m2):	27.8	19 River Valley,	254 Swords Road,	Hair & Beauty Salon,
	Description:	Commercial	Swords,	Santry,	254 Swords Road,
	County:	Dublin	Co. Dublin	Dublin 9,	Santry,
	Address:	Hair Nail & Beauty Salon, 254		D09F761	Dublin 9,
		Swords Road, Dublin 9, D09F761			D09F761
			Mr. Paddy Reilly,		
			11 Westlawn,		
			Wilton,		
			Cork		
			Ms. Martina Fallon,		
			73 Lorcan Drive,		
			Santry,		
			Dublin 9		

# **Lands Being Temporarily Acquired**

Number on	Quantity	Description, and situation of land	Owners or Reputed Owners	Lessees or Reputed Lessees	Occupiers
map	Quantity,	Description, and situation of land	Owners of Reputed Owners	Lessees of Reputed Lessees	Occupiers
deposited at					
_					
NTA 1149(2).2c	Area (Ha): Area (m2): Description: County: Address:	0.00391 39.1 Commercial Dublin 252 Swords Road, Dublin 9, D09T1F8	Ground Rent Assurances Limited, 26 Fitzwilliam Street Upper, Dublin 2, D02CT89  Mr. John McMonagle, 252 Swords Road, Santry, Dublin 9, D09T1F8	None	Keogh's Dental Laboratory, 252 Swords Road, Santry, Dublin 9, D09T1F8  Roche Blinds & Curtains, 252 Swords Road, Santry, Dublin 9, D09T1F8  The Occupier, Rear Ground Floor Flat, 252 Swords Road, Santry, Dublin 9,

## **Lands Being Temporarily Acquired**

Number on		Description, and situation of land	Owners or Reputed Owners	Lessees or Reputed Lessees	Occupiers
map deposited at NTA					-
1150(2).2i	Area (Ha): Area (m2): Description: County: Address:	0.00277 27.7 Community Dublin 250 Swords Road, Dublin 9, D09E735	Ground Rent Assurances Limited, 26 Fitzwilliam Street Upper, Dublin 2, D02CT89	None	Owner(s)  Swords Road Medical Practice, c/o Doctor Dermot J. Halpin, 250 Swords Road, Dublin 9, D09E735
1151(2).2i	Area (Ha): Area (m2): Description: County: Address:	0.00356 35.6 Community Dublin Planted area at service entrance to OMNI, Swords Road, Santry, Dublin 9	Ambasaid Ltd, Goodbody Stockbrokers, Ballsbridge Park, Ballsbridge, Dublin 4	None	Owner(s)

## **Lands Being Temporarily Acquired**

Number on	Quantity,	Description, and situation of land	Owners or Reputed Owners	Lessees or Reputed Lessees	Occupiers
map deposited at NTA					
1151(2).2i	Area (Ha):	0.00356	Mr. Brian McKeon,		Gas Networks Ireland,
(cont'd)	Area (m2):	35.6	The Pavilion,		Gas Works Road,
	Description:	Community	276 Howth Road,		Cork,
	County:	Dublin	Killester,		Co. Cork,
	Address:	Planted area at service entrance to OMNI, Swords Road, Santry, Dublin 9	Dublin 5		T12RX96
			Mr. John McKeon,		
			The Pavilion,		
			276 Howth Road,		
			Killester, Dublin 5		
			Ms. Niamh McKeon,		
			The Pavilion,		
			276 Howth Road,		
			Killester,		
			Dublin 5		

## **Lands Being Temporarily Acquired**

Number on		Description, and situation of land	Owners or Reputed Owners	Lessees or Reputed Lessees	Occupiers
map deposited at					
NTA					
1152(3).2i	Area (Ha): Area (m2): Description: County: Address:	0.00824 82.4 Community Dublin Land to east side of R132 Swords Road, Santry Villas, Swords Road, Santry, Dublin 9	Dublin City Council, Civic Offices, Wood Quay, Dublin 8, D08 RF3F	None	Owner(s)  Electricity Supply Board, ESB Head Office, 27 Fitzwilliam Street Lower, Dublin 2, D02KT92
1152(4).2i	Area (Ha): Area (m2): Description: County: Address:	0.04463 446.3 Community Dublin Land to east side of R132 Swords Road, Santry Villas, Swords Road, Santry, Dublin 9	Dublin City Council, Civic Offices, Wood Quay, Dublin 8, D08 RF3F	None	Owner(s)

## **Lands Being Temporarily Acquired**

Number on	Quantity,	Description, and situation of land	Owners or Reputed Owners	<b>Lessees or Reputed Lessees</b>	Occupiers
map deposited at NTA					
1152(4).2i (cont'd)	Area (Ha): Area (m2): Description: County: Address:	0.04463 446.3 Community Dublin Land to east side of R132 Swords Road, Santry Villas, Swords Road, Santry, Dublin 9			Electricity Supply Board, ESB Head Office, 27 Fitzwilliam Street Lower, Dublin 2, D02KT92
1152(6).2i	Area (Ha): Area (m2): Description: County: Address:	0.00879 87.9 Community Dublin Green area along Drumcondra Road Lower, Dublin 9	Dublin City Council, Civic Offices, Wood Quay, Dublin 8, D08 RF3F	None	Owner(s)  Electricity Supply Board, ESB Head Office, 27 Fitzwilliam Street Lower, Dublin 2, D02KT92

## **Lands Being Temporarily Acquired**

Number on	Quantity,	Description, and situation of land	Owners or Reputed Owners	Lessees or Reputed Lessees	Occupiers
map deposited at NTA					
1152(8).2i	Area (Ha): Area (m2): Description: County: Address:	0.00397 39.7 Community Dublin Green area along Drumcondra Road Lower, Dublin 9	Dublin City Council, Civic Offices, Wood Quay, Dublin 8, D08 RF3F	None	Owner(s)  Electricity Supply Board, ESB Head Office, 27 Fitzwilliam Street Lower, Dublin 2, D02KT92
1153(2).2c	Area (Ha): Area (m2): Description: County: Address:	0.01753 175.3 Commercial Dublin Airvista Office Park, Santry, Co. Dublin	MKN Investments Limited, Unit 18/19, The Seapoint Building, 44/45 Clontarf Road, Dublin 3, D03XD77	None	Owner(s)

# **Lands Being Temporarily Acquired**

Number on	Quantity,	Description, and situation of land	Owners or Reputed Owners	Lessees or Reputed Lessees	Occupiers
map deposited at NTA					
1153(2).2c (cont'd)	Area (Ha): Area (m2): Description: County: Address:	0.01753 175.3 Commercial Dublin Airvista Office Park, Santry, Co. Dublin	Poppyhill Limited, 5th Floor, Embassy House, Herbert Park Lane, Ballsbridge, Dublin 4, D04 H6Y0		
1154(2).2c	Area (Ha): Area (m2): Description: County: Address:	0.00750 75.0 Commercial Dublin Trade Electric Group / Barber Shop, Swords Road, Santry, Dublin 9	Davy Property Holdings Unlimited Company, Davy House, 48/49 Dawson Street, Dublin 2, D02 PY05  Piet Properties Limited (Dissolved Company), c/o The Minister for Public Expenditure and Reform, c/o Nelius Lynch/Philip Byrne, Office of Public Works, Jonathan Swift Street, Trim, Co. Meath C15NX36	None	Owner(s)  Daughters Of Charity Child And Family Services CLG, 1st Floor Swords Road, Dublin 9, D09VF9F

# **Lands Being Temporarily Acquired**

Number on	Quantity,	Description, and situation of land	Owners or Reputed Owners	Lessees or Reputed Lessees	Occupiers
map deposited at NTA					
1154(2).2c (cont'd)	Area (Ha): Area (m2): Description: County: Address:	0.00750 75.0 Commercial Dublin Trade Electric Group / Barber Shop, Swords Road, Santry, Dublin 9	Trade Electric (Dublin) Limited, c/o Fergal Costelloe, Trade Electric Limerick Limited, Lower Gerald Griffin Street, Limerick, V94 X088		Daughters Of Charity Child And Family Services CLG, c/o Kim Jong/AKM Design, Unit 6, Kingswood Business Centre, 4075 Kingswood Road, Citywest Business Campus, Dublin 24 D24A068  Santry Barbers, c/o Philip Carbery, T O'Reilly Building, Swords Road, Dublin 9, D09VF9F
1162(2).2i	Area (Ha): Area (m2): Description: County: Address:	0.00899 89.9 Community Dublin Green Verge at South Eastern Junction of Swords Road and Coolock Lane, Dublin 9	Fingal County Council, County Hall, Main Street, Swords, Co. Dublin, K67 X8Y2	None	Owner(s)

## **Lands Being Temporarily Acquired**

Number on		Description, and situation of land	Owners or Reputed Owners	Lessees or Reputed Lessees	Occupiers
map deposited at NTA				-	-
1162(2).2i (cont'd)	Area (Ha): Area (m2): Description: County: Address:	0.00899 89.9 Community Dublin Green Verge at South Eastern Junction of Swords Road and Coolock Lane, Dublin 9			Dublin City Council, Civic Offices, Wood Quay, Dublin 8, D08 RF3F  Electricity Supply Board, ESB Head Office, 27 Fitzwilliam Street Lower, Dublin 2, D02KT92
1163(2).2c	Area (Ha): Area (m2): Description: County: Address:	0.02150 215.0 Commercial Dublin Green Verge at South Western Junction of Swords Road and Santry Avenue, Dublin 9	Dwyer Nolan Developments Ltd., Stonebridge House, Stonebridge Close, Dublin 18, D18T6H0	None	Dublin City Council, Civic Offices, Wood Quay, Dublin 8, D08 RF3F

# **Lands Being Temporarily Acquired**

Number on	Quantity,	Description, and situation of land	Owners or Reputed Owners	Lessees or Reputed Lessees	Occupiers
map deposited at NTA					
1163(2).2c (cont'd)	Area (Ha): Area (m2): Description: County: Address:	0.02150 215.0 Commercial Dublin Green Verge at South Western Junction of Swords Road and Santry Avenue, Dublin 9			Eircom Limited, Eir Network Management Centre, 2022 Bianconi Avenue, Citywest Business Campus, Dublin 24, D24HX03  Electricity Supply Board, ESB Head Office, 27 Fitzwilliam Street Lower, Dublin 2, D02KT92
1164(1).2i	Area (Ha): Area (m2): Description: County: Address:	0.01060 106.0 Community Dublin Entrance to Santry Place Apartments, Santry, Dublin 9	Roeday (Dublin) Limited (Dissolved Company), c/o Minister for Public Expenditure & Reform, c/o Nelius Lynch/Philip Byrne, Office of Public Works, Jonathan Swift Street, Trim, Co. Meath C15NX36	None	Owner(s)

# **Lands Being Temporarily Acquired**

Number on		Description, and situation of land	Owners or Reputed Owners	Lessees or Reputed Lessees	Occupiers
map deposited at NTA					
1164(1).2i (cont'd)	Area (Ha): Area (m2): Description: County: Address:	0.01060 106.0 Community Dublin Entrance to Santry Place Apartments, Santry, Dublin 9	Zoltorn Limited, Stonebridge House, Stonebridge Close, Shankill, Co. Dublin, D18 T6H0		Dublin City Council, Civic Offices, Wood Quay, Dublin 8, D08 RF3F  Santry Place Management CLG, Stonebridge House, Stonebridge Close, Dublin 18, D18T6H0
1165(2).2i	Area (Ha): Area (m2): Description: County: Address:	0.04423 442.3 Community Dublin Grass verge adjacent to Santry Place, Swords Road, Santry, Dublin 9	Roeday (Dublin) Limited (Dissolved Company), c/o Minister for Public Expenditure & Reform, c/o Nelius Lynch/Philip Byrne, Office of Public Works, Jonathan Swift Street, Trim, Co. Meath C15NX36	None	Owner(s)

# **Lands Being Temporarily Acquired**

Number on		Description, and situation of land	Owners or Reputed Owners	Lessees or Reputed Lessees	Occupiers
map	Quantity,	Description, and situation of fand	Owners of Reputed Owners	Lessees of Reputeu Lessees	Occupiers
deposited at					
NTA					
1165(2).2i	Area (Ha):	0.04423			Dublin City Council,
(cont'd)	` '	442.3			Civic Offices,
(cont a)	Area (m2):				·
	Description:	Community			Wood Quay,
	County:	Dublin			Dublin 8,
	Address:	Grass verge adjacent to Santry Place,			D08 RF3F
		Swords Road, Santry, Dublin 9			
					Eircom Limited,
					Eir Network Management
					Centre,
					2022 Bianconi Avenue,
					Citywest Business Campus,
					Dublin 24,
					D24HX03
					Electricity Supply Board,
					ESB Head Office,
					27 Fitzwilliam Street Lower,
					Dublin 2,
					D02KT92

## **Lands Being Temporarily Acquired**

Number on map deposited at	Quantity,	Description, and situation of land	Owners or Reputed Owners	Lessees or Reputed Lessees	Occupiers
NTA 1165(2).2i (cont'd)	Area (Ha): Area (m2): Description: County: Address:	0.04423 442.3 Community Dublin Grass verge adjacent to Santry Place, Swords Road, Santry, Dublin 9			Santry Place Management CLG, Stonebridge House, Stonebridge Close, Dublin 18, D18T6H0
1166(1).2c	Area (Ha): Area (m2): Description: County: Address:	0.00111 11.1 Commercial Dublin Portion of Storage Yard at Chadwicks, Swords Road/Santry Avenue, Dublin 9	Dwyer Nolan Developments Ltd., Stonebridge House, Stonebridge Close, Dublin 18, D18T6H0	None	Chadwicks Group Limited, Grafton Group PLC, Heron House, Corrig Road, Sandyford Industrial Estate, Dublin 18, D18 Y2X6
1167(2).2h	Area (Ha): Area (m2): Description: County: Address:	0.08744 874.4 Zoned Dublin Whitehall Church Car Park, Collins Avenue, Whitehall, Dublin 9	Dublin City Council, Civic Offices, Wood Quay, Dublin 8, D08 RF3F	None	Owner(s)

# **Lands Being Temporarily Acquired**

Quantity.	Description, and situation of land	Owners or Reputed Owners	Lessees or Reputed Lessees	Occupiers
Quantity,	Description, and situation of land	owners of Reputed Owners	Lessees of Reputed Lessees	Occupiers
Area (Ha):	0.08744	St. Laurence O'Toole Diocesan		
` ′				
-		*		
riddiess.				
	Tivenae, wintenan, Buomi	B0) 11102		
Area (Ha):	0.32364	Dublin City Council,	None	Owner(s)
Area (m2):	3236.4	Civic Offices,		
Description:	Zoned	Wood Quay,		
County:	Dublin	Dublin 8,		
Address:	Site at junction of Collins Avenue	D08 RF3F		
	and R132 Swords Road, Whitehall,			
	Dublin 9			
				EW Property Ltd.,
				Station Mews,
				Lindsay Grove,
				Dublin 9,
				D09 W8W8
	Area (Ha): Area (m2): Description: County: Address:  Area (Ha): Area (m2): Description: County:	Area (m2): 874.4 Description: Zoned County: Dublin Whitehall Church Car Park, Collins Avenue, Whitehall, Dublin 9  Area (Ha): 0.32364 Area (m2): 3236.4 Description: Zoned County: Dublin Address: Site at junction of Collins Avenue and R132 Swords Road, Whitehall,	Area (Ha): Area (m2): Description: County: Address: Whitehall Church Car Park, Collins Avenue, Whitehall, Dublin 9  Area (Ha): Area (m2): Doublin Area (Ha): Area (m2): Description: County: Area (m2): Description: County: Description: Description: Description: County: Description: Description: Description: County: Dublin Site at junction of Collins Avenue and R132 Swords Road, Whitehall,  St. Laurence O'Toole Diocesan Trust, Archbishop's House, Drumcondra Road Lower, Dublin 9, Dublin 9, Dublin City Council, Civic Offices, Wood Quay, Dublin 8, Dublin 8, Dublin 8, Dublin 8, Doublin 8, Doubl	Area (Ha): Area (m2): Description: County: Address:  Area (Ha): Doublin Avenue, Whitehall, Dublin 9  Area (m2): Doublin City Council, Area (m2): Description: County: Address: Dublin City Council, Civic Offices, Wood Quay, Dublin 8, Dublin 8, Address: Site at junction of Collins Avenue and R132 Swords Road, Whitehall,  St. Laurence O'Toole Diocesan Trust, Archbishop's House, Drumcondra Road Lower, Dublin 9, Dublin 9, Dublin 9, Dublin City Council, Civic Offices, Wood Quay, Dublin 8, Dublin 8, Dublin 8, Dublin 8, Dobrea RF3F

# **Lands Being Temporarily Acquired**

Number on		Description, and situation of land	Owners or Reputed Owners	Lessees or Reputed Lessees	Occupiers
	Quantity,	Description, and situation of fand	Owners of Reputed Owners	Lessees of Reputed Lessees	Occupiers
map					
deposited at NTA					
	A (II.)	0.05204	EW Donner Ltd	None	0()
1169(2).2h	Area (Ha):	0.05304	EW Property Ltd.,	None	Owner(s)
	Area (m2):	530.4	Station Mews,		
	Description:	Zoned	Lindsay Grove,		
	County:	Dublin	Dublin 9,		
	Address:	Development site at junction of	D09 W8W8		
		Collins Avenue and R132 Swords			
		Road, Whitehall, Dublin 9			
1170(1).2i	Area (Ha):	0.00945	City of Dublin Education and	None	Owner(s)
	Area (m2):	94.5	Training Board,		
	Description:	Community	CDETB Administrative Offices,		
	County:	Dublin	Town Hall,		
	Address:	Clonturk Community College,	1-3 Merrion Road,		
	114410551	Swords Road, Dublin 9, D09 W5K6	Dublin 4		
		Swords Road, Bublin 7, Boy W3Ro	Duomi 4		
					Clonturk Community College,
					Plunket College,
					Swords Road,
					Dublin 9,
					,
					D09W5K6

## **Lands Being Temporarily Acquired**

Number on	Quantity,	Description, and situation of land	Owners or Reputed Owners	Lessees or Reputed Lessees	Occupiers
map deposited at NTA					
N1A 1170(1).2i (cont'd)	Area (Ha): Area (m2): Description: County: Address:	0.00945 94.5 Community Dublin Clonturk Community College, Swords Road, Dublin 9, D09 W5K6			Dr. Michael Eustace, Hillside Farm, Hampstead, Hampstead Avenue, Dublin 9, D09R7W7  Mr. Stephen Eustace, Shournagh, Hampstead, Hampstead Avenue, Dublin 9, D09W5W5  Ms. Catherine Eustace, Shournagh, Hampstead, Hampstead,
					Dublin 9, D09W5W5

# **Lands Being Temporarily Acquired**

Number on	Quantity,	Description, and situation of land	Owners or Reputed Owners	Lessees or Reputed Lessees	Occupiers
map					
deposited at NTA					
1170(1).2i (cont'd)	Area (Ha): Area (m2):	0.00945 94.5			Plunket College Of Further Education,
(cont a)	Description:	Community			Plunket College,
	County:	Dublin			Swords Road,
	Address:	Clonturk Community College,			Dublin 9,
		Swords Road, Dublin 9, D09 W5K6			D09C94K
					The Estate of Dr. John Eustace, Hopetoun, Hampstead, Hampstead Avenue, Dublin 9, D09XY03
1171(2).2i	Area (Ha): Area (m2): Description: County: Address:	0.01161 116.1 Community Dublin Highfield Health Care, Swords Road, Dublin 9, D09H343	Sparantus Limited, c/o Stephen Eustace CEO, Highfield Healthcare, Swords Road, Dublin 9, D09H343	None	Owner(s)

## **Lands Being Temporarily Acquired**

Number on	Quantity,	Description, and situation of land	Owners or Reputed Owners	Lessees or Reputed Lessees	Occupiers
map deposited at NTA			-		-
1172(2).2i	Area (Ha): Area (m2): Description: County: Address:	0.00861 86.1 Community Dublin Pavement adjacent to Whitehall Football Club, Whitehall, Dublin 9	Dublin City Council, Civic Offices, Wood Quay, Dublin 8, D08 RF3F	None	Owner(s)  City of Dublin Education and Training Board, CDETB Administrative Offices, Town Hall, 1-3 Merrion Road, Dublin 4
1173(2).2c	Area (Ha): Area (m2): Description: County: Address:	0.03594 359.4 Commercial Dublin Green area at Bonnington Hotel, Whitehall, Dublin 9	Liffeyfield Limited, Paul W. Keogh And Co., 103 Baggot Street Lower, Dublin 2, D02F650	None	Owner(s)

## **Lands Being Temporarily Acquired**

Number on	Quantity,	Description, and situation of land	Owners or Reputed Owners	Lessees or Reputed Lessees	Occupiers
map deposited at NTA					
1173(2).2c (cont'd)	Area (Ha): Area (m2): Description: County: Address:	0.03594 359.4 Commercial Dublin Green area at Bonnington Hotel, Whitehall, Dublin 9			Bonnington Hotel, c/o James McGettigan, Swords Road, Dublin 9  Whitehall Terrace Restaurant, Bonnington Dublin, Swords Road, Dublin 9, D09C7F8
1175(2).2d	Area (Ha): Area (m2): Description: County: Address:	0.00275 27.5 House Garden Dublin 255 Swords Road, Dublin 9, D09RK31	Mr. Liam McBrierty, c/o Hayes McGrath LLP Solicitors, 91 Baggot Street Lower, Dublin 2, D02YR53	None	Owner(s)

# **Lands Being Temporarily Acquired**

Number on	Quantity,	Description, and situation of land	Owners or Reputed Owners	Lessees or Reputed Lessees	Occupiers
map deposited at					
NTA					
1175(2).2d (cont'd)	Area (Ha): Area (m2): Description: County: Address:	0.00275 27.5 House Garden Dublin 255 Swords Road, Dublin 9, D09RK31	Ms. Deirdre Scully, 255 Swords Road, Dublin 9, D09RK31  Ms. Irene Wynne, c/o Maguire McErlean & Co. Solicitors, 78/80 Drumcondra Road Upper, Dublin 9, D09V802  Ms. Niamh McBrierty, c/o Hayes McGrath LLP Solicitors, 91 Baggot Street Lower, Dublin 2, D02YR53		Owner/ Occupier, 255 Swords Road, Dublin 9, D09RK31

# **Lands Being Temporarily Acquired**

Number on	_	Description, and situation of land	Owners or Reputed Owners	Lessees or Reputed Lessees	Occupiers
map deposited at NTA					
1175(2).2d (cont'd)	Area (Ha): Area (m2): Description: County: Address:	(m2): 27.5 255 Swords Road, ription: House Garden Dublin 9, ty: Dublin D09RK31			
1176(2).2d	Area (Ha): Area (m2): Description: County: Address:	0.00269 26.9 House Garden Dublin Aras Mhuire, 253 Swords Road, Dublin 9, D09 CD83	Co. Meath, C15 NX36  Shao Hua Xu, Aras Mhuire, 253 Swords Road, Dublin 9, D09 CD83	None	Owner(s)

# **Lands Being Temporarily Acquired**

Number on map	Quantity,	Description, and situation of land	Owners or Reputed Owners	Lessees or Reputed Lessees	Occupiers
deposited at					
NTA					
1176(2).2d	Area (Ha):	0.00269			Huan Zhang,
(cont'd)	Area (m2):	26.9			Áras Mhuire,
	Description:	House Garden			253 Swords Road,
	County:	Dublin			Dublin 9,
	Address:	Aras Mhuire, 253 Swords Road,			D09CD83
		Dublin 9, D09 CD83			
1177(2).2d	Area (Ha):	0.00276	Mr. Eoghan Cody,	None	Owner(s)
	Area (m2):	27.6	251 Swords Road,		
	Description:	House Garden	Dublin 9,		
	County:	Dublin	D09 YX68		
	Address:	251 Swords Road, Dublin 9, D09			
		YX68			
			Ms. Nicola Cody, 251 Swords Road,		
			Dublin 9, D09 YX68		

# **Lands Being Temporarily Acquired**

Number on	Quantity,	Description, and situation of land	Owners or Reputed Owners	Lessees or Reputed Lessees	Occupiers
map					
deposited at					
NTA					
1178(2).2d	Area (Ha):	0.00282	Nancy Wang,	None	Owner(s)
	Area (m2):	28.2	182 Sutton Park,		
	Description:	House Garden	Sutton,		
	County:	Dublin	Co. Dublin,		
	Address:	249 Swords Road, Dublin 9, D09	D13T6P6		
		YV78			
			Qi Gao,		The Occupier,
			182 Sutton Park,		249 Swords Road,
			Sutton,		Dublin 9,
			Co. Dublin,		D09YV78
			D13T6P6		
			Vice Ivn Wone		
			Xiao Jun Wang,		
			182 Sutton Park,		
			Sutton,		
			Co. Dublin,		
			D13T6P6		

## **Lands Being Temporarily Acquired**

Number on map	Quantity,	Description, and situation of land	Owners or Reputed Owners	Lessees or Reputed Lessees	Occupiers
deposited at					
NTA					
1179(2).2c	Area (Ha): Area (m2): Description: County: Address:	0.03587 358.7 Commercial Dublin Plot to front of Comet Pub, Swords Road, Santry, Dublin 9	Inishelm Limited, 74 Northumberland Road, Ballsbridge, Dublin 4	None	Carry Out, 245 Swords Road, Dublin 9, D09XF72  Haleabbey Limited, c/o Patrick O'Sullivan, Life Pharmacy, 241 Swords Road, Dublin 9, D09ED90

# **Lands Being Temporarily Acquired**

Number on	Quantity,	Description, and situation of land	Owners or Reputed Owners	Lessees or Reputed Lessees	Occupiers
map deposited at NTA					
1179(2).2c	Area (Ha):	0.03587			Mr. Patrick Norton,
(cont'd)	Area (m2):	358.7			Gortmore House,
	Description:	Commercial			Ballyhack,
	County:	Dublin			Kilsallaghan,
	Address:	Plot to front of Comet Pub, Swords			Co. Dublin,
		Road, Santry, Dublin 9			K67NC84
					Ms. Maura Norton,
					Gortmore House,
					Ballyhack,
					Kilsallaghan,
					Co. Dublin,
					K67NC84
					Paddy Power Betfair Ltd.,
					Betfair,
					Power Tower Unit 1-4,
					Belfield Office Park,
					Beech Hill Road,
					Clonskeagh,
					Dublin 4,
					D04V972

### **Lands Being Temporarily Acquired**

Number on	Quantity,	Description, and situation of land	Owners or Reputed Owners	Lessees or Reputed Lessees	Occupiers
map	• •	• •	•	-	•
deposited at					
NTA					
1179(2).2c	Area (Ha):	0.03587			The Comet,
(cont'd)	Area (m2):	358.7			c/o Darragh O'Mara,
	Description:	Commercial			243 Swords Road,
	County:	Dublin			Dublin 9,
	Address:	Plot to front of Comet Pub, Swords			D09YW35
		Road, Santry, Dublin 9			
					The Occupier,
					247A Swords Road,
					Dublin 9,
					D09HW42
					Wood Stone Pizza & Pies,
					243 Swords Road,
					Dublin 9,
					D09YW35

# **Lands Being Temporarily Acquired**

Number on	Quantity	Description, and situation of land	Owners or Reputed Owners	Lessees or Reputed Lessees	Occupiers
map	Quantity,	Description, and situation of land	Owners of Reputed Owners	Lessees of Reputed Lessees	occupiers
deposited at					
NTA					
1180(2).2a	Area (Ha): Area (m2): Description: County:	0.00493 49.3 Access Road Dublin	Inishelm Limited, 74 Northumberland Road, Ballsbridge, Dublin 4	None	Owner(s)
	Address:	Laneway to side of 241 Swords Road, Dublin 9			
			Ms. Deirdre Flood, c/o Centra,		Carry Out, 245 Swords Road,
			239 Swords Road,		Dublin 9,
			Santry, Dublin 9		D09XF72
			Ms. Jane Myerscough, c/o Centra, 239 Swords Road,		Haleabbey Limited, c/o Patrick O'Sullivan,
			Santry, Dublin 9		Life Pharmacy, 241 Swords Road, Dublin 9, D09ED90

### **Lands Being Temporarily Acquired**

Number on	Quantity,	Description, and situation of land	Owners or Reputed Owners	<b>Lessees or Reputed Lessees</b>	Occupiers
map deposited at NTA					
1180(2).2a (cont'd)	Area (Ha): Area (m2): Description: County: Address:	0.00493 49.3 Access Road Dublin Laneway to side of 241 Swords Road, Dublin 9	Ms. Sophie Shillington, c/o Centra, 239 Swords Road, Santry, Dublin 9		Mr. Patrick Norton, Gortmore House, Ballyhack, Kilsallaghan, Co. Dublin, K67NC84  Ms. Maura Norton, Gortmore House,
					Ballyhack, Kilsallaghan, Co. Dublin, K67NC84
					Musgrave Limited, Musgrave House, Ballycurreen, Airport Road, Cork, T12 TN99

# **Lands Being Temporarily Acquired**

Number on	Quantity, Description, and situation of land	Owners or Reputed Owners	<b>Lessees or Reputed Lessees</b>	Occupiers
map deposited at NTA				
1180(2).2a (cont'd)	Area (Ha): Area (m2): Description: County: Address:  Access Road Dublin Laneway to side of 241 Swords Road, Dublin 9			Paddy Power Betfair Ltd., Betfair, Power Tower Unit 1-4, Belfield Office Park, Beech Hill Road, Clonskeagh, Dublin 4, D04V972  Raps Limited, 239 Swords Road, Santry, Dublin 9  The Comet, c/o Darragh O'Mara, 243 Swords Road, Dublin 9, D09YW35

# **Lands Being Temporarily Acquired**

Number on	Quantity,	Description, and situation of land	Owners or Reputed Owners	<b>Lessees or Reputed Lessees</b>	Occupiers
map					
deposited at NTA					
1180(2).2a	Area (Ha):	0.00493			The Occupier,
(cont'd)	Area (m2):	49.3			247A Swords Road,
,	Description:	Access Road			Dublin 9,
	County:	Dublin			D09HW42
	Address:	Laneway to side of 241 Swords			
		Road, Dublin 9			
					Wood Stone Pizza & Pies, 243 Swords Road, Dublin 9, D09YW35
1181(2).2d	Area (Ha):	0.00255	Mr. Patrick Fitzpatrick,	None	Owner(s)
	Area (m2):	25.5	248 Swords Road,		
	Description:	House Garden	Dublin 9,		
	County:	Dublin	D09K8W7		
	Address:	248 Swords Road, Dublin 9, D09 K8W7			

# **Lands Being Temporarily Acquired**

Number on	Quantity,	Description, and situation of land	Owners or Reputed Owners	<b>Lessees or Reputed Lessees</b>	Occupiers
map					
deposited at					
NTA					
1181(2).2d	Area (Ha):	0.00255	Mrs. Deirdre Fitzpatrick,		
(cont'd)	Area (m2):	25.5	248 Swords Road,		
	Description:	House Garden	Dublin 9,		
	County:	Dublin	D09K8W7		
	Address:	248 Swords Road, Dublin 9, D09			
		K8W7			
			The Estate of Patrick Ralph,		
			224 Swords Road,		
			Dublin 9,		
			D09 R523		
			The Estate to Brigid Ralph,		
			224 Swords Road,		
			Dublin 9,		
			D09 R523		

# **Lands Being Temporarily Acquired**

Number on map	Quantity,	Description, and situation of land	Owners or Reputed Owners	<b>Lessees or Reputed Lessees</b>	Occupiers
deposited at					
NTA					
1182(2).2d	Area (Ha):	0.00220	Mr. Donal McCann,	None	Owner(s)
	Area (m2):	22.0	246 Swords Road,		
	Description:	House Garden	Dublin 9,		
	County:	Dublin	D09 Y2X3		
	Address:	246 Swords Road, Dublin 9, D09			
		Y2X3			
1183(2).2d	Area (Ha):	0.00255	Patrick C Richards,	Mr. Alan Gerrard,	Lessee(s)
	Area (m2):	25.5	Brookville,	23 Shanowen Crescent,	
	Description:	House Garden	Malahide Road,	Santry,	
	County:	Dublin	Co. Dublin	Dublin 9,	
	Address:	244 Swords Road, Dublin 9, D09		D09X221	
		FW99			
				Ms. Edel Gerrard, 23 Shanowen Crescent, Dublin 9, D09X221	AMG Architectural Services, 244 Swords Road, Dublin 9, D09FW99

# **Lands Being Temporarily Acquired**

Number on	Quantity,	Description, and situation of land	Owners or Reputed Owners	Lessees or Reputed Lessees	Occupiers
map					
deposited at NTA					
1183(2).2d	Area (Ha):	0.00255			The Occupier,
(cont'd)	Area (m2):	25.5			244 Swords Road,
(cont a)	Description:	House Garden			Dublin 9,
	County:	Dublin			D09FW99
	Address:	244 Swords Road, Dublin 9, D09			
		FW99			
					The Occupier,
					244A Swords Road,
					Dublin 9,
					D09HX56
1184(2).2i	Area (Ha):	0.01463	Dublin City Council,	None	Owner(s)
· /	Area (m2):	146.3	Civic Offices,		<b>\</b>
	Description:	Community	Wood Quay,		
	County:	Dublin	Dublin 8,		
	Address:	Green area adjacent to Shanrath	D08 RF3F		
		Road, Whitehall, Dublin 9			

### **Lands Being Temporarily Acquired**

Number on	Quantity,	Description, and situation of land	Owners or Reputed Owners	Lessees or Reputed Lessees	Occupiers
map deposited at NTA					
1184(2).2i	Area (Ha):	0.01463			An Post,
(cont'd)	Area (m2):	146.3			General Post Office,
	Description:	Community			Dublin 1
	County:	Dublin			
	Address:	Green area adjacent to Shanrath			
		Road, Whitehall, Dublin 9			
					Eircom Limited, Eir Network Management Centre, 2022 Bianconi Avenue, Citywest Business Campus, Dublin 24, D24HX03  Electricity Supply Board, ESB Head Office, 27 Fitzwilliam Street Lower, Dublin 2, D02KT92

# **Lands Being Temporarily Acquired**

Number on	Quantity,	Description, and situation of land	Owners or Reputed Owners	<b>Lessees or Reputed Lessees</b>	Occupiers
map					
deposited at NTA					
NTA 1185(3).2z	Area (Ha): Area (m2): Description: County: Address:	0.00528 52.8 Airspace Dublin Road embankment at Drumcondra Bridge/Frank Flood Bridge, Drumcondra, Dublin 9 Temporary acquisition of airspace from a level of 7.568m above Ordnance Datum Malin Head. Shown as hatched area on deposit map.	Carmen Builders Ltd (In Liquidation), c/o Robert F Kelly, RFK Spicer, 3 Burgundy Court, Forster Way, Swords, Co. Dublin, K67CA34  Dublin City Council, Civic Offices, Wood Quay, Dublin 8, D08 RF3F  Mr. Bryan F Lynch, 6 Nashville Road, Howth,	None	Owner(s)  Electricity Supply Board, ESB Head Office, 27 Fitzwilliam Street Lower, Dublin 2, D02KT92

# **Lands Being Temporarily Acquired**

Number on	Quai	ntity, Description, and situation of land	Owners or Reputed Owners	<b>Lessees or Reputed Lessees</b>	Occupiers
map deposited at NTA					
1185(3).2z (cont'd)	Area (Ha): Area (m2): Description: County: Address:	0.00528 52.8 Airspace Dublin Road embankment at Drumcondra Bridge/Frank Flood Bridge, Drumcondra, Dublin 9 Temporary acquisition of airspace from a level of 7.568m above Ordnance Datum Malin Head. Shown as hatched area on deposit map.	Ms. Louise Lynch, 6 Nashville Road, Howth, Co. Dublin		
			Office of Public Works, Head Office, Jonathan Swift Street, Trim, Co. Meath C15 NX36		
1186(6).2g	Area (Ha): Area (m2): Description: County: Address:	0.01659 165.9 Riverbed Dublin River Tolka, Drumcondra, Dublin 9	Carmen Builders Ltd (In Liquidation), c/o Robert F Kelly, RFK Spicer, 3 Burgundy Court, Forster Way, Swords, Co. Dublin, K67CA34	None	Owner(s)

# **Lands Being Temporarily Acquired**

Number on	Quantity,	Description, and situation of land	Owners or Reputed Owners	Lessees or Reputed Lessees	Occupiers
map					
deposited at					
NTA					
1186(6).2g	Area (Ha):	0.01659	Dublin City Council,		
(cont'd)	Area (m2):	165.9	Civic Offices,		
	Description:	Riverbed	Wood Quay,		
	County:	Dublin	Dublin 8,		
	Address:	River Tolka, Drumcondra, Dublin 9	D08 RF3F		
			Mr. Bryan F Lynch,		
			6 Nashville Road,		
			Howth,		
			Co. Dublin		
			Ms. Louise Lynch,		
			6 Nashville Road,		
			Howth,		
			Co. Dublin		

# **Lands Being Temporarily Acquired**

Number on map deposited at NTA	Quantity,	Description, and situation of land	Owners or Reputed Owners	Lessees or Reputed Lessees	Occupiers
1186(6).2g (cont'd)	Area (Ha): Area (m2): Description: County: Address:	0.01659 165.9 Riverbed Dublin River Tolka, Drumcondra, Dublin 9	Office of Public Works, Head Office, Jonathan Swift Street, Trim, Co. Meath C15 NX36		
1186(7).2z	Area (Ha): Area (m2): Description: County: Address:	0.01418 141.8 Airspace Dublin River Tolka, Drumcondra, Dublin 9 Temporary acquisition of airspace from a level of 7.568m above Ordnance Datum Malin Head. Shown as hatched area on deposit map.	Carmen Builders Ltd (In Liquidation), c/o Robert F Kelly, RFK Spicer, 3 Burgundy Court, Forster Way, Swords, Co. Dublin, K67CA34  Dublin City Council, Civic Offices, Wood Quay, Dublin 8, D08 RF3F	None	Owner(s)

### **Lands Being Temporarily Acquired**

Number on	Quantity,	Description, and situation of land	Owners or Reputed Owners	Lessees or Reputed Lessees	Occupiers
map deposited at NTA					
NTA 1186(7).2z (cont'd)	Area (Ha): Area (m2): Description: County: Address:	0.01418 141.8 Airspace Dublin River Tolka, Drumcondra, Dublin 9 Temporary acquisition of airspace from a level of 7.568m above Ordnance Datum Malin Head. Shown as hatched area on deposit map.	Mr. Bryan F Lynch, 6 Nashville Road, Howth, Co. Dublin  Ms. Louise Lynch, 6 Nashville Road, Howth, Co. Dublin  Office of Public Works, Head Office,		
			Jonathan Swift Street, Trim, Co. Meath C15 NX36		

### **Lands Being Temporarily Acquired**

Number on	Quantity,	Description, and situation of land	Owners or Reputed Owners	<b>Lessees or Reputed Lessees</b>	Occupiers
map deposited at NTA					
1187(2).2e	Area (Ha): Area (m2): Description: County: Address:	0.00288 28.8 Private Landings Dublin 20 Drumcondra Road Upper, Dublin 9, D09E443	Dublin City Council, Civic Offices, Wood Quay, Dublin 8, D08 RF3F	None	Consort Motor Parts Limited c/o Edward Dwyer, 20 Upper Drumcondra Road, Dublin 9, D09E443  Mr. Joseph P Davies, c/o CS Kelly And Co., Market House, Market Square, Buncrana, Donegal, F93R277

# **Lands Being Temporarily Acquired**

Number on		Description, and situation of land	Owners or Reputed Owners	Lessees or Reputed Lessees	Occupiers
map	<b>Q</b>				5 5 5 5 5 5 5 5 5 5 5 5 5 5 5 5 5 5 5
deposited at					
NTA					
1188(2).2e	Area (Ha):	0.00260	Dublin City Council,	None	Owner(s)
	Area (m2):	26.0	Civic Offices,		
	Description:	Private Landings	Wood Quay,		
	County:	Dublin	Dublin 8,		
	Address:	18 Drumcondra Road Upper, Dublin	D08 RF3F		
		9, D09XF86			
					The Owner/ Occupier,
					18 Drumcondra Road Upper,
					Dublin 9,
					D09XF86
1189(2).2e	Area (Ha):	0.00265	Dublin City Council,	None	Owner(s)
1105(2).20	Area (m2):	26.5	Civic Offices,	Trone	Gwiler(s)
	Description:	Private Landings	Wood Quay,		
	County:	Dublin	Dublin 8,		
	Address:	Thunders, 16 Drumcondra Road	D08 RF3F		
	71001055.	Upper, Dublin 9, D09XY32	D00 14 31		
		opper, Duomi 7, Doyn 132			

### **Lands Being Temporarily Acquired**

Number on map	Quantity,	Description, and situation of land	Owners or Reputed Owners	Lessees or Reputed Lessees	Occupiers
deposited at					
NTA					
1189(2).2e	Area (Ha):	0.00265			Thunders Bakery Limited,
(cont'd)	Area (m2):	26.5			Unit 19,
	Description:	Private Landings			Block 503 Grants Drive,
	County:	Dublin			Greenogue Business Park,
	Address:	Thunders, 16 Drumcondra Road			Dublin 24,
		Upper, Dublin 9, D09XY32			D24TC53
					Thunders,
					16 Drumcondra Road Upper,
					Dublin 9,
					D09XY32
1190(2).2e	Area (Ha):	0.00244	Dublin City Council,	None	Owner(s)
	Area (m2):	24.4	Civic Offices,		
	Description:	Private Landings	Wood Quay,		
	County:	Dublin	Dublin 8,		
	Address:	14 Drumcondra Road Upper, Dublin 9, D09K6C1	D08 RF3F		

# **Lands Being Temporarily Acquired**

		sisting of a nouse or nouses until for number	1	, <del>-</del>	
Number on	Quantity,	Description, and situation of land	Owners or Reputed Owners	Lessees or Reputed Lessees	Occupiers
map					
deposited at					
NTA					
1190(2).2e	Area (Ha):	0.00244			Drumcondra Dental &
(cont'd)	Area (m2):	24.4			Orthodontics,
	Description:	Private Landings			c/o Nino Bazadze,
	County:	Dublin			14 Drumcondra Road Upper,
	Address:	14 Drumcondra Road Upper, Dublin			Dublin9
		9, D09K6C1			
					Mr. Eddie McQuinn,
					McQuinn Consulting,
					3 Oakview,
					Brewery Road,
					Tralee,
					Kerry,
					V92K4WH
					Yummy Oriental,
					14 Drumcondra Road Upper,
					Dublin 9,
					D09K6C1

### **Lands Being Temporarily Acquired**

Number on	Quantity,	Description, and situation of land	Owners or Reputed Owners	Lessees or Reputed Lessees	Occupiers
map deposited at NTA					
1191(2).2e	Area (Ha): Area (m2): Description: County: Address:	0.00253 25.3 Private Landings Dublin Sherry Fitzgerald, 12 Drumcondra Road Upper, Dublin 9, D09KR04	Dublin City Council, Civic Offices, Wood Quay, Dublin 8, D08 RF3F	None	Owner(s)  Sherry Fitzgerald, c/o Ingrid OSullivan, 12 Drumcondra Road Upper, Dublin 9, D09KR04
1192(2).2e	Area (Ha): Area (m2): Description: County: Address:	0.00314 31.4 Private Landings Dublin 10 Drumcondra Road Upper, Dublin 9, D09H3C5	Dublin City Council, Civic Offices, Wood Quay, Dublin 8, D08 RF3F	None	Owner(s)

# **Lands Being Temporarily Acquired**

Number on	Quantity,	Description, and situation of land	Owners or Reputed Owners	Lessees or Reputed Lessees	Occupiers
map					
deposited at					
NTA					
1192(2).2e	Area (Ha):	0.00314			Dr. Teresa Coll,
(cont'd)	Area (m2):	31.4			10 Drumcondra Road Upper,
	Description:	Private Landings			Dublin 9,
	County:	Dublin			D09H3C5
	Address:	10 Drumcondra Road Upper, Dublin			
		9, D09H3C5			
					Drumcondra Village Medical
					Centre,
					10 Drumcondra Road Upper,
					Dublin 9,
					D09H3C5
					Lloyds Pharmacy,
					10 Drumcondra Road Upper
					Dublin 9,
					D09H3C5

# **Lands Being Temporarily Acquired**

Number on map	Quantity,	Description, and situation of land	Owners or Reputed Owners	<b>Lessees or Reputed Lessees</b>	Occupiers
deposited at NTA					
1192(2).2e (cont'd)	Area (Ha): Area (m2): Description: County: Address:	0.00314 31.4 Private Landings Dublin 10 Drumcondra Road Upper, Dublin 9, D09H3C5			Mr. Michael Donnelly, 10 Drumcondra Road Upper, Dublin 9, D09H3C5
1193(2).2e	Area (Ha): Area (m2): Description: County: Address:	0.00292 29.2 Private Landings Dublin 8 Drumcondra Road Upper, Dublin 9, D09HY29	Dublin City Council, Civic Offices, Wood Quay, Dublin 8, D08 RF3F	None	Owner(s)  EBS Drumcondra, 8 Drumcondra Road Upper, Dublin 9,

# **Lands Being Temporarily Acquired**

Number on	Quantity,	Description, and situation of land	Owners or Reputed Owners	Lessees or Reputed Lessees	Occupiers
map					
deposited at					
NTA		I a aasaa			
1193(2).2e	Area (Ha):	0.00292			Educational Building Society,
(cont'd)	Area (m2):	29.2			2 Burlington Road,
	Description:	Private Landings			Dublin 4
	County:	Dublin			
	Address:	8 Drumcondra Road Upper, Dublin 9,			
		D09HY29			
1194(2).2e	Area (Ha):	0.00272	Dublin City Council,	None	Owner(s)
	Area (m2):	27.2	Civic Offices,		
	Description:	Private Landings	Wood Quay,		
	County:	Dublin	Dublin 8,		
	Address:	6 Drumcondra Road Upper, Dublin 9,	D08 RF3F		
		D09H6K8			
					Base Pizza,
					6 Drumcondra Road Upper,
					Dublin 9,
					D09H6K8
					DOMINIC

### **Lands Being Temporarily Acquired**

Number on	Quantity,	Description, and situation of land	Owners or Reputed Owners	Lessees or Reputed Lessees	Occupiers
map deposited at NTA			_	_	
1194(2).2e (cont'd)	Area (Ha): Area (m2): Description: County: Address:	0.00272 27.2 Private Landings Dublin 6 Drumcondra Road Upper, Dublin 9, D09H6K8			Daly & Manning Opticians, 6 Drumcondra Road Upper, Dublin 9, D09H6K8  Mc Elhinney Associates (NI) Ltd., 2 Tobermore Park, Enniskillen, Co. Fermanagh, Northern Ireland, BT74 6AS
1195(2).2e	Area (Ha): Area (m2): Description: County: Address:	0.00354 35.4 Private Landings Dublin Landing outside 4 Drumcondra Road Upper, Dublin 9	Dublin City Council, Civic Offices, Wood Quay, Dublin 8, D08 RF3F	None	Owner(s)

### **Lands Being Temporarily Acquired**

Number on	Quantity,	Description, and situation of land	Owners or Reputed Owners	Lessees or Reputed Lessees	Occupiers
map deposited at NTA					
1195(2).2e (cont'd)	Area (Ha): Area (m2): Description: County: Address:	0.00354 35.4 Private Landings Dublin Landing outside 4 Drumcondra Road Upper, Dublin 9			Abrakebabra, 4 Drumcondra Road Upper, Dublin 9, D09FV10  Mc Elhinney Associates (NI Ltd., 2 Tobermore Park, Enniskillen, Co. Fermanagh, Northern Ireland, BT74 6AS  The Owner/ Occupier, Apartment 1, 4 Drumcondra Road Upper, Dublin 9, D09Y670

# **Lands Being Temporarily Acquired**

Number on	Quantity,	Description, and situation of land	Owners or Reputed Owners	Lessees or Reputed Lessees	Occupiers
map deposited at NTA					
1195(2).2e (cont'd)	Area (Ha): Area (m2): Description: County: Address:	0.00354 35.4 Private Landings Dublin Landing outside 4 Drumcondra Road Upper, Dublin 9			The Owner/ Occupier, Apartment 2, 4 Drumcondra Road Upper, Dublin 9, D09FX61
1196(2).2e	Area (Ha): Area (m2): Description: County: Address:	0.01381 138.1 Private Landings Dublin Landing outside 2 Drumcondra Road Upper, Dublin 9	Dublin City Council, Civic Offices, Wood Quay, Dublin 8, D08 RF3F	None	Owner(s)  Abrakebabra, 4 Drumcondra Road Upper, Dublin 9, D09FV10

### **Lands Being Temporarily Acquired**

Number on		Description, and situation of land	Owners or Reputed Owners	Lessees or Reputed Lessees	Occupiers
map	Quantity,	Description, and situation of fand	Owners of Reputed Owners	Dessees of Reputed Dessees	Occupiers
deposited at					
NTA					
1196(2).2e	Area (Ha):	0.01381			Allpoints Building &
(cont'd)	Area (m2):	138.1			Maintenance Ltd.,
	Description:	Private Landings			Moore Lane Car Park,
	County:	Dublin			Moore Lane,
	Address:	Landing outside 2 Drumcondra Road			Dublin 1
		Upper, Dublin 9			
					Electricity Supply Board, ESB Head Office, 27 Fitzwilliam Street Lower, Dublin 2, D02KT92  Insomnia Limited, 1st Floor Cunningham House, 130 Francis Street, Dublin 8, D08H48R

### **Lands Being Temporarily Acquired**

Number on	Quantity,	Description, and situation of land	Owners or Reputed Owners	<b>Lessees or Reputed Lessees</b>	Occupiers
map deposited at NTA					
1196(2).2e (cont'd)	Area (Ha): Area (m2): Description: County: Address:	0.01381 138.1 Private Landings Dublin Landing outside 2 Drumcondra Road Upper, Dublin 9			Insomnia, 2 Drumcondra Road Upper, Dublin 9, D09K5C6
					Mc Elhinney Associates (NI) Ltd., 2 Tobermore Park, Enniskillen, Co. Fermanagh, Northern Ireland, BT74 6AS The Owner/ Occupier, Apartment 1, 2 Drumcondra Road Upper, Dublin 9, D09DH39

# **Lands Being Temporarily Acquired**

Number on	Quantity,	Description, and situation of land	Owners or Reputed Owners	Lessees or Reputed Lessees	Occupiers
map deposited at NTA					
1196(2).2e (cont'd)	Area (Ha): Area (m2): Description: County: Address:	0.01381 138.1 Private Landings Dublin Landing outside 2 Drumcondra Road Upper, Dublin 9			The Owner/ Occupier, Apartment 2, 2 Drumcondra Road Upper, Dublin 9, D09H766
1197(2).2e	Area (Ha): Area (m2): Description: County: Address:	0.00618 61.8 Private Landings Dublin Tesco Metro, 22 Drumcondra Road Upper , Dublin 9, D09R286	Dublin City Council, Civic Offices, Wood Quay, Dublin 8, D08 RF3F	None	Owner(s)
					Mr. Joseph P Davies, c/o CS Kelly And Co., Market House, Market Square, Buncrana, Donegal, F93R277

### **Lands Being Temporarily Acquired**

Number on	Quantity,	Description, and situation of land	Owners or Reputed Owners	Lessees or Reputed Lessees	Occupiers
map					
deposited at					
NTA					
1197(2).2e	Area (Ha):	0.00618			Tesco Ireland Limited,
(cont'd)	Area (m2):	61.8			Gresham House,
	Description:	Private Landings			Marine Road,
	County:	Dublin			Dun Laoghaire,
	Address:	Tesco Metro, 22 Drumcondra Road			Co. Dublin
		Upper, Dublin 9, D09R286			
					Tesco Metro, 22 Drumcondra Road Upper Dublin 9, D09R286 Yoga Centre,
					22A Drumcondra Road Upper, Dublin 9, D09X4X0

### **Lands Being Temporarily Acquired**

Number on	Quantity,	Description, and situation of land	Owners or Reputed Owners	Lessees or Reputed Lessees	Occupiers
map deposited at NTA					
1198(2).2e	Area (Ha): Area (m2): Description: County: Address:	0.00285 28.5 Private Landings Dublin 24 Drumcondra Road Upper, Dublin 9 D09RY10	Dublin City Council, Civic Offices, Wood Quay, Dublin 8, D08 RF3F	None	Owner(s)  Jialong Chen, 49 Southern Gardens, Kilkenny Road, Carlow  Mr. Joseph P Davies, c/o CS Kelly And Co., Market House, Market Square, Buncrana, Donegal, F93R277

### **Lands Being Temporarily Acquired**

Number on	Quantity,	Description, and situation of land	Owners or Reputed Owners	Lessees or Reputed Lessees	Occupiers
map					
deposited at					
NTA					
1198(2).2e	Area (Ha):	0.00285			Scribbles,
(cont'd)	Area (m2):	28.5			24 Drumcondra Road Upper,
	Description:	Private Landings			Dublin 9,
	County:	Dublin			D09RY10
	Address:	24 Drumcondra Road Upper, Dublin			
		9 D09RY10			
					Venus Hair Salon,
					24 Drumcondra Road Upper,
					Dublin 9,
					D09RY10
					Xiulan You,
					49 Southern Gardens,
					Kilkenny Road,
					Carlow

### **Lands Being Temporarily Acquired**

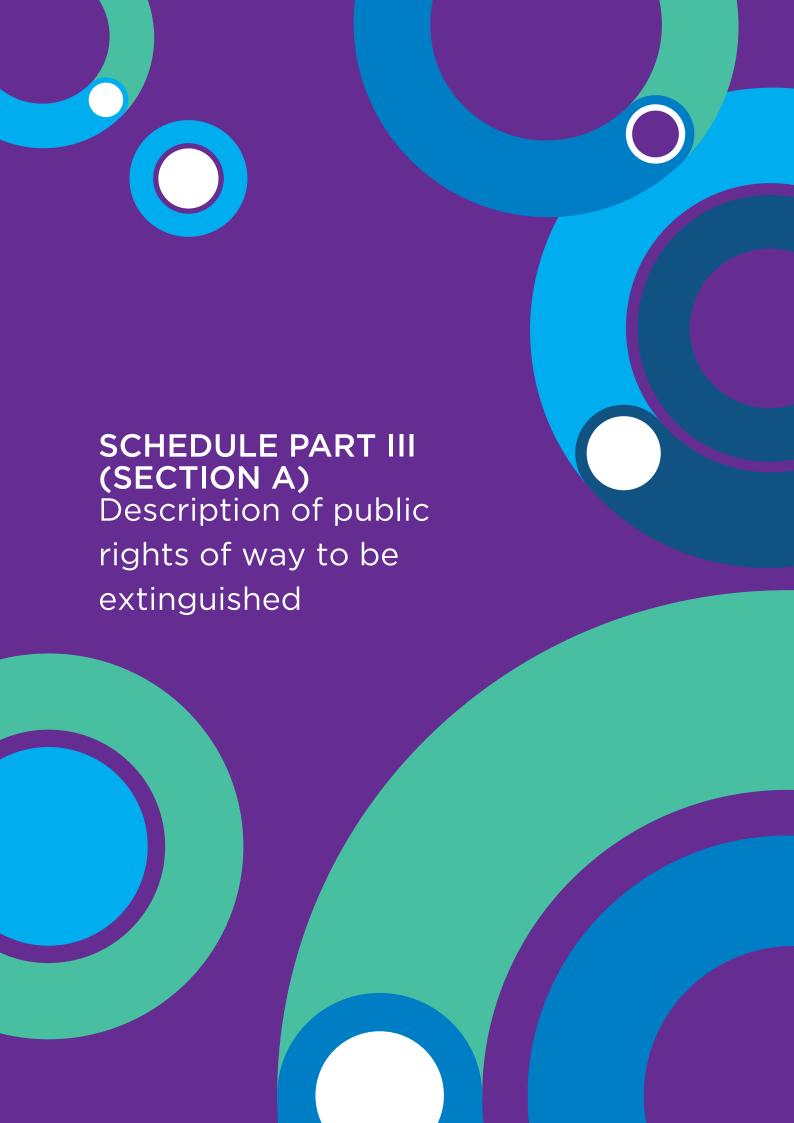
Number on	Quantity,	Description, and situation of land	Owners or Reputed Owners	Lessees or Reputed Lessees	Occupiers
map deposited at NTA					
1199(2).2d	Area (Ha): Area (m2): Description: County: Address:	0.00991 99.1 House Garden Dublin 186 Drumcondra Road Upper, Dublin 9, D09 W6T4	Ms. Margaret Mary Crehan, Cran Leigh, 1 Hainault Lawn, Dublin 18, D18 W2F1	None	The Occupier, 186 Drumcondra Road Upper, Dublin 9, D09W6T4
1200(2).2d	Area (Ha): Area (m2): Description: County: Address:	0.00665 66.5 House Garden Dublin 188 Drumcondra Road Upper, Dublin 9, D09 N271	Ms. Mary McMorrow, c/o Padraig McMorrow, 188 Drumcondra Road Upper, Dublin 9, D09 N271  Ms. The Estate of Dympna Lacey, 188 Drumcondra Road Upper, Dublin 9, D09 N271	None	Owner(s)  The Occupier, 188 Drumcondra Road Upper, Dublin 9, D09N271

### **Lands Being Temporarily Acquired**

Number on	Quantity,	Description, and situation of land	Owners or Reputed Owners	Lessees or Reputed Lessees	Occupiers
map deposited at NTA					
1201(2).2d	Area (Ha): Area (m2): Description: County: Address:	0.00095 9.5 House Garden Dublin 237 Griffith Avenue, Dublin 9, D09 X3T6	Mr. Sean Connolly, 237 Griffith Avenue, Dublin 9, D09 X3T6  Ms. Jennifer Connolly, 237 Griffith Avenue, Dublin 9, D09 X3T6	None	Owner(s)
1210(1).2c	Area (Ha): Area (m2): Description: County: Address:	0.03028 302.8 Commercial Dublin Roadway & Pavement under rail bridge, Drumcondra Road Lower, Dublin 9	Córas Iompair Éireann, Heuston Station, Saint John's Road West, Dublin 8, D08 E2CV	None	Owner(s)

# **Lands Being Temporarily Acquired**

Number on map	Quantity,	Description, and situation of land	Owners or Reputed Owners	<b>Lessees or Reputed Lessees</b>	Occupiers
deposited at					
NTA					
1210(1).2c	Area (Ha):	0.03028			Dublin City Council,
(cont'd)	Area (m2):	302.8			Civic Offices,
	Description:	Commercial			Wood Quay,
	County:	Dublin			Dublin 8,
	Address:	Roadway & Pavement under rail			D08 RF3F
		bridge, Drumcondra Road Lower,			
		Dublin 9			
1210(2).2c	Area (Ha):	0.07763	Córas Iompair Éireann,	None	Owner(s)
	Area (m2):	776.3	Heuston Station,		
	Description:	Commercial	Saint John's Road West,		
	County:	Dublin	Dublin 8,		
	Address:	Roadway & Pavement above rail line,	D08 E2CV		
		Binns Bridge, Dorset Street Lower,			
		Dublin 1			
					Dublin City Council,
					Civic Offices,
					Wood Quay,
					Dublin 8,
					D08 RF3F



# SCHEDULE PART III (SECTION A)

Description of public rights of way to be extinguished

Description of public rights of way to be extinguished

Reference	Description
	NONE SUCH



Description of public rights of way to be restricted or otherwise interfered with

Description of public rights of way to be restricted or otherwise interfered with

Reference	Description
	NONE SUCH



Reference	Description	Owners or Reputed Owners of the Right to be Acquired
CA	All private rights within the area shaded orange and labelled 'CA' on the	Devonmill Ltd.,
	deposit map reference 0002-DM-0001 associated with plot reference	31 Northwood Court,
	1029(3).1i as described in Part I of the Schedule.	Northwood Park,
		Santry,
		Dublin 9
		Mr. Conor O'Scanaill,
		'Ceim Dearg',
		Miltonsfields,
		Swords,
		Co. Dublin
		Mr. David Daly,
		Estuary House,
		New Street,
		Malahide,
		Co. Dublin,
		K36 KH32
		Ms. Maire Ui Scanaill,
		'Ceim Dearg',
		Miltonsfields,
		Swords,
		Co. Dublin

Reference	Description	Owners or Reputed Owners of the Right to be Acquired
СВ	All private rights within the area shaded orange and labelled 'CB' on the	Devonmill Ltd.,
	deposit map reference 0002-DM-0001 associated with plot reference	31 Northwood Court,
	1029(1).1c as described in Part I of the Schedule.	Northwood Park,
		Santry,
		Dublin 9
		Mr. Conor O'Scanaill,
		'Ceim Dearg',
		Miltonsfields,
		Swords,
		Co. Dublin
		Mr. David Daly,
		Estuary House,
		New Street,
		Malahide,
		Co. Dublin,
		K36 KH32
		Ms. Maire Ui Scanaill,
		'Ceim Dearg',
		Miltonsfields,
		Swords,
		Co. Dublin

Reference	Description	Owners or Reputed Owners of the Right to be Acquired
CC	All private rights within the area shaded orange and labelled 'CC' on the	Mr. Conor O'Scanaill,
	deposit map reference 0002-DM-0001 associated with plot reference	'Ceim Dearg',
	1030(1).1i as described in Part I of the Schedule.	Miltonsfields,
		Swords,
		Co. Dublin
		Mrs. Maureen O'Scanaill,
		Ceim Dearg',
		Miltonsfields,
		Swords,
		Co. Dublin
		Ms. Maire Ui Scanaill,
		'Ceim Dearg',
		Miltonsfields,
		Swords,
		Co. Dublin
CD	All private rights within the area shaded orange and labelled 'CD' on the	Devonmill Ltd.,
	deposit map reference 0002-DM-0001 associated with plot reference	31 Northwood Court,
	1029(2).1c as described in Part I of the Schedule.	Northwood Park,
		Santry,
		Dublin 9

Reference	Description	Owners or Reputed Owners of the Right to be Acquired
CD	All private rights within the area shaded orange and labelled 'CD' on the	Mr. Conor O'Scanaill,
(cont'd)	deposit map reference 0002-DM-0001 associated with plot reference	'Ceim Dearg',
	1029(2).1c as described in Part I of the Schedule.	Miltonsfields,
		Swords,
		Co. Dublin
		Mr. David Daly,
		Estuary House,
		New Street,
		Malahide,
		Co. Dublin,
		K36 KH32
		Ms. Maire Ui Scanaill,
		'Ceim Dearg',
		Miltonsfields,
		Swords,
		Co. Dublin
CE	All private rights within the area shaded orange and labelled 'CE' on the	Clondev Properties Ltd.,
	deposit map reference 0002-DM-0003 associated with plot reference	c/o The Company Secretary,
	1005(1).1c as described in Part I of the Schedule.	18 The Seapoint Building,
		44/45 Clontarf Road,
		Clontarf,
		Dublin 3,
		D03XD77

Reference	Description	Owners or Reputed Owners of the Right to be Acquired
CF	All private rights within the area shaded orange and labelled 'CF' on the deposit map reference 0002-DM-0003 associated with plot reference 1005(1).1c as described in Part I of the Schedule.	Clondev Properties Ltd., c/o The Company Secretary, 18 The Seapoint Building, 44/45 Clontarf Road, Clontarf, Dublin 3, D03XD77
CG	All private rights within the area shaded orange and labelled 'CG' on the deposit map reference 0002-DM-0004 associated with plot reference 1011(1).1c as described in Part I of the Schedule.	Mr. Francis McGuiness, 7 The Green, Seatown Park, Swords, Co. Dublin, K67TR90  Ms. Anne McGuiness, 15 Tymon North Court, Dublin 24, D24 FF8H  The Estate of Christopher McGuiness, Hillcrest, Cloghran, Swords, Dublin

Reference	Description	Owners or Reputed Owners of the Right to be Acquired
CG	All private rights within the area shaded orange and labelled 'CG' on the	The Personal Representatives of the Estate of Seamus Murphy,
(cont'd)	deposit map reference 0002-DM-0004 associated with plot reference	c/o Emma Murphy,
	1011(1).1c as described in Part I of the Schedule.	1 Hampton Green,
		Ballbriggan,
		Co. Dublin,
		K32RK59
СН	All private rights within the area shaded orange and labelled 'CH' on the	Mr. Francis McGuiness,
	deposit map reference 0002-DM-0004 associated with plot reference	7 The Green,
	1011(1).1c as described in Part I of the Schedule.	Seatown Park,
		Swords,
		Co. Dublin,
		K67TR90
		Ms. Anne McGuiness,
		15 Tymon North Court,
		Dublin 24,
		D24 FF8H
		The Estate of Christopher McGuiness,
		Hillcrest,
		Cloghran,
		Swords,
		Dublin

Reference	Description	Owners or Reputed Owners of the Right to be Acquired
CH (cont'd)	All private rights within the area shaded orange and labelled 'CH' on the deposit map reference 0002-DM-0004 associated with plot reference 1011(1).1c as described in Part I of the Schedule.	The Personal Representatives of the Estate of Seamus Murphy, c/o Emma Murphy, 1 Hampton Green, Ballbriggan, Co. Dublin, K32RK59
CI	All private rights within the area shaded orange and labelled 'CI' on the deposit map reference 0002-DM-0004 associated with plot reference 1011(1).1c as described in Part I of the Schedule.	Mr. Francis McGuiness, 7 The Green, Seatown Park, Swords, Co. Dublin, K67TR90  Ms. Anne McGuiness, 15 Tymon North Court, Dublin 24, D24 FF8H  The Estate of Christopher McGuiness, Hillcrest, Cloghran, Swords, Dublin

Reference	Description	Owners or Reputed Owners of the Right to be Acquired
CI (cont'd)	All private rights within the area shaded orange and labelled 'CI' on the deposit map reference 0002-DM-0004 associated with plot reference 1011(1).1c as described in Part I of the Schedule.	The Personal Representatives of the Estate of Seamus Murphy, c/o Emma Murphy, 1 Hampton Green, Ballbriggan, Co. Dublin, K32RK59
CJ	All private rights within the area shaded orange and labelled 'CJ' on the deposit map reference 0002-DM-0004 associated with plot reference 1011(1).1c as described in Part I of the Schedule.	Mr. Francis McGuiness, 7 The Green, Seatown Park, Swords, Co. Dublin, K67TR90  Ms. Anne McGuiness, 15 Tymon North Court, Dublin 24, D24 FF8H  The Estate of Christopher McGuiness, Hillcrest, Cloghran, Swords, Dublin

Reference	Description	Owners or Reputed Owners of the Right to be Acquired
CJ (cont'd)	All private rights within the area shaded orange and labelled 'CJ' on the deposit map reference 0002-DM-0004 associated with plot reference 1011(1).1c as described in Part I of the Schedule.	The Personal Representatives of the Estate of Seamus Murphy, c/o Emma Murphy, 1 Hampton Green, Ballbriggan, Co. Dublin, K32RK59
CK	All private rights within the area shaded orange and labelled 'CK' on the deposit map reference 0002-DM-0004 associated with plot reference 1011(1).1c as described in Part I of the Schedule.	Mr. Francis McGuiness, 7 The Green, Seatown Park, Swords, Co. Dublin, K67TR90  Ms. Anne McGuiness, 15 Tymon North Court, Dublin 24, D24 FF8H  The Estate of Christopher McGuiness, Hillcrest, Cloghran, Swords, Dublin

All private rights within the area shaded orange and labelled 'CK' on the	
An private rights within the area shaded orange and labelled CK on the	The Personal Representatives of the Estate of Seamus Murphy,
deposit map reference 0002-DM-0004 associated with plot reference	c/o Emma Murphy,
1011(1).1c as described in Part I of the Schedule.	1 Hampton Green,
	Ballbriggan,
	Co. Dublin,
	K32RK59
All private rights within the area shaded orange and labelled 'CL' on the	Airside Pitstop Ltd,
deposit map reference 0002-DM-0004 associated with plot reference	Merchamp House,
1013(1).1c as described in Part I of the Schedule.	Vernon Avenue,
	Clontarf,
	Dublin 3
	Electricity Supply Board,
	ESB Head Office,
	27 Fitzwilliam Street Lower,
	Dublin 2,
	D02KT92
	Harreds Bathroom & Tiles Ltd,
	Unit 8&9,
	N1 Business Park,
	Dublin Road,
	Swords,
	Co. Dublin
	All private rights within the area shaded orange and labelled 'CL' on the deposit map reference 0002-DM-0004 associated with plot reference

Reference	Description	Owners or Reputed Owners of the Right to be Acquired
CL	All private rights within the area shaded orange and labelled 'CL' on the	HB Dennis,
(cont'd)	deposit map reference 0002-DM-0004 associated with plot reference	Unit 1,
	1013(1).1c as described in Part I of the Schedule.	N1 Business Park,
		Swords,
		Co. Dublin
		Marine Parts Direct Ltd,
		Unit 7,
		N1 Business Park,
		Swords,
		Co. Dublin
		Mc Mahon and Nagle Windows and Doors,
		Unit 6,
		N1 Business Park,
		Dublin Road,
		Swords,
		Co. Dublin
		Pat O'Farrell Schoolwear Ltd,
		Unit 2,
		North Road Business Park,
		Swords,
		Co. Dublin

Reference	Description	Owners or Reputed Owners of the Right to be Acquired
CL	All private rights within the area shaded orange and labelled 'CL' on the	Signs ASAP Ltd,
(cont'd)	deposit map reference 0002-DM-0004 associated with plot reference	Unit 4,
	1013(1).1c as described in Part I of the Schedule.	N1 Business Park,
		Nevinstown West,
		Swords,
		Co. Dublin
		SPL Paints Ireland Ltd.,
		Unit 3,
		Nevinstown N1 Business Park,
		Swords,
		Co. Dublin
		Streamline Kitchens & Bedrooms,
		Unit 5,
		N1 Business Park,
		Swords,
		Co. Dublin
CM	All private rights within the area shaded orange and labelled 'CM' on the	Health Service Executive,
	deposit map reference 0002-DM-0006 associated with plot reference	Dr. Steevens' Hospital,
	1020(1).1i as described in Part I of the Schedule.	Dublin 8

Reference	Description	Owners or Reputed Owners of the Right to be Acquired
CM	All to the test of the second	N. : 101 . C
CM	All private rights within the area shaded orange and labelled 'CM' on the	National Show Centre,
(cont'd)	deposit map reference 0002-DM-0006 associated with plot reference	Kettles Lane,
	1020(1).1i as described in Part I of the Schedule.	Cloghran,
		Swords,
		Co. Dublin,
		K67VF43
		The Irish Kennel Club CLG,
		c/o Karen Murphy,
		Fottrell House,
		Greenmount Office Park,
		Harolds Cross Road,
		Dublin 6W,
		D6W PF76
CN	All private rights within the area shaded orange and labelled 'CN' on the	Irish Water,
	deposit map reference 0002-DM-0007 associated with plot reference	Colvill House,
	1023(1).1i as described in Part I of the Schedule.	24-26 Talbot Street,
		Dublin 1,
		D01 NP86
СО	All private rights within the area shaded orange and labelled 'CO' on the	DAA Public Limited Company,
	deposit map reference 0002-DM-0007 associated with plot reference	Three The Green,
	1024(1).1i as described in Part I of the Schedule.	Dublin Airport Central,
		Dublin Airport,
		Swords,
		Co. Dublin,
		K67 X4X5
		KU/ ATAJ

Reference	Description	Owners or Reputed Owners of the Right to be Acquired
СР	All private rights within the area shaded orange and labelled 'CP' on the	DAA Public Limited Company,
	deposit map reference 0002-DM-0007 associated with plot reference	Three The Green,
	1053(1).1a as described in Part I of the Schedule.	Dublin Airport Central,
		Dublin Airport,
		Swords,
		Co. Dublin,
		K67 X4X5
		Mr. Kenneth O'Carroll,
		174 Glasnevin Avenue,
		Dublin 11,
		D11H2W2
		Onwec Ltd.,
		29 Earlsfort Terrace,
		Dublin 2,
		D02AY28
		The Coach Ltd.,
		c/o Hugh Curran,
		College House,
		Rock Road,
		Blackrock,
		Co. Dublin,
		A94F9X9

Reference	Description	Owners or Reputed Owners of the Right to be Acquired
СР	All private rights within the area shaded orange and labelled 'CP' on the	Ulster Bank Ireland DAC,
(cont'd)	deposit map reference 0002-DM-0007 associated with plot reference	Ulster Bank Head Office,
	1053(1).1a as described in Part I of the Schedule.	Block B,
		Central Park,
		Leopardstown,
		Dublin 18,
		D18 N153
CQ	All private rights within the area shaded orange and labelled 'CQ' on the	Ervia,
	deposit map reference 0002-DM-0012 associated with plot reference	Webworks,
	1042(1).1c as described in Part I of the Schedule.	Eglinton Street,
		Cork,
		T12YHR3
CR	All private rights within the area shaded orange and labelled 'CR' on the	Ervia,
	deposit map reference 0002-DM-0012 associated with plot reference	Colvill House,
	1052(3).1c as described in Part I of the Schedule.	24-26 Talbot Street,
		Dublin 1,
		D01NP86
CS	All private rights within the area shaded orange and labelled 'CS' on the	Ervia,
	deposit map reference 0002-DM-0012 associated with plot reference	Colvill House,
	1052(6).1i as described in Part I of the Schedule.	24-26 Talbot Street,
		Dublin 1,
		D01NP86

Reference	Description	Owners or Reputed Owners of the Right to be Acquired
CT	All private rights within the area shaded orange and labelled 'CT' on the deposit map reference 0002-DM-0012 associated with plot reference 1049(1).1c as described in Part I of the Schedule.	Electricity Supply Board, ESB Head Office, 27 Fitzwilliam Street Lower, Dublin 2, D02KT92
CU	All private rights within the area shaded orange and labelled 'CU' on the deposit map reference 0002-DM-0013 associated with plot reference 1095(2).1c as described in Part I of the Schedule.	Electricity Supply Board, ESB Head Office, 27 Fitzwilliam Street Lower, Dublin 2, D02KT92  Glen Dimplex Europe Holdings Ltd., Airport Road, Cloghran, Co. Dublin, K67VE08  Glen Dimplex Ireland Unlimited Company, Airport Road, Cloghran, Co. Dublin, K67DT89

Reference	Description	Owners or Reputed Owners of the Right to be Acquired
CU	All private rights within the area shaded orange and labelled 'CU' on the	JCDecaux Ireland Ltd.,
(cont'd)	deposit map reference 0002-DM-0013 associated with plot reference	6 Sandyford Park,
	1095(2).1c as described in Part I of the Schedule.	Burton Hall Road,
		Leopardstown,
		Dublin 18,
		D18R2K3
CV	All private rights within the area shaded orange and labelled 'CV' on the	Electricity Supply Board,
	deposit map reference 0002-DM-0013 associated with plot reference	ESB Head Office,
	1095(1).1a as described in Part I of the Schedule.	27 Fitzwilliam Street Lower,
		Dublin 2,
		D02KT92
		Glen Dimplex Europe Holdings Ltd.,
		Airport Road,
		Cloghran,
		Co. Dublin,
		K67VE08
		Glen Dimplex Ireland Unlimited Company,
		Airport Road,
		Cloghran,
		Co. Dublin,
		K67DT89

Reference	Description	Owners or Reputed Owners of the Right to be Acquired
CV (cont'd)	All private rights within the area shaded orange and labelled 'CV' on the deposit map reference 0002-DM-0013 associated with plot reference 1095(1).1a as described in Part I of the Schedule.	JCDecaux Ireland Ltd., 6 Sandyford Park, Burton Hall Road, Leopardstown, Dublin 18, D18R2K3
CW	All private rights within the area shaded orange and labelled 'CW' on the deposit map reference 0002-DM-0014 associated with plot reference 1056(1).1c as described in Part I of the Schedule.	Fingal County Council, County Hall, Main Street, Swords, Co. Dublin, K67 X8Y2
CX	All private rights within the area shaded orange and labelled 'CX' on the deposit map reference 0002-DM-0014 associated with plot reference 1056(2).1c as described in Part I of the Schedule.	Fingal County Council, County Hall, Main Street, Swords, Co. Dublin, K67 X8Y2
CY	All private rights within the area shaded orange and labelled 'CY' on the deposit map reference 0002-DM-0014 associated with plot reference 1060(1).1c as described in Part I of the Schedule.	Grennan Property Ltd., 252A Seapark, Malahide, Co. Dublin, K36EE78

Reference	Description	Owners or Reputed Owners of the Right to be Acquired
CY	All private rights within the area shaded orange and labelled 'CY' on the	Irish Car Rentals Limited,
(cont'd)	deposit map reference 0002-DM-0014 associated with plot reference	32 Northwood Court,
, ,	1060(1).1c as described in Part I of the Schedule.	Northwood Business Park,
		Santry,
		Dublin 9
		Mr. Gary Curtin,
		c/o Grennan Property Ltd.,
		252A Seapark,
		Malahide,
		Co. Dublin,
		K36EE78
		Mr. Owen Ryan,
		2 Kyleglass,
		North Circular Road,
		Limerick
		Mr. Pat O'Brien,
		Vera O'Brien,
		10 Oakdale Court,
		Ennis Road,
		Limerick

Reference	Description	Owners or Reputed Owners of the Right to be Acquired
CZ	All private rights within the area shaded orange and labelled 'CZ' on the	CE Industrial Estates Limited (Dissolved Company),
	deposit map reference 0002-DM-0014 associated with plot reference	c/o Minister for Public Expenditure and Reform,
	1061(1).1c as described in Part I of the Schedule.	c/o Nelius Lynch/Philip Byrne,
		Office of Public Works,
		Jonathan Swift Street,
		Trim,
		Co. Meath C15 NX36
		Fingal County Council,
		County Hall,
		Main Street,
		Swords,
		Co. Dublin,
		K67 X8Y2
		Mr. Dermot Murphy,
		4 Fox Court,
		Balbriggan,
		Skerries,
		Co. Dublin
		Mr. Hugo Ignatius Byrne,
		Swords Road,
		Santry,
		Dublin 9

Reference	Description	Owners or Reputed Owners of the Right to be Acquired
CZ	All private rights within the area shaded orange and labelled 'CZ' on the	Mr. Michael P O'Flaherty,
(cont'd)	deposit map reference 0002-DM-0014 associated with plot reference	Swords Road,
(cont a)	1061(1).1c as described in Part I of the Schedule.	
	1001(1).1c as described in Fait 1 of the Schedule.	Santry, Dublin 9
		Dublin 9
		Mr. Patrick Murphy,
		The Bungalow,
		Baskin,
		Cloghran,
		Co. Dublin
		Ms. Margaret Murphy,
		The Bungalow,
		Baskin,
		Cloghran,
		Co. Dublin
		Co. Duomi
C01	All private rights within the area shaded orange and labelled 'C01' on the	Advanced Roofing & Cladding Limited,
	deposit map reference 0002-DM-0014 associated with plot reference	The Old Airport Road,
	1062(1).1c as described in Part I of the Schedule.	Cloghran,
		Swords,
		Co. Dublin

Reference	Description	Owners or Reputed Owners of the Right to be Acquired
C02	All private rights within the area shaded orange and labelled 'C02' on the	Public Service Telecom Sports Club Ltd.,
	deposit map reference 0002-DM-0015 associated with plot reference	Furry Park,
	1070(1).1a as described in Part I of the Schedule.	Old Airport Road,
		Cloghran,
		Co. Dublin
		Texaco Ireland Limited (Dissolved Company),
		c/o The Minister for Public Expenditure and Reform,
		c/o Nelius Lynch/Philip Byrne,
		Office of Public Works,
		Jonathan Swift Street,
		Trim,
		Co. Meath C15 NX36
		Valleymount Properties Limited,
		2 Bath Place,
		Blackrock,
		Co. Dublin,
		A94NW88
C03	All private rights within the area shaded orange and labelled 'C03' on the	Public Service Telecom Sports Club Ltd.,
	deposit map reference 0002-DM-0015 associated with plot reference	Furry Park,
	1071(1).1c as described in Part I of the Schedule.	Old Airport Road,
		Cloghran,
		Co. Dublin

Reference	Description	Owners or Reputed Owners of the Right to be Acquired
C03	All private rights within the area shaded orange and labelled 'C03' on the	Texaco Ireland Limited (Dissolved Company),
(cont'd)	deposit map reference 0002-DM-0015 associated with plot reference	c/o The Minister for Public Expenditure and Reform,
	1071(1).1c as described in Part I of the Schedule.	c/o Nelius Lynch/Philip Byrne,
		Office of Public Works,
		Jonathan Swift Street,
		Trim,
		Co. Meath C15 NX36
		Valleymount Properties Limited,
		2 Bath Place,
		Blackrock,
		Co. Dublin,
		A94NW88
C04	All private rights within the area shaded orange and labelled 'C04' on the	Airspace Investments Ltd.,
	deposit map reference 0002-DM-0016 associated with plot reference	5th Floor,
	1074(1).1c as described in Part I of the Schedule.	Beaux Lane House,
		Mercer Street Lower,
		Dublin 2
		Mr. Michael Kelly,
		23 Glenshauroon,
		Eglington Road,
		Donnybrook,
		Dublin 4

Reference	Description	Owners or Reputed Owners of the Right to be Acquired
C05	All private rights within the area shaded orange and labelled 'C05' on the	Electricity Supply Board,
	deposit map reference 0002-DM-0016 associated with plot reference	ESB Head Office,
	1075(1).1c as described in Part I of the Schedule.	27 Fitzwilliam Street Lower,
		Dublin 2,
		D02KT92
		The Rehab Group,
		Unit 10D,
		Beckett Way,
		Parkwest Business Park,
		Dublin 12,
		D12 K276
C06	All private rights within the area shaded orange and labelled 'C06' on the	Electricity Supply Board,
	deposit map reference 0002-DM-0016 associated with plot reference	ESB Head Office,
	1075(2).1c as described in Part I of the Schedule.	27 Fitzwilliam Street Lower,
		Dublin 2,
		D02KT92
		The Rehab Group,
		Unit 10D,
		Beckett Way,
		Parkwest Business Park,
		Dublin 12,
		D12 K276

Reference	Description	Owners or Reputed Owners of the Right to be Acquired
C07	All private rights within the area shaded orange and labelled 'C07' on the	Cleopatra Limited (Dissolved Company),
	deposit map reference 0002-DM-0016 associated with plot reference	c/o Minister for Public Expenditure and Reform/Nelius Lynch/Philip
	1080(2).1c as described in Part I of the Schedule.	Byrne,
		Office of Public Works,
		Jonathan Swift Street,
		Trim Co. Meath C15NX36
		Marcellus Investment Limited (Dissolved Company),
		c/o Minister for Public Expenditure and Reform/Nelius Lynch/Philip
		Byrne,
		Office of Public Works,
		Jonathan Swift Street,
		Trim Co. Meath C15NX36
		Morella Limited (Dissolved Company),
		c/o Minister for Public Expenditure and Reform/Nelius Lynch/Philip
		Byrne,
		Office of Public Works,
		Jonathan Swift Street,
		Trim Co. Meath C15NX36
		Mr. Michael Cosgrave,
		c/o Cosgrave Property Group,
		15 Hogan Place,
		Dublin 2,
		D02DK23

Reference	Description	Owners or Reputed Owners of the Right to be Acquired
C07	All a 2 at 2 day 2 day and 1 day 2 day 4 day 2 day 2 day 4 day 2 day 2 day 4 day 2 d	M. P. C.
C07	All private rights within the area shaded orange and labelled 'C07' on the	Mr. Peter Cosgrave,
(cont'd)	deposit map reference 0002-DM-0016 associated with plot reference	c/o Cosgrave Property Group,
	1080(2).1c as described in Part I of the Schedule.	15 Hogan Place,
		Dublin 2,
		D02DK23
		Mr. William B. Kilmurray,
		33 Leeson Street Upper,
		Dublin 4,
		D04X2F6
		The Estate of Joseph Cosgrave,
		c/o Cosgrave Property Group,
		15 Hogan Place,
		Dublin 2,
		D02DK23
		TIFCO Limited,
		31 Northwood Court,
		Northwood Park,
		· ·
		Santry,
		Dublin 9,
		D09X489

Reference	Description	Owners or Reputed Owners of the Right to be Acquired
C08	All private rights within the area shaded orange and labelled 'C08' on the	Cleopatra Limited (Dissolved Company),
	deposit map reference 0002-DM-0016 associated with plot reference	c/o Minister for Public Expenditure and Reform/Nelius Lynch/Philip
	1080(1).1a as described in Part I of the Schedule.	Byrne,
		Office of Public Works,
		Jonathan Swift Street,
		Trim Co. Meath C15NX36
		Marcellus Investment Limited (Dissolved Company),
		c/o Minister for Public Expenditure and Reform/Nelius Lynch/Philip
		Byrne,
		Office of Public Works,
		Jonathan Swift Street,
		Trim Co. Meath C15NX36
		Morella Limited (Dissolved Company),
		c/o Minister for Public Expenditure and Reform/Nelius Lynch/Philip
		Byrne,
		Office of Public Works,
		Jonathan Swift Street,
		Trim Co. Meath C15NX36
		Mr. Michael Cosgrave,
		c/o Cosgrave Property Group,
		15 Hogan Place,
		Dublin 2,
		D02DK23

Reference	Description	Owners or Reputed Owners of the Right to be Acquired
C08	All private rights within the area shaded orange and labelled 'C08' on the	Mr. Peter Cosgrave,
(cont'd)	deposit map reference 0002-DM-0016 associated with plot reference	c/o Cosgrave Property Group,
	1080(1).1a as described in Part I of the Schedule.	15 Hogan Place,
		Dublin 2,
		D02DK23
		Mr. William B. Kilmurray,
		33 Leeson Street Upper,
		Dublin 4,
		D04X2F6
		The Estate of Joseph Cosgrave,
		c/o Cosgrave Property Group,
		15 Hogan Place,
		Dublin 2,
		D02DK23
		TIFCO Limited,
		31 Northwood Court,
		Northwood Park,
		Santry,
		Dublin 9,
		D09X489

Reference	Description	Owners or Reputed Owners of the Right to be Acquired
C09	All private rights within the area shaded orange and labelled 'C09' on the deposit map reference 0002-DM-0016 associated with plot reference 1081(1).1f as described in Part I of the Schedule.	Gas Networks Ireland, Gas Works Road, Cork, Co. Cork, T12RX96
C10	All private rights within the area shaded orange and labelled 'C10' on the deposit map reference 0002-DM-0019 associated with plot reference 1163(1).1c as described in Part I of the Schedule.	Eircom Limited, Eir Network Management Centre, 2022 Bianconi Avenue, Citywest Business Campus, Dublin 24, D24HX03  Electricity Supply Board, ESB Head Office, 27 Fitzwilliam Street Lower, Dublin 2, D02KT92
C11	All private rights within the area shaded orange and labelled 'C11' on the deposit map reference 0002-DM-0019 associated with plot reference 1165(1).1i as described in Part I of the Schedule.	Eircom Limited, Eir Network Management Centre, 2022 Bianconi Avenue, Citywest Business Campus, Dublin 24, D24HX03

Reference	Description	Owners or Reputed Owners of the Right to be Acquired
C11	All private rights within the area shaded orange and labelled 'C11' on the	Electricity Supply Board,
(cont'd)	deposit map reference 0002-DM-0019 associated with plot reference	ESB Head Office,
` ,	1165(1).1i as described in Part I of the Schedule.	27 Fitzwilliam Street Lower,
		Dublin 2,
		D02KT92
C12	All private rights within the area shaded orange and labelled 'C12' on the	Motorola Ireland Ltd.,
	deposit map reference 0002-DM-0020 associated with plot reference	Santry Hall Industrial Estate,
	1104(1).1c as described in Part I of the Schedule.	Swords Road,
		Swords,
		Dublin 9
		Rohan Caravans Ltd.,
		Santry Hall Industrial Estate,
		Swords Road,
		Santry,
		Dublin 9
		Sheronne Ltd.,
		Molloy & Sherry,
		Bond Road,
		Alexandra Quay,
		Dublin 3

Reference	Description	Owners or Reputed Owners of the Right to be Acquired
C13	All private rights within the area shaded orange and labelled 'C13' on the	Motorola Ireland Ltd.,
CIS		
	deposit map reference 0002-DM-0020 associated with plot reference	Santry Hall Industrial Estate,
	1104(3).1a as described in Part I of the Schedule.	Swords Road,
		Swords,
		Dublin 9
		Rohan Caravans Ltd.,
		Santry Hall Industrial Estate,
		Swords Road,
		Santry,
		Dublin 9
		Sheronne Ltd.,
		Molloy & Sherry,
		Bond Road,
		Alexandra Quay,
		Dublin 3
C14	All private rights within the area shaded orange and labelled 'C14' on the	Electricity Supply Board,
	deposit map reference 0002-DM-0020 associated with plot reference	ESB Head Office,
	1102(3).1i as described in Part I of the Schedule.	27 Fitzwilliam Street Lower,
		Dublin 2,
		D02KT92

Reference	Description	Owners or Reputed Owners of the Right to be Acquired
C15	All private rights within the area shaded orange and labelled 'C15' on the	Gas Networks Ireland,
	deposit map reference 0002-DM-0021 associated with plot reference	Gas Works Road,
	1151(1).1i as described in Part I of the Schedule.	Cork,
		Co. Cork,
		T12RX96
C16	All private rights within the area shaded orange and labelled 'C16' on the	Ankan Dutta,
	deposit map reference 0002-DM-0021 associated with plot reference	293 Swords Road,
	1108(1).1a as described in Part I of the Schedule.	Santry,
		Dublin 9,
		D09KW18
		Fund Star Properties Ltd.,
		1 Terenure Place,
		Terenure,
		Dublin 6W
		L.C. Transport,
		C/o Louis Cottell,
		56 Shanboley Road,
		Beaumont,
		Dublin 9,
		D09VR72

Reference	Description	Owners or Reputed Owners of the Right to be Acquired
C16	All private rights within the area shaded orange and labelled 'C16' on the	Mr. Brendan Hawkins,
(cont'd)	deposit map reference 0002-DM-0021 associated with plot reference	281 Swords Road,
	1108(1).1a as described in Part I of the Schedule.	Santry,
		Dublin 9,
		D09R5C6
		Mr. Edward Gallagher,
		283 Swords Road,
		Dublin 9,
		D09YN81
		Mr. Eoin Byrne and Ms. Nicola Moore,
		c/o Farrell McElwee Solicitors,
		1 Maryborough Street,
		Graiguecullen,
		Carlow,
		R93 P4A9
		Mr. Eoin Byrne,
		295 Swords Road,
		Dublin 9,
		D09TW14

All private rights within the area shaded orange and labelled 'C16' on the deposit map reference 0002-DM-0021 associated with plot reference 1108(1).1a as described in Part I of the Schedule.	Mr. Joseph O'Doherty, Hillcrest',
	Hillarast!
1109(1) 1e as described in Part I of the Schodule	Timerest,
1108(1).1a as described in Fart 1 of the Schedule.	285 Swords Road,
	Santry,
	Dublin 9,
	D09E0A2
	Mr. Louis Cottell,
	277 Swords Road,
	Dublin 9,
	D09FN32
	Mr. Robert J. Walsh,
	291 Swords Road,
	Santry,
	Dublin 9,
	D09K589
	Mr. Vincent O'Doherty,
	Hillcrest',
	285 Swords Road,
	Santry,
	Dublin 9,
	D09E0A2

Reference	Description	Owners or Reputed Owners of the Right to be Acquired
C16	All private rights within the area shaded orange and labelled 'C16' on the	Ms. Adrienne Ralph,
(cont'd)	deposit map reference 0002-DM-0021 associated with plot reference	Saint Frances,
	1108(1).1a as described in Part I of the Schedule.	289 Swords Road,
		Dublin 9,
		D09YP59
		Ms. Brigid White,
		Glenvale,
		287 Swords Road,
		Dublin 9,
		D09 T207
		Ms. Carmel Gallagher,
		283 Swords Road,
		Dublin 9,
		D09 YN81
		Ms. Daniela Cintra Fonseca,
		279 Swords Road,
		Dublin 9,
		D09 W102

Reference	Description	Owners or Reputed Owners of the Right to be Acquired
C16	All private rights within the area shaded orange and labelled 'C16' on the	Ms. Jennifer Cottell,
(cont'd)	deposit map reference 0002-DM-0021 associated with plot reference	277 Swords Road,
	1108(1).1a as described in Part I of the Schedule.	Dublin 9,
		D09FN32
		Ms. Lynda Lawlor,
		301 Swords Road,
		Dublin 9,
		D09EP84
		Ms. Nicola Moore,
		295 Swords Road,
		Dublin 9,
		D09TW14
		Ms. Pamela Gallagher,
		283 Swords Road,
		Dublin 9,
		D09YN81
		DUSTNOT

Description	Owners or Reputed Owners of the Right to be Acquired
All private rights within the area shaded orange and labelled 'C16' on the	Ms. Roberta Tuck,
deposit map reference 0002-DM-0021 associated with plot reference	297 Swords Road,
1108(1).1a as described in Part I of the Schedule.	Dublin 9,
	D09 HD63
	Ms. Sharon Lynn,
	295 Swords Road,
	Dublin 9,
	D09 TW14
	Ms. Sheila White,
	Glenvale,
	287 Swords Road,
	Dublin 9,
	D09T207
	Samarpita Dutta,
	293 Swords Road,
	Santry,
	Dublin 9,
	D09KW18
	All private rights within the area shaded orange and labelled 'C16' on the deposit map reference 0002-DM-0021 associated with plot reference

Reference	Description	Owners or Reputed Owners of the Right to be Acquired
C16 (cont'd)	All private rights within the area shaded orange and labelled 'C16' on the deposit map reference 0002-DM-0021 associated with plot reference 1108(1).1a as described in Part I of the Schedule.	The Estate of Vera Brophy, c/o John Casey, South Winds, Dublin Road, Naas, Co. Kildare
C17	All private rights within the area shaded orange and labelled 'C17' on the deposit map reference 0002-DM-0021 associated with plot reference 1146(1).1a as described in Part I of the Schedule.	St. Canice's Public Utility Society Limited, c/o Minister for Public Expenditure and Reform, c/o Nelius Lynch/Philip Byrne, Office of Public Works, Jonathan Swift Street, Trim, Co. Meath, C15 NX36
C18	All private rights within the area shaded orange and labelled 'C18' on the deposit map reference 0002-DM-0023 associated with plot reference 1168(1).1h as described in Part I of the Schedule.	EW Property Ltd., Station Mews, Lindsay Grove, Dublin 9, D09 W8W8
C19	All private rights within the area shaded orange and labelled 'C19' on the deposit map reference 0002-DM-0023 associated with plot reference 1168(2).1h as described in Part I of the Schedule.	EW Property Ltd., Station Mews, Lindsay Grove, Dublin 9, D09 W8W8

Reference	Description	Owners or Reputed Owners of the Right to be Acquired
C20	All private rights within the area shaded orange and labelled 'C20' on the	Electricity Supply Board,
	deposit map reference 0002-DM-0026 associated with plot reference	ESB Head Office,
	1185(1).1i as described in Part I of the Schedule.	27 Fitzwilliam Street Lower,
		Dublin 2,
		D02KT92



Reference	Description	Owners or Reputed Owners of the Right to be Restricted or Otherwise Interfered With
	NONE SUCH	



Reference	Description	Owners or Reputed Owners of the Right to be Temporarily
		Restricted or Otherwise Interfered With
EA	All private rights within the area shaded blue and labelled 'EA' on the	Devonmill Ltd.,
	deposit map reference 0002-DM-0001 associated with plot reference	31 Northwood Court,
	1029(6).2i as described in Part II of the Schedule.	Northwood Park,
		Santry,
		Dublin 9
		Mr. Conor O'Scanaill,
		'Ceim Dearg',
		Miltonsfields,
		Swords,
		Co. Dublin
		Mr. David Daly,
		Estuary House,
		New Street,
		Malahide,
		Co. Dublin,
		K36 KH32
		Ms. Maire Ui Scanaill,
		'Ceim Dearg',
		Miltonsfields,
		Swords,
		Co. Dublin

Reference	Description	Owners or Reputed Owners of the Right to be Temporarily
		Restricted or Otherwise Interfered With
EB	All private rights within the area shaded blue and labelled 'EB' on the	Devonmill Ltd.,
	deposit map reference 0002-DM-0001 associated with plot reference	31 Northwood Court,
	1029(5).2c as described in Part II of the Schedule.	Northwood Park,
		Santry,
		Dublin 9
		Mr. Conor O'Scanaill,
		'Ceim Dearg',
		Miltonsfields,
		Swords,
		Co. Dublin
		Mr. David Daly,
		Estuary House,
		New Street,
		Malahide,
		Co. Dublin,
		K36 KH32
		Ms. Maire Ui Scanaill,
		'Ceim Dearg',
		Miltonsfields,
		Swords,
		Co. Dublin

Reference	Description	Owners or Reputed Owners of the Right to be Temporarily Restricted or Otherwise Interfered With
EC	All private rights within the area shaded blue and labelled 'EC' on the	Mr. Conor O'Scanaill,
	deposit map reference 0002-DM-0001 associated with plot reference	'Ceim Dearg',
	1030(2).2i as described in Part II of the Schedule.	Miltonsfields,
		Swords,
		Co. Dublin
		Mrs. Maureen O'Scanaill,
		Ceim Dearg',
		Miltonsfields,
		Swords,
		Co. Dublin
		Ms. Maire Ui Scanaill,
		'Ceim Dearg',
		Miltonsfields,
		Swords,
		Co. Dublin
ED	All private rights within the area shaded blue and labelled 'ED' on the	Clondev Properties Ltd.,
	deposit map reference 0002-DM-0003 associated with plot reference	c/o The Company Secretary,
	1005(2).2c as described in Part II of the Schedule.	18 The Seapoint Building,
		44/45 Clontarf Road,
		Clontarf,
		Dublin 3,
		D03XD77

Reference	Description	Owners or Reputed Owners of the Right to be Temporarily
		Restricted or Otherwise Interfered With
EE	All private rights within the area shaded blue and labelled 'EE' on the	Clondev Properties Ltd.,
	deposit map reference 0002-DM-0003 associated with plot reference	c/o The Company Secretary,
	1005(2).2c as described in Part II of the Schedule.	18 The Seapoint Building,
		44/45 Clontarf Road,
		Clontarf,
		Dublin 3,
		D03XD77
EF	All private rights within the area shaded blue and labelled 'EF' on the	Mr. Francis McGuiness,
	deposit map reference 0002-DM-0004 associated with plot reference	7 The Green,
	1011(2).2c as described in Part II of the Schedule.	Seatown Park,
		Swords,
		Co. Dublin,
		K67TR90
		Ms. Anne McGuiness,
		15 Tymon North Court,
		Dublin 24,
		D24 FF8H
		The Estate of Christopher McGuiness,
		Hillcrest,
		Cloghran,
		Swords,
		Dublin

Reference	Description	Owners or Reputed Owners of the Right to be Temporarily
		Restricted or Otherwise Interfered With
EF	All private rights within the area shaded blue and labelled 'EF' on the	The Personal Representatives of the Estate of Seamus Murphy,
(cont'd)	deposit map reference 0002-DM-0004 associated with plot reference	c/o Emma Murphy,
	1011(2).2c as described in Part II of the Schedule.	1 Hampton Green,
		Ballbriggan,
		Co. Dublin,
		K32RK59
EG	All private rights within the area shaded blue and labelled 'EG' on the	Mr. Francis McGuiness,
20	deposit map reference 0002-DM-0004 associated with plot reference	7 The Green,
	1011(2).2c as described in Part II of the Schedule.	Seatown Park,
	1011(2).20 as described in Fair II of the Schedule.	Swords,
		Co. Dublin,
		K67TR90
		Ms. Anne McGuiness,
		15 Tymon North Court,
		Dublin 24,
		D24 FF8H
		The Estate of Christopher McGuiness,
		Hillcrest,
		Cloghran,
		Swords,
		Dublin

Reference	Description	Owners or Reputed Owners of the Right to be Temporarily
		Restricted or Otherwise Interfered With
EG	All private rights within the area shaded blue and labelled 'EG' on the	The Personal Representatives of the Estate of Seamus Murphy,
(cont'd)	deposit map reference 0002-DM-0004 associated with plot reference	c/o Emma Murphy,
	1011(2).2c as described in Part II of the Schedule.	1 Hampton Green,
		Ballbriggan,
		Co. Dublin,
		K32RK59
EH	All private rights within the area shaded blue and labelled 'EH' on the	Mr. Francis McGuiness,
	deposit map reference 0002-DM-0004 associated with plot reference	7 The Green,
	1011(2).2c as described in Part II of the Schedule.	Seatown Park,
		Swords,
		Co. Dublin,
		K67TR90
		Ms. Anne McGuiness,
		15 Tymon North Court,
		Dublin 24,
		D24 FF8H
		The Estate of Christopher McGuiness,
		Hillcrest,
		Cloghran,
		Swords,
		Dublin

Reference	Description	Owners or Reputed Owners of the Right to be Temporarily
		Restricted or Otherwise Interfered With
EH	All private rights within the area shaded blue and labelled 'EH' on the	The Personal Representatives of the Estate of Seamus Murphy,
(cont'd)	deposit map reference 0002-DM-0004 associated with plot reference	c/o Emma Murphy,
	1011(2).2c as described in Part II of the Schedule.	1 Hampton Green,
		Ballbriggan,
		Co. Dublin,
		K32RK59
T7		W.F W.G.:
EI	All private rights within the area shaded blue and labelled 'EI' on the	Mr. Francis McGuiness,
	deposit map reference 0002-DM-0004 associated with plot reference	7 The Green,
	1011(2).2c as described in Part II of the Schedule.	Seatown Park,
		Swords,
		Co. Dublin,
		K67TR90
		Ms. Anne McGuiness,
		15 Tymon North Court,
		Dublin 24,
		D24 FF8H
		The Estate of Christopher McGuiness,
		Hillcrest,
		Cloghran,
		Swords,
		Dublin

Reference	Description	Owners or Reputed Owners of the Right to be Temporarily Restricted or Otherwise Interfered With
EI	All private rights within the area shaded blue and labelled 'EI' on the	The Personal Representatives of the Estate of Seamus Murphy,
(cont'd)	deposit map reference 0002-DM-0004 associated with plot reference	c/o Emma Murphy,
	1011(2).2c as described in Part II of the Schedule.	1 Hampton Green,
		Ballbriggan,
		Co. Dublin,
		K32RK59
EJ	All private rights within the area shaded blue and labelled 'EJ' on the	Airside Pitstop Ltd,
	deposit map reference 0002-DM-0004 associated with plot reference	Merchamp House,
	1013(2).2c as described in Part II of the Schedule.	Vernon Avenue,
		Clontarf,
		Dublin 3
		Electricity Supply Board,
		ESB Head Office,
		27 Fitzwilliam Street Lower,
		Dublin 2,
		D02KT92
		Harreds Bathroom & Tiles Ltd,
		Unit 8&9,
		N1 Business Park,
		Dublin Road,
		Swords,
		Co. Dublin

Reference	Description	Owners or Reputed Owners of the Right to be Temporarily
T.I.	A11 1 1 1 1 1 1 1 1 1 1 1 1 1 1 1 1 1 1	Restricted or Otherwise Interfered With
EJ	All private rights within the area shaded blue and labelled 'EJ' on the	HB Dennis,
(cont'd)	deposit map reference 0002-DM-0004 associated with plot reference	Unit 1,
	1013(2).2c as described in Part II of the Schedule.	N1 Business Park,
		Swords,
		Co. Dublin
		Marine Parts Direct Ltd,
		Unit 7,
		N1 Business Park,
		Swords,
		Co. Dublin
		Mc Mahon and Nagle Windows and Doors,
		Unit 6,
		N1 Business Park,
		Dublin Road,
		Swords,
		Co. Dublin
		Pat O'Farrell Schoolwear Ltd,
		Unit 2,
		North Road Business Park,
		Swords,
		Co. Dublin
		Co. Duomi

Reference	Description	Owners or Reputed Owners of the Right to be Temporarily
		Restricted or Otherwise Interfered With
EJ	All private rights within the area shaded blue and labelled 'EJ' on the	Signs ASAP Ltd,
(cont'd)	deposit map reference 0002-DM-0004 associated with plot reference	Unit 4,
	1013(2).2c as described in Part II of the Schedule.	N1 Business Park,
		Nevinstown West,
		Swords,
		Co. Dublin
		SPL Paints Ireland Ltd.,
		Unit 3,
		Nevinstown N1 Business Park,
		Swords,
		Co. Dublin
		Streamline Kitchens & Bedrooms,
		Unit 5,
		N1 Business Park,
		Swords,
		Co. Dublin
EK	All private rights within the area shaded blue and labelled 'EK' on the	Mr. Francis McGuiness,
	deposit map reference 0002-DM-0004 associated with plot reference	7 The Green,
	1011(2).2c as described in Part II of the Schedule.	Seatown Park,
		Swords,
		Co. Dublin,
		K67TR90

Reference	Description	Owners or Reputed Owners of the Right to be Temporarily Restricted or Otherwise Interfered With
EK	All private rights within the area shaded blue and labelled 'EK' on the	Ms. Anne McGuiness,
(cont'd)	deposit map reference 0002-DM-0004 associated with plot reference	15 Tymon North Court,
	1011(2).2c as described in Part II of the Schedule.	Dublin 24,
		D24 FF8H
		The Estate of Christopher McGuiness,
		Hillcrest,
		Cloghran,
		Swords,
		Dublin
		The Personal Representatives of the Estate of Seamus Murphy,
		c/o Emma Murphy,
		1 Hampton Green,
		Ballbriggan,
		Co. Dublin,
		K32RK59
EL	All private rights within the area shaded blue and labelled 'EL' on the	Health Service Executive,
	deposit map reference 0002-DM-0006 associated with plot reference	Dr. Steevens' Hospital,
	1020(2).2i as described in Part II of the Schedule.	Dublin 8

Reference	Description	Owners or Reputed Owners of the Right to be Temporarily
EL	All private sights within the case should have and labelled IRI bouths	Restricted or Otherwise Interfered With
	All private rights within the area shaded blue and labelled 'EL' on the	National Show Centre,
(cont'd)	deposit map reference 0002-DM-0006 associated with plot reference	Kettles Lane,
	1020(2).2i as described in Part II of the Schedule.	Cloghran,
		Swords,
		Co. Dublin,
		K67VF43
		The Irish Kennel Club CLG,
		c/o Karen Murphy,
		Fottrell House,
		Greenmount Office Park,
		Harolds Cross Road,
		Dublin 6W,
		D6W PF76
EM	All private rights within the area shaded blue and labelled 'EM' on the	Irish Water,
	deposit map reference 0002-DM-0007 associated with plot reference	Colvill House,
	1023(2).2i as described in Part II of the Schedule.	24-26 Talbot Street,
		Dublin 1,
		D01 NP86
EN	All private rights within the area shaded blue and labelled 'EN' on the	DAA Public Limited Company,
	deposit map reference 0002-DM-0007 associated with plot reference	Three The Green,
	1053(2).2a as described in Part II of the Schedule.	Dublin Airport Central,
		Dublin Airport,
		Swords,
		Co. Dublin,
		K67 X4X5

Reference	Description	Owners or Reputed Owners of the Right to be Temporarily Restricted or Otherwise Interfered With
EN	All private rights within the area shaded blue and labelled 'EN' on the	Mr. Kenneth O'Carroll,
(cont'd)	deposit map reference 0002-DM-0007 associated with plot reference	174 Glasnevin Avenue,
	1053(2).2a as described in Part II of the Schedule.	Dublin 11,
		D11H2W2
		Onwec Ltd.,
		29 Earlsfort Terrace,
		Dublin 2,
		D02AY28
		The Coach Ltd.,
		c/o Hugh Curran,
		College House,
		Rock Road,
		Blackrock,
		Co. Dublin,
		A94F9X9
		Ulster Bank Ireland DAC,
		Ulster Bank Head Office,
		Block B,
		Central Park,
		Leopardstown,
		Dublin 18,
		D18 N153

Reference	Description	Owners or Reputed Owners of the Right to be Temporarily
ЕО	All private rights within the area shaded blue and labelled 'EO' on the deposit map reference 0002-DM-0012 associated with plot reference 1042(2).2c as described in Part II of the Schedule.	Restricted or Otherwise Interfered With  Ervia, Webworks, Eglinton Street, Cork, T12YHR3
EP	All private rights within the area shaded blue and labelled 'EP' on the deposit map reference 0002-DM-0012 associated with plot reference 1052(8).2c as described in Part II of the Schedule.	Ervia, Colvill House, 24-26 Talbot Street, Dublin 1, D01NP86
EQ	All private rights within the area shaded blue and labelled 'EQ' on the deposit map reference 0002-DM-0012 associated with plot reference 1050(3).2d as described in Part II of the Schedule.	Electricity Supply Board, ESB Head Office, 27 Fitzwilliam Street Lower, Dublin 2, D02KT92  Mr. George McCullough, Dardistown House, Collinstown Cross, Swords, Co. Dublin, K67 XD74

Reference	Description	Owners or Reputed Owners of the Right to be Temporarily
		Restricted or Otherwise Interfered With
ER	All private rights within the area shaded blue and labelled 'ER' on the	Electricity Supply Board,
	deposit map reference 0002-DM-0013 associated with plot reference	ESB Head Office,
	1095(4).2c as described in Part II of the Schedule.	27 Fitzwilliam Street Lower,
		Dublin 2,
		D02KT92
		Glen Dimplex Europe Holdings Ltd.,
		Airport Road,
		Cloghran,
		Co. Dublin,
		K67VE08
		Glen Dimplex Ireland Unlimited Company,
		Airport Road,
		Cloghran,
		Co. Dublin,
		K67DT89
		JCDecaux Ireland Ltd.,
		6 Sandyford Park,
		Burton Hall Road,
		Leopardstown,
		Dublin 18,
		D18R2K3
		DIORDIG

Reference	Description	Owners or Reputed Owners of the Right to be Temporarily
		Restricted or Otherwise Interfered With
ES	All private rights within the area shaded blue and labelled 'ES' on the	Electricity Supply Board,
	deposit map reference 0002-DM-0013 associated with plot reference	ESB Head Office,
	1095(3).2a as described in Part II of the Schedule.	27 Fitzwilliam Street Lower,
		Dublin 2,
		D02KT92
		Glen Dimplex Europe Holdings Ltd.,
		Airport Road,
		Cloghran,
		Co. Dublin,
		K67VE08
		Glen Dimplex Ireland Unlimited Company,
		Airport Road,
		Cloghran,
		Co. Dublin,
		K67DT89
		JCDecaux Ireland Ltd.,
		6 Sandyford Park,
		Burton Hall Road,
		Leopardstown,
		Dublin 18,
		D18R2K3

Reference	Description	Owners or Reputed Owners of the Right to be Temporarily Restricted or Otherwise Interfered With
ET	All private rights within the area shaded blue and labelled 'ET' on the	Fingal County Council,
	deposit map reference 0002-DM-0014 associated with plot reference	County Hall,
	1056(3).2c as described in Part II of the Schedule.	Main Street,
		Swords,
		Co. Dublin,
		K67 X8Y2
EU	All private rights within the area shaded blue and labelled 'EU' on the	Grennan Property Ltd.,
	deposit map reference 0002-DM-0014 associated with plot reference	252A Seapark,
	1060(2).2c as described in Part II of the Schedule.	Malahide,
		Co. Dublin,
		K36EE78
		Irish Car Rentals Limited,
		32 Northwood Court,
		Northwood Business Park,
		Santry,
		Dublin 9
		Mr. Gary Curtin,
		c/o Grennan Property Ltd.,
		252A Seapark,
		Malahide,
		Co. Dublin,
		K36EE78

Reference	Description	Owners or Reputed Owners of the Right to be Temporarily Restricted or Otherwise Interfered With
EU	All private rights within the area shaded blue and labelled 'EU' on the	Mr. Owen Ryan,
(cont'd)	deposit map reference 0002-DM-0014 associated with plot reference	2 Kyleglass,
	1060(2).2c as described in Part II of the Schedule.	North Circular Road,
		Limerick
		Mr. Pat O'Brien,
		Vera O'Brien,
		10 Oakdale Court,
		Ennis Road,
		Limerick
EV	All private rights within the area shaded blue and labelled 'EV' on the	CE Industrial Estates Limited (Dissolved Company),
	deposit map reference 0002-DM-0014 associated with plot reference	c/o Minister for Public Expenditure and Reform,
	1061(2).2c as described in Part II of the Schedule.	c/o Nelius Lynch/Philip Byrne,
		Office of Public Works,
		Jonathan Swift Street,
		Trim,
		Co. Meath C15 NX36
		Fingal County Council,
		County Hall,
		Main Street,
		Swords,
		Co. Dublin,
		K67 X8Y2

Reference	Description	Owners or Reputed Owners of the Right to be Temporarily Restricted or Otherwise Interfered With
EV	All private rights within the area shaded blue and labelled 'EV' on the	Mr. Dermot Murphy,
(cont'd)	deposit map reference 0002-DM-0014 associated with plot reference	4 Fox Court,
	1061(2).2c as described in Part II of the Schedule.	Balbriggan,
		Skerries,
		Co. Dublin
		Mr. Hugo Ignatius Byrne,
		Swords Road,
		Santry,
		Dublin 9
		Mr. Michael P O'Flaherty,
		Swords Road,
		Santry,
		Dublin 9
		Mr. Patrick Murphy,
		The Bungalow,
		Baskin,
		Cloghran,
		Co. Dublin

Reference	Description	Owners or Reputed Owners of the Right to be Temporarily
		Restricted or Otherwise Interfered With
EV	All private rights within the area shaded blue and labelled 'EV' on the	Ms. Margaret Murphy,
(cont'd)	deposit map reference 0002-DM-0014 associated with plot reference	The Bungalow,
	1061(2).2c as described in Part II of the Schedule.	Baskin,
		Cloghran,
		Co. Dublin
EW	All private rights within the area shaded blue and labelled 'EW' on the	Advanced Roofing & Cladding Limited,
	deposit map reference 0002-DM-0014 associated with plot reference	The Old Airport Road,
	1062(2).2c as described in Part II of the Schedule.	Cloghran,
		Swords,
		Co. Dublin
EX	All private rights within the area shaded blue and labelled 'EX' on the	Eircom Limited,
	deposit map reference 0002-DM-0014 associated with plot reference	Eir Network Management Centre,
	1063(6).2i as described in Part II of the Schedule.	2022 Bianconi Avenue,
		Citywest Business Campus,
		Dublin 24,
		D24HX03
		Electricity Supply Board,
		ESB Head Office,
		27 Fitzwilliam Street Lower,
		Dublin 2,
		D02KT92

Reference	Description	Owners or Reputed Owners of the Right to be Temporarily Restricted or Otherwise Interfered With
EY	All private rights within the area shaded blue and labelled 'EY' on the	Eircom Limited,
	deposit map reference 0002-DM-0014 associated with plot reference	Eir Network Management Centre,
	1063(5).2c as described in Part II of the Schedule.	2022 Bianconi Avenue,
		Citywest Business Campus,
		Dublin 24,
		D24HX03
		Electricity Supply Board,
		ESB Head Office,
		27 Fitzwilliam Street Lower,
		Dublin 2,
		D02KT92
EZ	All private rights within the area shaded blue and labelled 'EZ' on the	Public Service Telecom Sports Club Ltd.,
	deposit map reference 0002-DM-0015 associated with plot reference	Furry Park,
	1070(3).2a as described in Part II of the Schedule.	Old Airport Road,
		Cloghran,
		Co. Dublin
		Texaco Ireland Limited (Dissolved Company),
		c/o The Minister for Public Expenditure and Reform,
		c/o Nelius Lynch/Philip Byrne,
		Office of Public Works,
		Jonathan Swift Street,
		Trim,
		Co. Meath C15 NX36

Reference	Description	Owners or Reputed Owners of the Right to be Temporarily
		Restricted or Otherwise Interfered With
EZ	All private rights within the area shaded blue and labelled 'EZ' on the	Valleymount Properties Limited,
(cont'd)	deposit map reference 0002-DM-0015 associated with plot reference	2 Bath Place,
	1070(3).2a as described in Part II of the Schedule.	Blackrock,
		Co. Dublin,
		A94NW88
E01	All private rights within the area shaded blue and labelled 'E01' on the	Public Service Telecom Sports Club Ltd.,
	deposit map reference 0002-DM-0015 associated with plot reference	Furry Park,
	1071(2).2c as described in Part II of the Schedule.	Old Airport Road,
		Cloghran,
		Co. Dublin
		Texaco Ireland Limited (Dissolved Company),
		c/o The Minister for Public Expenditure and Reform,
		c/o Nelius Lynch/Philip Byrne,
		Office of Public Works,
		Jonathan Swift Street,
		Trim,
		Co. Meath C15 NX36
		Valleymount Properties Limited,
		2 Bath Place,
		Blackrock,
		Co. Dublin,
		A94NW88

Reference	Description	Owners or Reputed Owners of the Right to be Temporarily Restricted or Otherwise Interfered With
E02	All private rights within the area shaded blue and labelled 'E02' on the	Airspace Investments Ltd.,
	deposit map reference 0002-DM-0016 associated with plot reference	5th Floor,
	1074(2).2c as described in Part II of the Schedule.	Beaux Lane House,
		Mercer Street Lower,
		Dublin 2
		Mr. Michael Kelly,
		23 Glenshauroon,
		Eglington Road,
		Donnybrook,
		Dublin 4
E03	All private rights within the area shaded blue and labelled 'E03' on the	Electricity Supply Board,
	deposit map reference 0002-DM-0016 associated with plot reference	ESB Head Office,
	1075(3).2c as described in Part II of the Schedule.	27 Fitzwilliam Street Lower,
		Dublin 2,
		D02KT92
		The Rehab Group,
		Unit 10D,
		Beckett Way,
		Parkwest Business Park,
		Dublin 12,
		D12 K276

Reference	Description	Owners or Reputed Owners of the Right to be Temporarily Restricted or Otherwise Interfered With
E04	All private rights within the area shaded blue and labelled 'E04' on the	Gas Networks Ireland,
	deposit map reference 0002-DM-0016 associated with plot reference	Gas Works Road,
	1081(2).2f as described in Part II of the Schedule.	Cork,
		Co. Cork,
		T12RX96
E05	All private rights within the area shaded blue and labelled 'E05' on the	Eircom Limited,
	deposit map reference 0002-DM-0019 associated with plot reference	Eir Network Management Centre,
	1165(2).2i as described in Part II of the Schedule.	2022 Bianconi Avenue,
		Citywest Business Campus,
		Dublin 24,
		D24HX03
		Electricity Supply Board,
		ESB Head Office,
		27 Fitzwilliam Street Lower,
		Dublin 2,
		D02KT92
E06	All private rights within the area shaded blue and labelled 'E06' on the	Motorola Ireland Ltd.,
	deposit map reference 0002-DM-0020 associated with plot reference	Santry Hall Industrial Estate,
	1104(2).2c as described in Part II of the Schedule.	Swords Road,
		Swords,
		Dublin 9

Reference	Description	Owners or Reputed Owners of the Right to be Temporarily
		Restricted or Otherwise Interfered With
E06	All private rights within the area shaded blue and labelled 'E06' on the	Rohan Caravans Ltd.,
(cont'd)	deposit map reference 0002-DM-0020 associated with plot reference	Santry Hall Industrial Estate,
	1104(2).2c as described in Part II of the Schedule.	Swords Road,
		Santry,
		Dublin 9
		Sheronne Ltd.,
		Molloy & Sherry,
		Bond Road,
		Alexandra Quay,
		Dublin 3
E07	All private rights within the area shaded blue and labelled 'E07' on the	Motorola Ireland Ltd.,
	deposit map reference 0002-DM-0020 associated with plot reference	Santry Hall Industrial Estate,
	1104(5).2a as described in Part II of the Schedule.	Swords Road,
		Swords,
		Dublin 9
		Rohan Caravans Ltd.,
		Santry Hall Industrial Estate,
		Swords Road,
		Santry,
		Dublin 9

Reference	Description	Owners or Reputed Owners of the Right to be Temporarily
F05		Restricted or Otherwise Interfered With
E07	All private rights within the area shaded blue and labelled 'E07' on the	Sheronne Ltd.,
(cont'd)	deposit map reference 0002-DM-0020 associated with plot reference	Molloy & Sherry,
	1104(5).2a as described in Part II of the Schedule.	Bond Road,
		Alexandra Quay,
		Dublin 3
E08	All private rights within the area shaded blue and labelled 'E08' on the	Ankan Dutta,
	deposit map reference 0002-DM-0021 associated with plot reference	293 Swords Road,
	1108(2).2a as described in Part II of the Schedule.	Santry,
		Dublin 9,
		D09KW18
		Fund Star Properties Ltd.,
		1 Terenure Place,
		Terenure,
		Dublin 6W
		L.C. Transport,
		C/o Louis Cottell,
		56 Shanboley Road,
		Beaumont,
		Dublin 9,
		D09VR72

Reference	Description	Owners or Reputed Owners of the Right to be Temporarily
		Restricted or Otherwise Interfered With
E08	All private rights within the area shaded blue and labelled 'E08' on the	Mr. Brendan Hawkins,
(cont'd)	deposit map reference 0002-DM-0021 associated with plot reference	281 Swords Road,
	1108(2).2a as described in Part II of the Schedule.	Santry,
		Dublin 9,
		D09R5C6
		Mr. Edward Gallagher,
		283 Swords Road,
		Dublin 9,
		D09YN81
		Mr. Eoin Byrne and Ms. Nicola Moore,
		c/o Farrell McElwee Solicitors,
		1 Maryborough Street,
		Graiguecullen,
		Carlow,
		R93 P4A9
		Mr. Eoin Byrne,
		295 Swords Road,
		Dublin 9,
		D09TW14
		2071 1111

Reference	Description	Owners or Reputed Owners of the Right to be Temporarily
		Restricted or Otherwise Interfered With
E08	All private rights within the area shaded blue and labelled 'E08' on the	Mr. Joseph O'Doherty,
(cont'd)	deposit map reference 0002-DM-0021 associated with plot reference	Hillcrest',
	1108(2).2a as described in Part II of the Schedule.	285 Swords Road,
		Santry,
		Dublin 9,
		D09E0A2
		Mr. Louis Cottell,
		277 Swords Road,
		Dublin 9,
		D09FN32
		Mr. Robert J. Walsh,
		291 Swords Road,
		Santry,
		Dublin 9,
		D09K589
		Mr. Vincent O'Doherty,
		Hillcrest',
		285 Swords Road,
		Santry,
		Dublin 9,
		D09E0A2


Reference	Description	Owners or Reputed Owners of the Right to be Temporarily Restricted or Otherwise Interfered With
E08	All private rights within the area shaded blue and labelled 'E08' on the	Ms. Adrienne Ralph,
(cont'd)	deposit map reference 0002-DM-0021 associated with plot reference	Saint Frances,
	1108(2).2a as described in Part II of the Schedule.	289 Swords Road,
		Dublin 9,
		D09YP59
		Ms. Brigid White,
		Glenvale,
		287 Swords Road,
		Dublin 9,
		D09 T207
		Ms. Carmel Gallagher,
		283 Swords Road,
		Dublin 9,
		D09 YN81
		Ms. Daniela Cintra Fonseca,
		279 Swords Road,
		Dublin 9,
		D09 W102

Reference	Description	Owners or Reputed Owners of the Right to be Temporarily
		Restricted or Otherwise Interfered With
E08	All private rights within the area shaded blue and labelled 'E08' on the	Ms. Jennifer Cottell,
(cont'd)	deposit map reference 0002-DM-0021 associated with plot reference	277 Swords Road,
	1108(2).2a as described in Part II of the Schedule.	Dublin 9,
		D09FN32
		Ms. Lynda Lawlor,
		301 Swords Road,
		Dublin 9,
		D09EP84
		Ms. Nicola Moore,
		295 Swords Road,
		Dublin 9,
		D09TW14
		Ms. Pamela Gallagher,
		283 Swords Road,
		Dublin 9,
		D09YN81

Reference	Description	Owners or Reputed Owners of the Right to be Temporarily Restricted or Otherwise Interfered With
E08	All private rights within the area shaded blue and labelled 'E08' on the	Ms. Roberta Tuck,
(cont'd)	deposit map reference 0002-DM-0021 associated with plot reference	297 Swords Road,
	1108(2).2a as described in Part II of the Schedule.	Dublin 9,
		D09 HD63
		Ms. Sharon Lynn,
		295 Swords Road,
		Dublin 9,
		D09 TW14
		Ms. Sheila White,
		Glenvale,
		287 Swords Road,
		Dublin 9,
		D09T207
		Samarpita Dutta,
		293 Swords Road,
		Santry,
		Dublin 9,
		D09KW18

Reference	Description	Owners or Reputed Owners of the Right to be Temporarily Restricted or Otherwise Interfered With
E08	All private rights within the area shaded blue and labelled 'E08' on the	The Estate of Vera Brophy,
(cont'd)	deposit map reference 0002-DM-0021 associated with plot reference	c/o John Casey,
	1108(2).2a as described in Part II of the Schedule.	South Winds,
		Dublin Road,
		Naas,
		Co. Kildare
E09	All private rights within the area shaded blue and labelled 'E09' on the	St. Canice's Public Utility Society Limited,
	deposit map reference 0002-DM-0021 associated with plot reference	c/o Minister for Public Expenditure and Reform,
	1146(2).2a as described in Part II of the Schedule.	c/o Nelius Lynch/Philip Byrne,
		Office of Public Works,
		Jonathan Swift Street,
		Trim,
		Co. Meath,
		C15 NX36
E10	All private rights within the area shaded blue and labelled 'E10' on the	EW Property Ltd.,
	deposit map reference 0002-DM-0023 associated with plot reference	Station Mews,
	1168(3).2h as described in Part II of the Schedule.	Lindsay Grove,
		Dublin 9,
		D09 W8W8
E11	All private rights within the area shaded blue and labelled 'E11' on the	Dr. Michael Eustace,
	deposit map reference 0002-DM-0024 associated with plot reference	Hillside Farm,
	1170(1).2i as described in Part II of the Schedule.	Hampstead,
		Hampstead Avenue,
		Dublin 9,
		D09R7W7

Reference	Description	Owners or Reputed Owners of the Right to be Temporarily Restricted or Otherwise Interfered With
E11	All private rights within the area shaded blue and labelled 'E11' on the	Mr. Stephen Eustace,
(cont'd)	deposit map reference 0002-DM-0024 associated with plot reference	Shournagh,
(cont u)	1170(1).2i as described in Part II of the Schedule.	Hampstead,
	1170(1).21 as described in 1 art 11 of the beheate.	Hampstead Avenue,
		Dublin 9,
		D09W5W5
		Ms. Catherine Eustace,
		Shournagh,
		Hampstead,
		Hampstead Avenue,
		Dublin 9,
		D09W5W5
		The Estate of Dr. John Eustace,
		Hopetoun,
		Hampstead,
		Hampstead Avenue,
		Dublin 9,
		D09XY03
E12	All private rights within the area shaded blue and labelled 'E12' on the	Electricity Supply Board,
	deposit map reference 0002-DM-0026 associated with plot reference	ESB Head Office,
	1196(2).2e as described in Part II of the Schedule.	27 Fitzwilliam Street Lower,
		Dublin 2,
		D02KT92



#### The official seal of the NTA was affixed hereto

This 16th day of May, 2023 in presence of:

fine adan

Member of the Authority



National Transport Authority Dún Scéine Harcourt Lane Dublin 2 D02 WT20



